
Excellence in your environment

Moolarben Coal Complex, Ulan NSW UG4 Longwalls 401-408 Extraction Plan

Aboriginal Cultural Heritage Technical Report Local Government Area: Mid-Western Regional Council



Prepared for the Proponent: Moolarben Coal Operations Pty Ltd Prepared by Niche Environment and Heritage | 24 November 2021





Document control

Project number	Client	Project manager	LGA
6525	Moolarben Coal Operations Pty Ltd	Clare Anderson	Mid-Western Regional
			Council

Version	Author	Review	Status	Comments	Date
D1	Chelsea Dell Freeman, Clare Anderson	Jamie Reeves	Draft	-	22 April 2021
Rev01	Chelsea Dell Freeman, Clare Anderson	MCO	Draft	-	12 August 2021
Rev02	Chelsea Dell Freeman, Clare Anderson	MCO	Final	-	14 September 2021
Rev04	Clare Anderson	-	Final	-	24 November 2021

© Niche Environment and Heritage Pty Ltd (ACN 137 111 721) 2019

Copyright protects this publication. All rights reserved. Except for purposes permitted by the Australian *Copyright Act* 1968, reproduction, adaptation, electronic storage, transmission and communication to the public by any means is prohibited without our prior written permission. Any third party material, including images, contained in this publication remains the property of the specified copyright owner unless otherwise indicated, and is used subject to their licensing conditions.

Important information about your Report

Your Report has been written for a specific purpose: The Report has been developed for a specific purpose as agreed by us with you and applies only for that purpose. Unless otherwise stated in the Report, this Report cannot be applied or used when the nature of the specific purpose changes from that agreed. Report for the sole benefit of Niche's client: This Report has been prepared by Niche for you, as Niche's client, in accordance with our agreed purpose, scope, schedule and budget. This Report should not be applied for any purpose other than that stated in the Report. Unless otherwise agreed in writing between us, the Report has been prepared for your benefit and no other party. Other parties should not and cannot rely upon the Report or the accuracy or completeness of any recommendation. Limitations of the Report: The work was conducted, and the Report has been prepared, in response to an agreed purpose and scope, within respective time and budget constraints, and possibly in reliance on certain data and information made available to Niche. The analyses, assessments, opinions, recommendations, and conclusions presented in this Report are based on that purpose and scope, requirements, data, or information, and they could change if such requirements or data are inaccurate or incomplete. No responsibility to others: Niche assumes no responsibility and will not be liable to any other person or organisation for, or in relation to, any matter dealt with, or conclusions expressed in the Report, or for any loss or damage suffered by any other person or organisation arising from matters dealt with, or conclusions expressed in the Report.

Niche Environment and Heritage Pty Ltd (ACN 137 111 721) Enquiries should be addressed to Niche Environment and Heritage PO Box 2443, Parramatta NSW 1750, Australia

Email: info@niche-eh.com



Executive summary

This technical report presents the results of an Aboriginal cultural heritage and archaeological assessment of Longwalls 401-408 (hereafter referred to as the Subject Area) for the Moolarben Coal Complex, in the Western Coalfields of New South Wales. This report has been prepared to support the extraction plan of

Longwalls 401-408 for the secondary extractions of the approved underground mining area at UG4.

The Subject Area lies within hilly terrain comprised of simple slopes, ridge crests, plateau and first and second order drainage lines with low to steep slope gradients. In the lower elevations along drainage lines, the slopes give way to undulating country that has been historically cleared for pasture.

The Subject Area has previously been included in Aboriginal cultural heritage assessment and archaeological investigation associated with environmental assessment of Project Approval 05_0117, modifications to existing approvals, and exploration environmental assessments. These investigations have adequately characterised the Aboriginal Heritage sites that may be expected to be present. However, areas of the Subject Area contained landforms of Aboriginal heritage sensitivity that had not been previously surveyed. Additional survey was undertaken in this area during March 2021 to further inform this extraction plan.

A total of 45 Aboriginal Heritage sites are recorded in or in close proximity to LW401-408 (Table 1).

Table 1: Count of recorded Aboriginal Heritage sites within the Subject Area by Site Type

Site Type	Grand Total
Open Artefact Sites and PAD	22
Artefacts (Isolated Finds and Artefact Scatters)	18
Artefacts and PAD	4
Grinding Grooves and Shelters with/without grinding grooves and/or art and/or artefacts and/or PAD	23
Shelter	1
Shelter with Artefacts	6
Shelter with Artefacts and PAD	6
Shelter with Grinding Grooves and Artefacts	1
Shelter with Grinding Grooves, Art, Artefacts and PAD	1
Shelter with PAD	8
Grand Total	45

Of the above 45 sites, eight (8) Aboriginal heritage sites comprising isolated finds or open artefact scatters with/without PAD have been salvaged under existing approvals and are no longer *in situ*. The remaining 37 sites consist of the following.

- One Aboriginal Heritage site S1MC280; Ulan Creek 2 (AHIMS ID#36-3-0042) has previously been assessed as having high Scientific Significance,
- Eight (8) Aboriginal Heritage sites have been assessed to have moderate scientific significance, and twenty-eight (28) have been assessed to have low scientific significance.



Open sites containing artefact scatters and isolated finds can be potentially affected by cracking of the surface soils associated with mine subsidence movements. MSEC (2021) has concluded that it is unlikely that the artefact scatters or isolated finds themselves would be impacted by mine subsidence, however it is possible that these sites could be potentially impacted if remediation works to the surface areas around the archaeological sites was required.

MSEC (2021) assessed potential subsidence impacts to Aboriginal rock shelters and concluded that there is potential for fracturing of sandstone and subsequent rock falls which have the potential to affect grinding grooves, art, artefacts and/or PADs associated with the rock shelters. The risk of subsidence impacts to Site 280 is low to moderate consistent with the approved impacts. Large scale failure of the rock shelter is not expected to occur and the likelihood of tensile cracks coinciding with the location of the grinding grooves and art is considered to be low.

On the basis of the likely subsidence impacts as a result of secondary extraction of Longwalls 401-408 (MSEC 2021), although consistent with approved impacts it is recommended that for site S1MC280 (a rock shelter with art, artefacts and grinding grooves with high significance) be subject to detailed recording of art and salvage via surface collection and test excavation consistent with the requirements outlined in the UG4 Extraction Plan Heritage Management Plan.

For sites S1MC474 (a rock shelter with artefacts, PAD and moderate significance), S1MC475 (a rock shelter with artefacts, grinding grooves, PAD and moderate significance), and S1MC494 (a rock shelter with artefacts, PAD and moderate significance) it is recommended that baseline recording is to be completed prior to extraction and salvage via surface collection and test excavation consistent with the requirements outlined in the UG4 Extraction Plan Heritage Management Plan.

It is recommended that for sites S1MC256 (rock shelter with stone artefacts), S1MC261 (a rock shelter with artefacts and low significance), S1MC271 (a rock shelter with artefacts and moderate significance), S1MC290 (a rock shelter with artefacts and low significance), and S1MC294 (a rock shelter with artefacts and low significance), S1MC358b (a rock shelter with PAD and low significance), S1MC472 (a rock shelter with artefacts, PAD and low significance), S1MC484 (a rock shelter with artefacts and low significance), S1MC488 (a rock shelter with artefacts and low significance), and S1MC491 (a rock shelter with PAD and low significance) baseline recording is to be completed prior to extraction and salvage via surface collection consistent with the requirements outlined in the UG4 Extraction Plan Heritage Management Plan.

Site specific recommendations for all Aboriginal heritage sites within UG4 LW401-408 are provided in Table 12 within Section 8 of this document.



Table of Contents

Exe	cutive	summary ii
1.	Intro	duction 1
	1.1	Introduction and background
2.	Inves	tigators and contributors5
3.	Land	scape context 6
4.	Previ	ous archaeological work9
	4.1	Previous archaeological assessments of the Subject Area
	4.2	Previous survey coverage of the Subject Area10
	4.3	Archaeological model and synthesis of Wiradjuri land use in the Subject Area10
5.	Abor	iginal Heritage sites within LW401-40814
	5.1	Register searches and MCO Aboriginal Sites Database14
	5.2	Analysis and discussion
6.	Scien	tific values and significance assessment21
	6.1	Assessment framework21
	6.2	Assessment of Scientific significance
7.	The p	proposed activity and impact assessment33
	7.1	Previous impact assessment
	7.2	Subsidence impact assessment33
8.	Mana	agement, mitigation measures and recommendations36
	8.1	Management framework36
	8.2	Site Specific Management Measures and summary of management requirements39
9.	Refer	rences43
Anr	ex 1. A	AHIMS Search Results45
Anr	ex 2. 9	Site Data46
Lis	t of Fi	gures
Figu	ıre 1: F	Regional Location of the Subject Area (Source: MCO)
Figu	ıre 2: L	ongwalls 401-408 layout and Subject Area (Source: MCO)
Figu	ıre 3: S	Soil landscapes of the Subject Area (Source: Niche)8



Figure 4: Previously surveyed areas of the Subject Area (Source: AHIMS and MCO)	13
Figure 5: Aboriginal Heritage sites in LW401-408	17
List of Plates	
Plate 1: S1MC280 (AHIMS ID#36-3-0042) site overview photograph, taken in March 2021	18
Plate 2: S1MC280, hand stencils within UG4.	18
Plate 3: Grinding groove detail at S1MC280; Ulan Creek 2 (AHIMS ID#36-3-0042)	19
Plate 4: Current condition of rear of shelter at S1MC280; Ulan Creek 2 (AHIMS ID#36-3-0042)	19
Plate 5: S1MC271 (AHIMS ID#36-3-1086) site overview photograph (Source: Hamm 2006a)	24
Plate 6: General photo of site S1MC 464 (AHIMS ID#36-3-3799), facing south.	25
Plate 7: Tuff and quartz stone artefacts at site S1MC 464 (AHIMS ID#36-3-3799).	25
Plate 8: General photo of site S1MC 465 (AHIMS ID#36-3-3800), facing east	26
Plate 9: Tuff and chert stone artefacts at S1MC 465 (AHIMS ID#36-3-3800).	26
Plate 10: General photo of site S1MC 466 (AHIMS ID#36-3-3804), facing north. Sandstone outcrop wi	
Plate 11: Incised drainage line intersection at site S1MC 466 (AHIMS ID#36-3-3804)	27
Plate 12: S1MC 466 (AHIMS ID#36-3-3804) – stone artefacts	27
Plate 13: S1MC 466 (AHIMS ID#36-3-3804)- chert flake with usewear	27
Plate 14: General photo of site S1MC 474 (AHIMS ID#36-3-3785), facing east. Stone artefacts eroding dripline and visible at exposure around tree. Twin, stone floored shelter located to the south-east (ri frame)	ght of
Plate 15: S1MC474(AHIMS ID#36-3-3785) – volcanic stone core and quartz flake	28
Plate 16: S1MC474(AHIMS ID#36-3-3785) - chert utilised tool dorsal surface	28
Plate 17: Location of Grinding Groove relative to Shelter, site S1MC 475(AHIMS ID#36-3-3786), facing north-east	-
Plate 18: Grinding Groove at creeks edge at S1MC 475(AHIMS ID#36-3-3786)	29
Plate 19: General photo of site S1MC 475(AHIMS ID#36-3-3786), facing north-west towards overhang containing artefact and PAD	_
Plate 20: Chalcedony complete flake at shelter(north) at S1MC475(AHIMS ID#36-3-3786)	29
Plate 21: S1MC478 (AHIMS ID#36-3-3796), facing south. The drainage line flows towards S1MC475	30
Plate 22: S1MC478 (AHIMS ID#36-3-3796) - sandstone chopper tool, tuff flake and quartz flakes	30



Plate 23: S1MC491 (AHIMS ID#36-3-3792), facing north-east
Plate 24: S1MC494, overhang containing stone artefacts, primary deposit and overhang is to the west (right of this frame)
Plate 25: S1MC494 Shelter with Artefacts and PAD, stone artefacts were identified to the east (left of this frame)
List of Tables
Table 1: Count of recorded Aboriginal Heritage sites within the Subject Area by Site Typeii
Table 2: Cultural heritage investigations and assessments previously conducted within the Subject Area 9
Table 3: Count of recorded Aboriginal Heritage sites within the Subject Area by Site Type14
Table 4: Aboriginal Heritage sites in LW401-408 (Previously identified and newly identified), excluding those that have managed under the HMP15
Table 5: Values from which cultural significance is derived
Table 6: Criteria for assessing scientific value22
Table 7: Criteria for grading significance
Table 8: Summary of scientific (archaeological) significance for Aboriginal Heritage sites31
Table 9: Comparison of Maximum Predicted Conventional Subsidence Parameters based on the Approved Layout and the Extraction Plan Layout (taken from Table 4.3 in MSEC 2021)34
Table 10. Summary of management requirements for Aboriginal Heritage sites UG4 LW401-40840



1. Introduction

1.1 Introduction and background

The Moolarben Coal Complex is located approximately 40 kilometres (km) north of Mudgee in the Western Coalfields of New South Wales (NSW) in the Mid-Western Regional Council Local Government Area (Figure 1).

Moolarben Coal Operations Pty Ltd (MCO) is the operator of the Moolarben Coal Complex on behalf of the Moolarben Joint Venture (Moolarben Coal Mines Pty Ltd [MCM], Yancoal Moolarben (YM) Pty Ltd and a consortium of Korean power companies). MCO, MCM and YM are wholly owned subsidiaries of Yancoal Australia Limited.

Mining operations at the Moolarben Coal Complex are currently approved until 31 December 2038 and would continue to be carried out in accordance with NSW Project Approval (05_117) (Moolarben Coal Project Stage 1) as modified and NSW Project Approval (08_0135) (Moolarben Coal Project Stage 2) as modified.

In 2007 Moolarben Coal Operations (MCO) received approval for UG4 as part of Project Approval 05_0117 for Stage 1. The approval was supported by an Aboriginal Cultural Heritage Assessment report (Hamm 2006a and Hamm 2006b) and *a Mine Subsidence Impact Assessment for the Proposed Longwall Panels LWs 1 to 14, No. 4 Underground Area* (Strata Engineering 2006) Technical Report. The assessments identified 45 Aboriginal Heritage sites across UG4 and a further 177 rock overhangs / potential rock habitation shelters have been identified along several of the cliff lines adjacent to the drainage gullies. An Aboriginal Heritage Management Plan for Stage 1 and Stage 2 has been approved and is currently implemented (MCO 2020).

Since the Stage 1 Approval in 2007 extensive additional environmental monitoring and studies have been undertaken in the Ulan Coalfields, including MCO's Underground 1 and neighbouring mining operations. The additional studies and monitoring data associated with the inter-mine data sharing have improved the understanding of the predicted underground mining impacts. This contemporary knowledge, supplemented with targeted site surveys, underpins this technical report and the refined impact predictions, performance indicators, management and monitoring measures for the UG4 LW401-408 extraction plan.

UG4 is located approximately 3 km east of the village of Ulan and is situated between the Goulburn River National Park and the existing Ulan Coal Mine. UG4 is bounded by the Goulburn River to the north, Goulburn River National Park to the east; the Gulgong to Sandy Hollow railway to the south, and the Ulan - Cassilis Road to the west (Figure 1). UG4 has been divided into two areas, (i) UG4 - South, which will be mined by the first eight longwall blocks (LWs 401-408) east to west and (ii) UG4 - North, which will be mined by LW 409-414 north to south. Access to the longwalls will be to the south of LW401. UG4 is scheduled to commence secondary workings (longwall extraction) in LW401 in 2022 from the Ulan Seam within Mining Lease (ML) 1605 and ML 1628 (Figure 2).

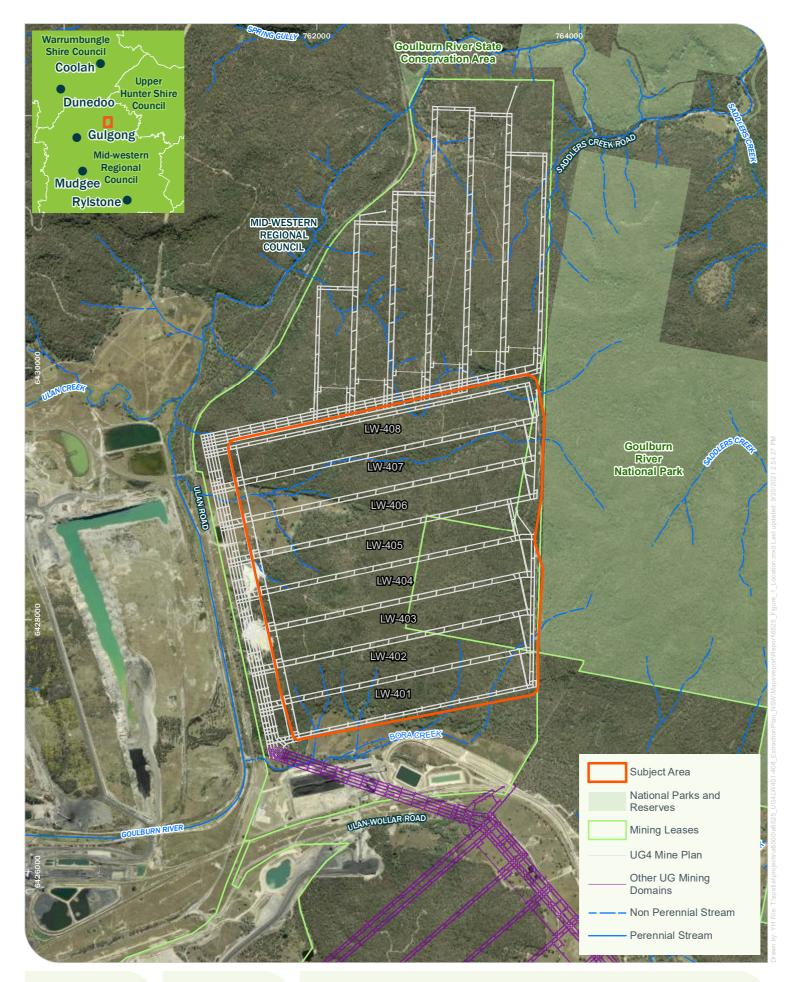
Niche Environment and Heritage Pty Ltd (Niche) has been commissioned by MCO to prepare an Aboriginal Cultural Heritage technical report to inform the Extraction Plan for UG4 Longwalls 401-408 at the Moolarben Coal Complex.

The objectives of this technical report were to assess the potential impacts to Aboriginal heritage values within the UG4 study area and to inform the UG4 Longwalls 401-408 Extraction Plan accordingly, by providing appropriate mitigation and management recommendations, where required, in accordance with the currently approved Moolarben Coal Complex Heritage Management Plan.



This technical report has been led by Jamie Reeves, Managing Director at Niche and prepared by Clare Anderson and Chelsea Dell Freeman, heritage consultants at Niche, in accordance with the Moolarben Coal Complex Heritage Management Plan and with consideration for the following approval conditions and guidelines:

- Project Approval 05_0117
- Moolarben Coal Complex Heritage Management Plan (MCO 2020)
- Code of Practice for Archaeological Investigation of Aboriginal Objects in New South Wales (NSW Department of Environment, Climate Change and Water [DECCW] 2010); and
- Guide to investigating, assessing and reporting on Aboriginal cultural heritage in NSW (NSW Office of Environment and Heritage [OEH] 2011).



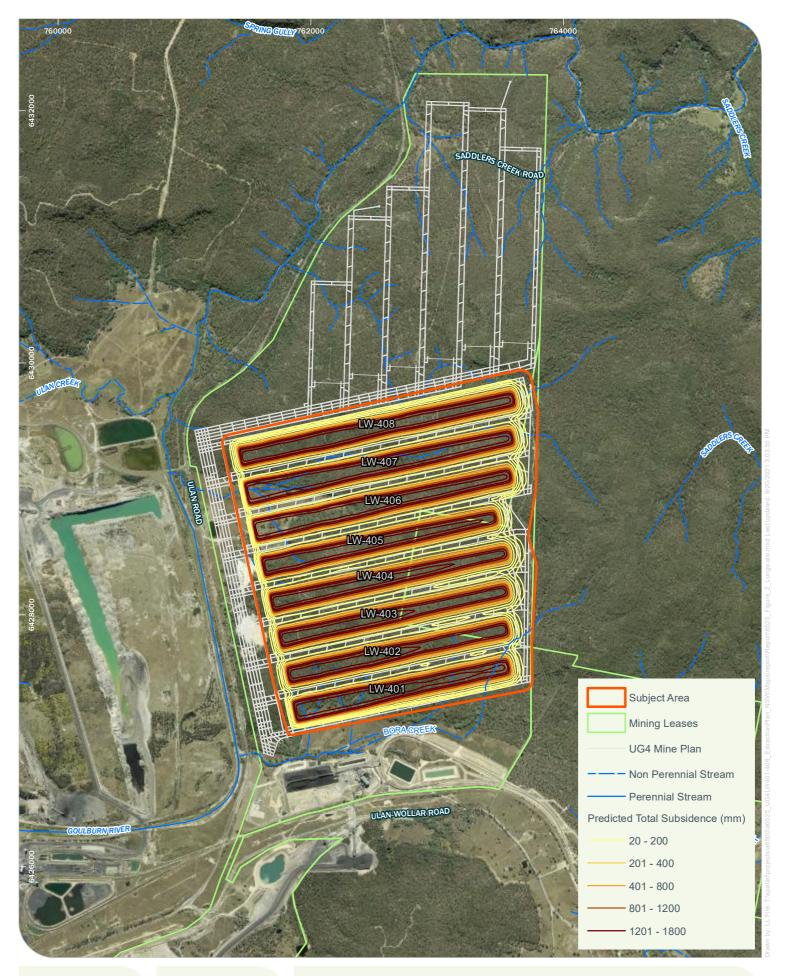




Regional Location of the Subject Area
UG4 LW401-408 Extraction Plan

Niche PM: Clare Anderson Niche Proj. #: 6525 Client: Moolarben Coal Operations

Figure 1







Longwalls 401-408 Layout and Subject Area
UG4 LW401-408 Extraction Plan

Niche PM: Clare Anderson Niche Proj. #: 6525 Client: Moolarben Coal Operations

Figure 2



2. Investigators and contributors

This technical report has been led by Jamie Reeves, endorsed by DPIE as a suitably qualified person, in accordance with the Moolarben Coal Complex Heritage Management Plan, with support from Clare Anderson and Chelsea Dell Freeman, heritage consultants at Niche.

Heritage surveys to inform this Aboriginal heritage technical report included the participation of representatives of the Registered Aboriginal Parties in accordance with the Heritage Management Plan.



3. Landscape context

The Subject Area is situated within the Central Tablelands region of NSW, north-east of Ulan. The topography ranges between undulating, ridge affected terrain and shallow alluvium and slope wash filled gullies and valleys (Strata Engineering 2006). Topographic relief is approximately 90 m between RL 410 m (AHD) to RL 500 m (AHD).

Ground slopes generally range between 10° and 20° on the ridges and decrease to between 0° and 10° on the ridge crests, foot slopes and in valley floor areas. Sandstone and conglomerate outcrops and cliff lines ranging from 5 m to 30 m high define the plateau / ridge crests. Slopes, ridges and valley floors are intersected by open depressions and gullies. Numerous loose boulders or talus exist on the mid-slopes and foot slopes of the ridges and cliff lines. The lithic to quartzose sandstone and conglomerate exposures are grey to orange-brown in colour, cross bedded and have low to high material strength (Strata Engineering 2006).

The slopes and ridgelines in the Subject Area are covered by re-growth woodland and native woodland vegetation, while the flats and undulating landforms have been historically cleared for pasture and heavily impacted by various agricultural activities and the development of mine related infrastructure.

The valley landscape is characterised by woodland remnants around creek line and road corridors in predominantly cleared valleys.

There are two soil landscapes as mapped by Murphy and Lawrence (1998) and depictured in Figure 3. These are further divided into land and resource units in Office and Heritage (2018), providing gradation between the footslopes and mid to upper sloped terrain present in the Subject Area.

Munghorn Plateau soil landscape is typically characterised by low undulating hills forming plateaux with slopes between 3 and 10%. Soils in the Munghorn Plateau Soil Landscape include shallow siliceous sands with yellow earths and yellow podzolic soils. Rock outcrops are often present. The archaeological expectation for this soil landscape is that it may accumulate Aboriginal objects, but these will be sparse outside of rockshelters and in open contexts will be subject to post-depositional movement in the skeletal and mobile siliceous sands which erode readily.

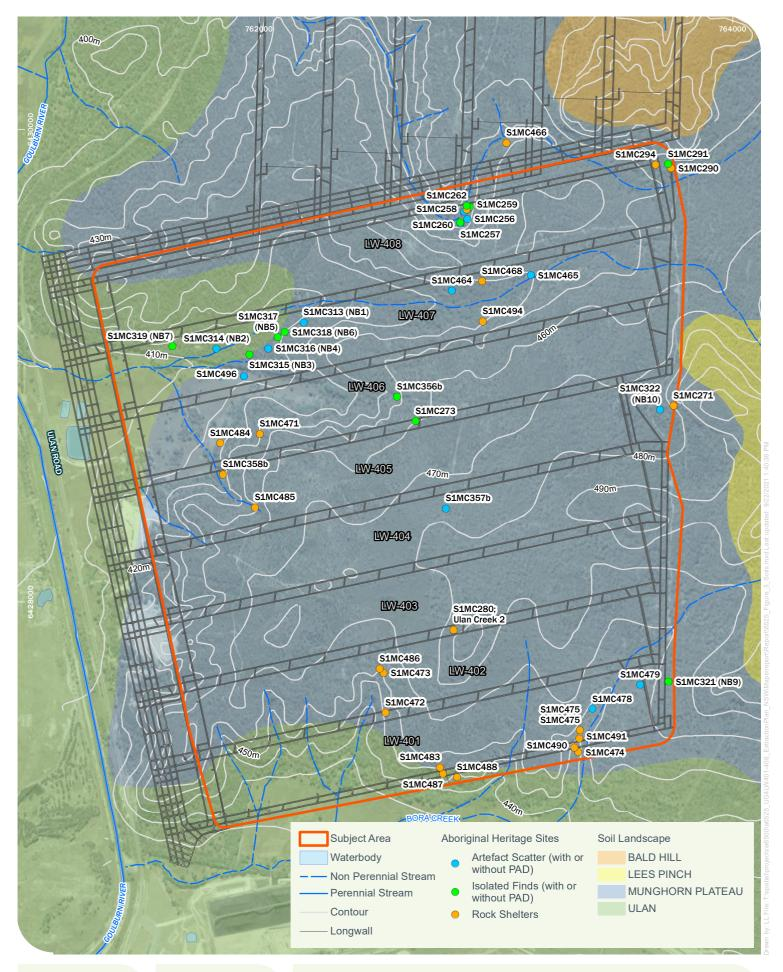
In the Office of Environment and Heritage (2018) soil and land resource mapping, the Munghorn Plateau soil landscape is further gradated into the Munghorn Plateau, Tinagroo and Wollangambe soil and land resource units. The Tingaroo and Wollangambe soil and resource units better represent the mid and upper slopes of the Munghorn soil landscape, where rockshelters are more likely to be present than the plateaux where overhangs and pagodas are less common.

The **Ulan** soil landscape is typically found in association with low undulating rises and creek flats on slopes between 2 and 10 %. Yellow podzolic soils are present on the lower slopes and drainage lines with yellow and brown earths, earthy sands and occasional occurrences of yellow solodic soils with salt sands. The land and resource unit further distinguishes between the footslopes (Ulan Variant B, erosional soil and land resource unit) with shallow gravelly bleached leptic tensols soils and the Ulan transferal unit. The Ulan soil landscape has moderate to high levels of erosion. Generally the Ulan soil landscape has good sub-surface archaeological potential.

The Goulburn River is the primary watercourse of the Subject Area, located to the west and north of the Subject Area. The Goulburn River was diverted in 1982 over approximately 4 km, to allow for mining to



continue within the region. Bora Creek is a non-perennial third order creek that runs generally west to the Goulburn River through the southern extent of the Subject Area.







Soil landscapes of the Subject Area
UG4 LW401-408 Extraction Plan

Niche PM: Clare Anderson Niche Proj. #: 6525 Client: Moolarben Coal Operations

Figure 3



4. Previous archaeological work

The coal mining areas around Moolarben, Wilpinjong and Ulan have been subject to continuous Aboriginal cultural heritage assessment and archaeological study since the 1980s.

4.1 Previous archaeological assessments of the Subject Area

The Subject Area has been assessed for Aboriginal heritage values during environmental assessment of major project approvals, modifications to existing approvals, and exploration environmental assessments.

Cultural heritage investigations and assessments previously conducted within the Subject Area are presented in Table 2.

Table 2: Cultural heritage investigations and assessments previously conducted within the Subject Area.

Author and Date	Report Title	Overview
Niche 2021	Archaeological Report UG4 Additional Survey, Moolarben, NSW	An additional survey of areas of Aboriginal cultural heritage sensitivity was conducted to inform this Extraction Plan. The survey focused on confirming the locations of known sites of high significance and investigating areas of cliff line and steep slopes in the MCO UG4 Subject Area which had not been surveyed during previous environmental assessments. The surveys were conducted in accordance with the Moolarben Coal Heritage Management Plan. Additional sites were identified, including artefact scatters with/without PAD and Shelters with/without Artefacts and/or PAD.
Niche 2019a	Addendum to Aboriginal Cultural Heritage Assessment, Moolarben Coal Operations UG4 Ancillary Works Modification	This assessment was an addendum to the original ACHA conducted in 2019. A survey was conducted over an additional 0.5 ha. No Aboriginal cultural heritages sites or areas of potential were identified during the survey.
Niche 2019b	Aboriginal Cultural Heritage Assessment, Moolarben Coal Operations UG4 Ancillary Works Modification	This assessment included a survey of the whole area of proposed modification and ranged across several different contexts including unmodified woodland, cleared areas of pasture, cleared areas of partially regrown woodland and vehicle tracks and roads. The survey resulted in the recording of four Aboriginal Heritage sites. This assessment recorded two previously recorded site, S1MC 230 and S1MC 278 and two additional sites, S1MC 460 and S1MC 461.
Niche 2016	Moolarben UG4 Exploration Boreholes – Aboriginal Objects Due Diligence Assessment	This due diligence assessment considered the proposed sites for 8 boreholes and associated access tracks in the UG4 area. The assessment included the partial survey of the Dewatering Bores and Access Track (South) area, but did not overlap elsewhere with other parts of the UG4 Ancillary Works Modification study area. No Aboriginal Heritage sites were found in the UG4 Ancillary Works Modification study area by this due diligence assessment.
AECOM 2014	Aboriginal archaeological due diligence assessment for Underground 4 (UG4) south drilling works	AECOM conducted due diligence assessment for a drilling program in the UG4 area. This due diligence assessment resulted in the recording of an open stone artefact site on the vehicle track in the Dewatering Bores and Access Track (South) area. This site is site number S1MC357.



Author and Date	Report Title	Overview
AECOM 2011	Archaeological Collection & Excavation: Northern Borefield Moolarben Coal Operations, Ulan, NSW	AECOM Australia Pty Ltd (AECOM) was commissioned by Moolarben Coal Operations Pty Ltd to conduct surface collection of 12 Aboriginal artefact scatters and excavation of two potential archaeological deposit (PAD) sites prior to impacts from the construction of a water pipeline and series of connected water boreholes within the Northern Borefield of Moolarben Coal Mine, NSW.
Hamm 2006a	Moolarben Stage 1 Aboriginal Cultural Heritage Assessment	This assessment included survey of a targeted sample of areas in the rocky country above the UG4 area, and extensive sampling of the lower slopes and flats where the current MCO Stage 1 open cuts and facilities are located. The survey recorded a range of Aboriginal Heritage sites within the UG4 area including isolated finds, open artefact scatters, grinding groove sites and Shelters with/without Art, Artefacts, Deposit, Grinding Grooves or PAD.
Hamm 2006b	Response to issues raised in respect of the Moolarben Coal project Aboriginal Cultural Heritage Assessment	In Responses to Submissions, Hamm considered the know Aboriginal Heritage site in the context of the Preferred Underground Mine Plan including the revision of the risk of subsidence impacts.

4.2 Previous survey coverage of the Subject Area

Additional survey was undertaken across UG4 in March 2021 to inform the Extraction Plan. Surveyed areas in relation to the Subject Area are shown in Figure 4.

Survey coverage across the Subject Area has been achieved consistent with the HMP, targeting all landforms site types susceptible to subsidence, including:

- Breaks of slope where boulders could be present
- Clifflines, steep slopes and ridgelines with exposed rock
- Open depressions and gullies with exposed rock.

All rock shelters, overhangs, boulders, tor like structures and drainage lines with exposed stone that were present in the survey area were inspected for evidence of past Aboriginal land use.

A small gully located within the Dronvisa Quarry Mining Lease was not surveyed in March 2021 (for safety reasons). This area is not considered to be detrimental to the survey's adequacy or effectiveness due to previous surveys' conducted by Dronvisa Pty Ltd and existing disturbance from the quarry.

4.3 Archaeological model and synthesis of Wiradjuri land use in the Subject Area

The previous archaeological work at the Ulan, Moolarben and Wilpinjong Coal Mines represents a very intensive amount of study for a relatively small area. As such a good model of past Wiradjuri land use and its archaeological traces has been developed by Kuskie (2009).

The model states that most evidence of occupation will date within the last 5,000 years though may have extended 30,000 – 40,000 years Before Present. The model determines three zones of resources: primary resource zones, secondary resource zones and a third zone that encompasses the land beyond primary and secondary resource zones (Kuskie 2009: 79-87).



Primary resource zones: areas of more abundant and diverse resource rich zones in north-east Wiradjuri territory including the junction of the higher order watercourses such as Goulburn and Talbragar Rivers would most likely be a focus of occupation. These zones may have supported nuclear and extended family base camps, community base camps and congregations of larger groups. This zone may have been subject to longer stays and more frequent occupation than other areas, such as, secondary resource zones. The model states that these zones would contain substantially higher counts and densities of artefacts, a greater range of stone materials and artefact types and a higher number of activity areas would be present.

Secondary resource zones: these are areas where resources such as watercourses, swamps and wetlands occur in proximity of higher order watercourses and associated flats and terraces. Examples of secondary resource zones in the Ulan area include higher order parts of Moolarben Creek. In the model these zones were utilised for regular but sporadic seasonal encampments of small parties, but occupations of the encampments would typically have been for short periods. Compared to the surrounding areas this resource zone will host moderately higher counts and densities of artefacts, a number of activity areas, and a relatively broad range of raw materials and artefact types (but much lesser range than sites in primary resource zones).

Outside primary and secondary zones: occupation is anticipated to be hunter gatherer activities with small parties of men, women or children. Movement across the landscape would be transitory between resource locations and may include special purpose journeys for ceremonial purpose or the procurement of stone. Utilisation of landforms such as simple slopes, ridge crests, spur crests and lower order watercourses would be far less intense than that found in primary and secondary resource zones. The evidence of this occupation would be low to very low artefact counts and densities, little range in the number of activity areas, and dates of sporadic occupation rather than continuous occupation. Evidence of stone quarries at sources may also be present.

In this model, the Subject Area contains areas within or in close proximity to secondary resource zones where Bora Creek and the unnamed tributaries flow towards and into the Goulburn River and areas that would be considered outside of primary and secondary zones.

Activities that may have occurred in the landscape include food procurement and processing, food consumption, maintenance and production of tools, the building of shelter, children's play and learning, ceremonial activity, spiritual activity, burials and social and political activity by Aboriginal people.

Many of these past activities in the landscape by Wiradjuri people will have left archaeological evidence that can be discovered and interpreted. For instance, food procurement and processing might be evident through the presence of usewear and residue on stone tools. The stone tools themselves are also evidence of other day-to-day activities such as the creation and use of other tools and products, which may be made from organic material that does not survive in the archaeological record. Social, cultural and cosmological aspects of life can be interpreted from rock-art and ceremonial activities may be inferred from the presence of carved trees, bora grounds and stone arrangement.

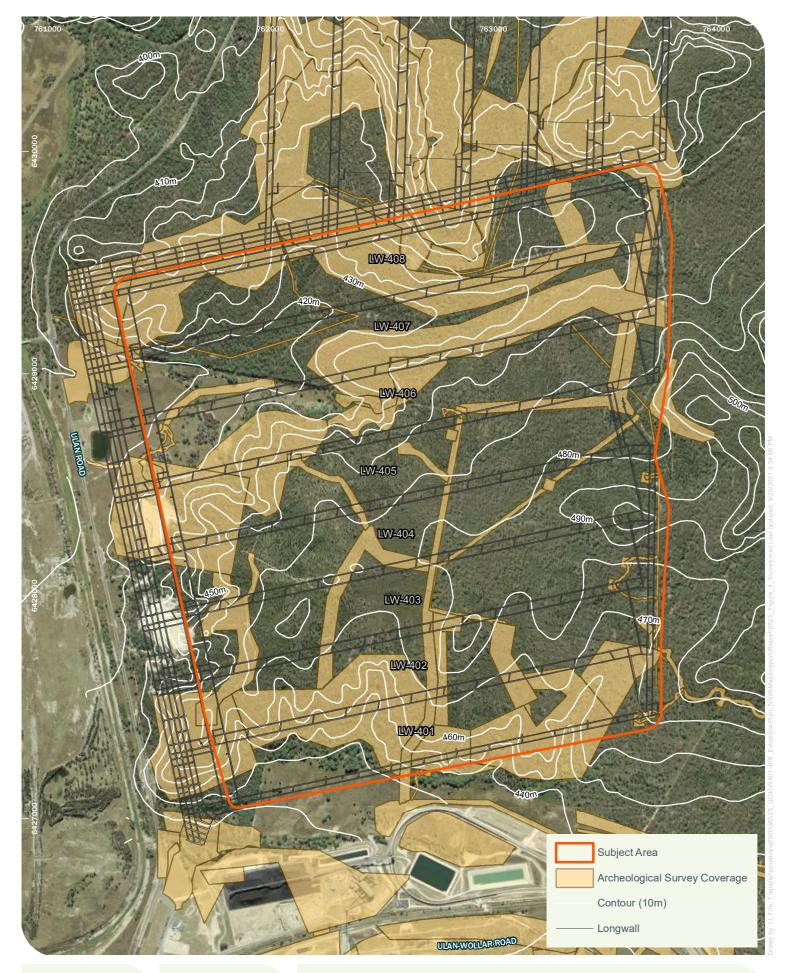
The archaeological model predicts that most stone artefacts will be made of quartz due to its ease of access and availability in the local landscape. The model hypothesises that the relative intensity of use of each of the materials will be dependent on the proximity of the original source of the stone. Most stone procurement is hypothesised to have occurred during normal daily and seasonal movement without the need for special purpose visits to raw material sources. As a result of the abundance of available local stone, the stone is less likely to exhibit intensive reduction as evidence of conservation of material.



Most stone technology will be basic and non-specific (e.g. complete and broken flakes) with low frequencies of microblade or microlithic technologies, bipolar knapping, backing and usewear.

Grinding grooves for the sharpening of ground edge axes may occur on exposed sandstone bedrock, but are unlikely to occur in high numbers within LW401-408. Where they occur in areas of hills and ridges these occurrences would most likely represent occasional activity and short-term activities.

The predicted use of this area by Wiradjuri people in the past was that it was utilised for regular but shorter visits to transitory visitation of small family groups, moving to and from primary and other secondary resource zones with special visits for ceremonial purposes and resource acquisition, for example travelling between occupation sites along the river, Bora Creek and unnamed tributaries to/from the shelter and art sites (S1MC280, S1MC287-291) and along the unnamed drainage line to the shelters sites with artefacts and the grinding groove complex at S1MC 264. Accordingly, the past traces of Wiradjuri land use are predicted to reflect this, with the area containing a moderate number of sites, and sites that contain low to moderate numbers of artefacts and features. The Subject Area has the potential to contain both open sites containing stone artefacts and rock shelters with stone artefacts, grinding grooves and art.







Previously surveyed areas of the Subject Area UG4 LW401-408 Extraction Plan

Niche PM: Clare Anderson Niche Proj. #: 6525 Client: Moolarben Coal Operations

Figure 4



5. Aboriginal Heritage sites within LW401-408

5.1 Register searches and MCO Aboriginal Sites Database

Moolarben Coal maintains an Aboriginal Sites Database which provides an up-to-date database of all known Aboriginal Heritage sites at the Moolarben Coal Complex. The database was interrogated to provide a list of all known Aboriginal Heritage sites within the Subject Area. In addition to this, extensive Aboriginal Heritage Information Management System (AHIMS) Searches (#569300 and #569290) were conducted on 18 February 2021 (Annex 1). A summary of known Aboriginal Heritage sites by site features previously recorded in the Subject Area is presented in **Table 3**.

Table 3: Count of recorded Aboriginal Heritage sites within the Subject Area by Site Type

Site Type	Grand Total
Open Artefact Sites and PAD	22
Artefacts	7
Artefacts (Isolated Find)	11
Artefacts and PAD	4
Grinding Grooves and Shelters with/without grinding grooves and/or artefacts and/or PAD	23
Shelter	1
Shelter with Artefacts	6
Shelter with Grinding Groove, Artefact and PAD	1
Shelter with Artefacts and PAD	6
Shelter with Grinding Groove, Art, Artefact and PAD	1
Shelter with PAD	8
Grand Total	45

Of the 45 Aboriginal Heritage sites within the Subject Area, eight (8) Aboriginal heritage sites have been salvaged under existing approvals. Of the remaining 37 sites *in-situ*, one Aboriginal Heritage site has been assessed as having high scientific significance, a Shelter with Artefacts and Grinding Grooves, known as S1MC280; Ulan Creek 2 (AHIMS ID#36-3-0042). Eight (8) Aboriginal Heritage sites have been assessed to have moderate scientific significance and twenty-eight (28) have been assessed to have low scientific significance.

The location and a description of the remaining Aboriginal Heritage sites within the Subject Area is shown in Table 4.



Table 4: Aboriginal Heritage sites in LW401-408 (Previously identified and newly identified), excluding those that have managed under the HMP

those that have managed under the first					
AHIMS ID	Site Name	Site Type	Easting (GDA2020)	Northing (GDA2020)	Number of artefacts/ features
36-3-1071	S1MC256	Shelter with Artefacts	762879	6429621	23 stone artefacts
36-3-1072	S1MC257	Artefacts	762851	6429601	3 stone artefacts
36-3-1073	S1MC258	Artefacts	762866	6429653	2 stone artefacts
36-3-1074	S1MC259	Artefacts (Isolated Find)	762890	6429672	1 stone artefact
36-3-1075	S1MC260	Artefacts (Isolated Find)	762850	6429606	1 stone artefact
36-3-1076	S1MC261	Shelter with Artefacts	762877	6429661	2 stone artefacts
36-3-1077	S1MC262	Artefacts (Isolated Find)	762877	6429677	1 stone artefact
36-3-1086	S1MC271	Shelter with Artefacts	763750	6428830	8 stone artefacts
36-3-1088	S1MC273	Artefacts (Isolated Find)	762661	6428765	1 stone artefact
36-3-0042	S1MC280; Ulan Creek 2	Shelter with Art, Artefacts and Grinding Grooves	762822	6427881	8 Grinding Grooves 2 hand stencils 4 stone artefacts PAD
36-3-1104	S1MC290	Shelter with Artefacts	763740	6429836	5 stone artefacts
36-3-1105	S1MC291	Artefacts (Isolated Find)	763727	6429854	1 stone artefact
36-3-1108	S1MC294	Shelter with Artefacts	763674	6429850	1 stone artefact
36-3-1415	S1MC321(NB9)	Artefacts (Isolated Find)	763729	6427663	1 stone artefact
36-3-1416	S1MC322 (NB10)	Artefacts and PAD	763694	6428814	3 stone artefacts
36-3-3304	S1MC356b	Artefacts (Isolated Find)	762582	6428869	1 stone artefact
36-3-3305	S1MC358b	Shelter with Artefact and PAD	761847	6428540	1 stone artefact
36-3-3799	S1MC464	Artefacts	762814	6429318	28 stone artefacts
36-3-3800	S1MC465	Artefacts and PAD	763147	6429384	11 stone artefacts
36-3-3804	S1MC466*	Shelter with Artefacts and PAD	763057	6429951	21 stone artefacts (located along drainage line outside of shelter)
36-3-3801	S1MC468	Shelter with Artefacts and PAD	762941	6429358	2 stone artefacts
36-3-3802	S1MC471	Shelter with PAD	762003	6428711	-
36-3-3803	S1MC472	Shelter with Artefacts and PAD	762533	6427532	8 stone artefacts
36-3-3798	S1MC473	Shelter with PAD	762525	6427700	-
36-3-3785	S1MC474	Shelter with Artefacts and PAD	763347	6427365	8 stone artefacts
36-3-3786	S1MC475	Shelter with	763355	6427457	1 stone artefact,



AHIMS ID	Site Name	Site Type	Easting (GDA2020)	Northing (GDA2020)	Number of artefacts/ features
		Grinding Groove, Artefact and PAD			1 Grinding Groove
36-3-3796	S1MC478	Artefacts	763408	6427548	8 stone artefacts
36-3-3787	S1MC479	Artefacts and PAD	763609	6427650	5 stone artefacts
Pending	S1MC483	Shelter with PAD	762763	6427300	-
36-3-3788	S1MC484	Shelter with Artefacts	761836	6428672	1 stone artefact
36-3-3795	S1MC485	Shelter with PAD	761982	6428401	-
36-3-3789	S1MC486	Shelter with PAD	762509	6427718	-
36-3-3794	S1MC487	Shelter	762776	6427273	No cultural material
36-3-3790	S1MC488	Shelter with Artefacts and PAD	762835	6427259	1 stone artefact
36-3-3791	S1MC490	Shelter with PAD	763332	6427384	-
36-3-3792	S1MC491	Shelter with PAD	763352	6427422	-
36-3-3793	S1MC494	Shelter with Artefacts and PAD	762943	6429187	3 stone artefacts

^{*}S1MC466 The Shelter is located outside of the Study Area for Longwalls 401-408. The extent of the site is within the Study Area, however it is unlikely that the open artefact scatters or isolated finds with associated PAD themselves would be impacted by mine subsidence (MSEC 2021)







Wiradjuri heritage sites in LW401-408
UG4 LW401-408 Extraction Plan

Niche PM: Clare Anderson Niche Proj. #: 6525 Client: Moolarben Coal Operations

Figure 5



5.2 Analysis and discussion

5.2.1 Site distribution

The sampling strategy proved to be effective in identifying Aboriginal Heritage sites within LW401-408 in UG4, with shelters and overhangs occurring within most cliff lines and along moderate and steep slopes within the UG4 area, as well as open artefact scatters and isolated finds occurring within the sandy soils along creeks and drainage lines.

Survey coverage is considered to have met the requirements for additional survey in accordance with the HMP.

5.2.2 Site types and frequency

Overview and comparison

A comparison of site features recorded across MCC, Ulan and Wilpinjong was undertaken. While many of the variations in site type and frequency across MCC, Ulan and Wilpinjong can be explained through the different landforms and landscapes present at each of the mines, the following statements can be made regarding the archaeological resources within UG4:

- MCC contains relatively fewer shelter sites compared with Ulan and Wilpinjong.
- S1MC280, with its specific components (Shelter with Art, Artefacts, Grinding Grooves and PAD), is a rare site type across the local area. It should be considered to have high rarity values.
- S1MC475, a Shelter with Artefacts, Grinding Grooves and PAD, represents 12.5% of the total number of sites with these components, making it uncommon in the local region.
- Grinding groove sites are relatively uncommon across MCC, Ulan and Wilpinjong.
- Open artefact sites, containing isolated finds, multiple artefacts and/or PAD are common across the local region.

Art assemblage

One Aboriginal Heritage site within UG4 contains art: S1MC 280. Two red ochre hand stencils are located at the northern end of the site. The hand stencils have not changed condition since last recorded. The shelter also contains eight grinding grooves located on a boulder at the entrance to the shelter and four stone artefacts. Charcoal is present across the floor of the shelter.



Plate 1: S1MC280 (AHIMS ID#36-3-0042) site overview photograph, taken in March 2021



Plate 2: S1MC280, hand stencils within UG4.





Plate 3: Grinding groove detail at S1MC280; Ulan Creek 2 (AHIMS ID#36-3-0042).



Plate 4: Current condition of rear of shelter at S1MC280; Ulan Creek 2 (AHIMS ID#36-3-0042).

Grinding groove features

Two Aboriginal Heritage sites within LW401-408 contain grinding grooves, one within a shelter, and one adjacent a shelter:

- S1MC280
- S1MC475

Each of these sites are uncommon to rare in the local region and contain other site features such as art, artefacts and/or PAD. Both sites contain archaeological deposit which may offer opportunities to identify subsurface Aboriginal objects and dating samples to inform an understanding of Wiradjuri land use over time. Each of the sites are connected via easily traversable terrain where other Aboriginal Heritage sites are situated, have identifiable resources such as watercourses and plant species with cultural uses and contain stone artefacts manufactured from similar raw materials. These sites have research value with scientific methods offering research opportunities to explore connectivity between sites (for example, differing grinding techniques, raw material usage, reduction strategies, cost/benefit and path analysis).

Stone artefact assemblage

Raw material types observed within LW401-408 included:

- Quartz, both crystal and milky quartz
- Tuff
- Silicified tuff
- Chert
- Fossilised wood
- Quartzite
- Fine-grained volcanic
- Sandstone

Raw materials types for stone artefacts recorded in LW401-408 are common to the MCC, Ulan and Wilpinjong assemblages.

Stone artefact types within LW401-408 included:

- Complete and broken flakes
- Tools with retouch, backing or usewear



- Cores
- Chopper/Multipurpose tool (S1MC478)

The chopper/multipurpose tool at S1MC478 represents an uncommon artefact type within the MCC assemblage.

Stone artefacts observed during surveys for LW401-408 were reduced using a variety of techniques and strategies by Aboriginal people including:

- Hand-held percussion
- Bipolar flaking and/or anvil rested
- Microblade reduction
- Elongated flake reduction
- General, non-specific reduction techniques

Rotated, exhausted cores and platform preparation flakes were noted in a variety of raw materials including chert, silicified tuff and fossilised wood, which is in line with previous observations that there are differences in the way milky quartz and non-quartz materials are worked and transported in the local area (Doelman 2018).

5.2.3 Revisiting the predictive model

The results of surveys undertaken within LW401-408 support the predictive model developed by Kuskie (2009, 2018). The material evidence within UG4 supports the hypothesis that Aboriginal people in the past utilised the UG4 landscape:

- For regular but shorter visits to transitory visitation by small family groups, moving to and from
 primary and other secondary resource zones with special visits for artistic and cultural maintenance
 purposes and resource acquisition, for example travelling between occupation sites along the river,
 Bora Creek (S1MC474, S1MC475), and unnamed tributaries to/from the shelter and art sites
 (S1MC280, S1MC287-291) and along the unnamed drainage line to the shelters sites with artefacts
 and the grinding groove complex at S1MC264.
- For transient movement and use outside primary and secondary zones, for example reflected by isolated and less frequent, low density stone artefact scatters such as S1MC476.

Accordingly, the past traces of Wiradjuri land use reflect this, with UG4 containing a moderate number of sites, and sites that contain low to moderate numbers of artefacts and features with a few notable exceptions (eg. S1MC264).

The Subject Area demonstrates Wiradjuri people were using shelters and overhangs within most cliff-lines and along moderate and steep slopes within the UG4 area, as well as the sandy soils along creeks and drainage lines for a range of utilitarian activities including habitation, building fireplaces, food processing (grinding), production, maintenance and discard of stone implements. The production and maintenance of stone implements was undertaken using a range of techniques including the grinding and sharpening of hatchets/axes/spears, generalised reduction strategies of other tools and specific reduction strategies such as microblade, blade and bipolar flaking. On rare occasions, rock art was produced in the Subject Area.



6. Scientific values and significance assessment

6.1 Assessment framework

The Burra Charter (Australia ICOMOS 2013) defines the basic principles and procedures to be observed in the conservation of important places. It provides the primary framework within which decisions about the management of heritage sites in Australia should be made.

The NSW Aboriginal cultural heritage regulatory framework supports the significance assessment of Aboriginal archaeological sites and provides guidelines for this ACHA within the *Guide to investigating*, assessing and reporting on Aboriginal cultural heritage in NSW (OEH 2011). The *Guide to investigating*, assessing and reporting on Aboriginal cultural heritage in NSW (OEH 2011) outlines two main themes in the overall Aboriginal cultural heritage significance assessment process, namely, the identification of the cultural/social significance of Aboriginal objects and/or places to Aboriginal people and the identification of the scientific (archaeological) significance to the scientific/research community. These themes encapsulate those aspects of the Burra Charter that are of particular relevance to Aboriginal objects and places.

6.1.1 Cultural significance

The Burra Charter defines cultural significance as being derived from the following values: aesthetic value, historic value, scientific value and social value however, more precise categories may be developed as an understanding of a particular place or site increases (Table 14).

Table 5: Values from which cultural significance is derived

Description
Aesthetic value includes aspects of sensory perception for which criteria can and should be stated. Such criteria may include consideration of the form, scale, colour, texture and material of the fabric; the smells and sounds associated with the place and its use.
Historic value encompasses the history of aesthetics, science and society, and therefore to a large extent underlies all of the terms set out in this section. A place may have historic value because it has influenced, or has been influenced by, an historic figure, event, phase or activity. It may also have historic value as the site of an important event. For any given place the significance will be greater where evidence of the association or event survives in situ, or where the setting are substantially intact, than where it has been changed or evidence does not survive. However, some events or association may be so important that the place retains significance regardless of subsequent treatment
The scientific or research value of a place will depend upon the importance of the data involved, on its rarity, quality or representativeness (conservation value), and on the degree to which the place may contribute further substantial information.
Social or cultural value refers to the spiritual, traditional, historical or contemporary associations and attachments the place or area has for Aboriginal people. Social or cultural value is how people express their connection with a place and the meaning that place has for them. Places of social or cultural value have associations with contemporary community identity. These places can have associations with tragic or warmly remembered experiences, periods or events. Communities and individuals can experience a sense of loss should a place of social or cultural value be damaged or destroyed.



6.1.2 Scientific significance

The Guidelines specify that information about scientific values will be gathered through archaeological investigation carried out according to the *Code of Practice for Archaeological Investigation of Aboriginal Objects in New South Wales* (DECCW 2010b). The *Code of Practice for Archaeological Investigation of Aboriginal Objects in New South Wales* (DECCW 2010b) itself does not specify criteria for assessment of Aboriginal objects, but rather suggests to "identify the archaeological values and assess their significance." The assessment must be supportable and the assessment criteria must reflect best practice assessment processes as set out in the Burra Charter. The scientific values described in the Burra Charter were considered further by the then NSW National Parks and Wildlife Service in their *Aboriginal Cultural Heritage Standards and Guidelines Kit* (DEC 1997). In lieu of specific criteria, the advice from the *Aboriginal Cultural Heritage Standards and Guidelines Kit* (DEC 1997) is summarised and paraphrased below to provide guidance to the assessment of scientific values.

Table 6: Criteria for assessing scientific value

Scientific value	Description
Research potential	It is the potential to elucidate past behaviour which gives significance under this criterion rather than the potential to yield collections of artefacts. Matters considered under this criterion include the intactness of a site, the potential for the site to build a chronology and the connectedness of the site to other sites in the archaeological landscape.
Representativeness	As a criterion, representativeness is only meaningful in relation to a conservation objective. Presumably all sites are representative of those in their class or they would not be in that class. What is at issue is the extent to which a class of sites is conserved and whether the particular site being assessed should be conserved in order to ensure that we retain a representative sample of the archaeological record as a whole. The conservation objective which underwrites the 'representativeness' criteria is that such a sample should be conserved.
Rarity	This criterion cannot easily be separated from that of representativeness. If a site is 'distinctive' then by definition, it will be part of the variability which a representative sample would represent. The criteria might best be approached as one which exists within the criteria of representativeness, giving a particular weighting to certain classes of site. The main requirement for being able to assess rarity is to determine what is common and what is unusual in the archaeological record, but also the way that archaeology confers prestige on certain sites because of their ability to provide certain information. Items may be common, uncommon or rare. The criterion of rarity may be assessed at a range of levels including local, regional, state, national, and global.
Educational potential	This criterion relates to the ability of the cultural heritage item or place to inform and/or educate people about one or other aspects of the past. It incorporates notions of intactness, relevance, interpretative value and accessibility. Where archaeologists or others carrying out cultural heritage assessments are promoting/advocating the educational value of a cultural heritage item or place it is imperative that public input and support for this value is achieved and sought. Without public input and support the educative value of the items/places is likely to not ever be fully realised.
Aesthetics	In relation to heritage places, aesthetic significance is generally taken to mean the visual beauty of the place. Aesthetic value is not inherent in a place but arises in the sensory response people have to it. The guidelines provide no expectation for archaeologists to consider aesthetic values, it is often the case that the aesthetics including the physical setting of an archaeological site or a landscape contributes to its cultural heritage significance. Examples of archaeological sites that may have high aesthetic values include rock art sites or sites located in environments that evoke strong sensory responses.



6.1.2.1 Grading scientific values

The following gradations, where a site or zone satisfies at least one criterion, have been applied to provide a measure of the archaeological values/significance for Aboriginal objects identified within the subject area, and to provide an overall assessment of the significance of each of the zones used that define the subject area.

Table 7: Criteria for grading significance

Gradation	Description
Low	The site or object contains only a single or limited number of features, and has no potential to meaningfully inform our understanding of the past beyond what it contributes through its current recording (i.e. no or low research potential). The site or object is a representative but unexceptional example of the most common class of sites or objects in the region. Many more similar examples can be confidently predicted to occur within the subject area, and in the region.
Moderate	The site or object derives value because it contains features, both archaeological and contextual, which through further investigation may contribute to our understanding of the local past. These features include, but are not limited to: the relationship with landscape features or other Aboriginal archaeological sites or areas of identified heritage importance; diagnostic archaeological or landscape features that inform a chronology; and a relatively large assemblage of stone artefacts. The presence of a diverse artefact and feature assemblage, and connectedness with landscape features and other notable sites provide relatively higher representative and rarity values than sites of low significance.
High	The site or object has value because it contains archaeological and/or contextual features which through further investigation may significantly contribute to our understanding of the past, both locally and on a regional scale. These features include, but are not limited to: Aboriginal ancestral remains; the site's relationship with landscape features or other Aboriginal archaeological sites or areas of identified heritage importance; diagnostic archaeological or landscape features that inform a chronology; and a very large assemblage of stone artefacts associated with other features such as oven remains or shell midden. Such sites will be relatively rare, and will be representative of a limited number of similar sites that make up this class; hence they derive high representative and rarity values.

6.2 Assessment of Scientific significance

The Registered Aboriginal Parties have stated that all landscapes and Aboriginal Heritage sites have high cultural value. This section of the report provides an assessment of scientific significance for all sites in the Subject Area, presented in Table 8, with detailed statements of scientific significance for all sites assessed as having moderate or higher scientific significance.

The recorded Aboriginal Heritage sites provide material evidence of Wiradjuri people's use of shelters and overhangs within most cliff lines and along moderate and steep slopes within the UG4 area, as well as the sandy soils along creeks and drainage lines for a range of utilitarian and artistic activities.

S1MC280; Ulan Creek 2 (AHIMS ID#36-3-0042), Shelter with Art, Artefacts and Grinding Grooves -High significance

S1MC280; Ulan Creek 2 (AHIMS ID#36-3-0042), Shelter with Art, Artefacts and Grinding Grooves is a rare, multi-component sites with two red ochre hand stencils, eight grinding grooves and four stone artefacts, located centrally above the chain pillar between Longwalls 402 and 403. The site contains jointing at 5-10 m spacing with some collapsed rock. Archaeological deposits of greater than 60 cm in depth and further surface stone artefacts may be present within and immediately adjacent to the shelter.



While the condition of the site appears to have deteriorated since its original recording due to: fire, which has distributed charcoal across the floor of the shelter, and non-mining induced cracking in the rear of the shelter, away from the art, it is considered to have high scientific significance on a regional scale as it is a representative example of an rare multi-component site type including art and grinding grooves. The site has high research value as it may contribute to our understanding of Aboriginal life and connectivity between sites in the region through comparative analysis of other art sites and the relationship to its internal features, sourcing studies of the ochre pigment, usewear and residue analysis of grinding grooves and polish of the boulders in the rear of the shelter and stone artefact analysis. Where dateable samples are recovered, the site has the potential to provide information regarding the chronology of Wiradjuri land use in the region.

S1MC271 (AHIMS ID#36-3-1086), Shelter with Artefacts- Moderate scientific significance

S1MC271 (AHIMS ID#36-3-1086) is a shelter with artefacts located along a ridge crest in the Munghorn Plateau. The site consists of a small rock shelter facing south, with evidence of moderate exfoliation and oxidation. The ground in front of the shelter is flat with limited animal impacts. A scatter of 8 stone artefacts are located in front of the shelter. No artefacts are evident on the shelters floor. The site type is uncommon within the Moolarben Coal Complex but is relatively common within the local region. The site is considered to have moderate scientific significance due to the number of artefacts present, the possible research value of the shelter and the connectivity in the landscape with site S1MC322, an artefact scatter and PAD.



Plate 5: S1MC271 (AHIMS ID#36-3-1086) site overview photograph (Source: Hamm 2006a).

S1MC322 (NB10) (AHIMS ID#36-3-1416), Artefacts and PAD- Moderate scientific significance

S1MC322 (NB10) (AHIMS ID#36-3-1416), consists of an artefact scatter with Potential Archaeological Deposit located on lower ridge slope within a colluvial deposit 40 m below a sandstone outcrop containing S1MC271 (AHIMS ID#36-3-1086). Three crystalline quartz flakes were recorded in disturbed context. While the site's components were recorded as having low scientific value on the AHIMS site card, S1MC322 (NB10) likely represents a continuation of S1MC271, a Shelter with eight stone artefacts (Hamm 2006, MCO



2010). S1MC322 (NB10) is considered to have moderate research value due to is connectivity in the landscape with S1MC271.

S1MC464 (AHIMS ID#36-3-3799), Artefacts- Moderate scientific significance

S1MC464 is an open artefact scatter with 28 stone artefacts. The site and its components are common and well represented in the local region. The artefact assemblage contains a diverse range of raw material types common to the Ulan and Moolarben region including quartz, tuff, chert and fossilised wood. The site has limited conservation value and other more representative sites are conserved within the Moolarben Coal Complex, Ulan Coal and Wilpinjong Coal conservation areas and within the salvaged assemblage in the Keeping Place. S1MC464, S1MC 465 and S1MC 468 have scientific value as its sandy deposits and artefact assemblage may be datable through OSL/TL and provide information regarding the chronology of Aboriginal use of the UG4 area. While the topsoil of the site has been disturbed through historical earthworks, vehicle movement and sheetwash, portions of the site have not been impacted by this activity and the site demonstrates connectivity due to its close proximity to rock shelter sites, connected by a drainage line that provides a short walk along recognisable landscape features to other sites, landscape features and artefacts. The sites therefore have scientific value by providing an opportunity to explore connections and relationships between artefacts, sites and landscape use across a cross section of landscapes from drainage line to rockshelter sites.



Plate 6: General photo of site S1MC 464 (AHIMS ID#36-3-3799), facing south.



Plate 7: Tuff and quartz stone artefacts at site S1MC 464 (AHIMS ID#36-3-3799).

S1MC465 (AHIMS ID#36-3-3800), Artefacts and PAD- Moderate scientific significance

S1MC465 is an open artefact scatter with Potential Archaeological Deposit comprising 11 stone artefacts and Potential Archaeological Deposit, approximately 200 m east of S1MC 464, situated on a flat between a drainage line, and a continuous exposure of sandstone, with occasional overhangs, at the break of slope.

The site type and its features are common in the local region. The artefact assemblage contains a diverse range of raw material types common to the Ulan and Moolarben region including quartz, tuff, chert and fossilised wood. The site has limited conservation value and other more representative sites are conserved within the Moolarben Coal Complex, Ulan Coal and Wilpinjong Coal conservation areas and within the salvaged assemblage in the Keeping Place. S1MC464, S1MC 465 and S1MC 468 have scientific value as its sandy deposits and artefact assemblage may be datable through OSL/TL and provide information regarding the chronology of Aboriginal use of the UG4 area. While the topsoil of the site has been disturbed through historical earthworks, vehicle movement and sheetwash, the site demonstrates a high degree of connectivity due to its close proximity to rock shelter sites, connected by a drainage line that provides a short walk along recognisable landscape features to other artefacts, sites and landscape features. The sites



therefore have scientific value by providing an opportunity to explore connections and relationships between artefacts, sites and landscape use across a cross section of landscapes from drainage line to rockshelter sites.



Plate 8: General photo of site S1MC 465 (AHIMS ID#36-3-3800), facing east.



Plate 9: Tuff and chert stone artefacts at S1MC 465 (AHIMS ID#36-3-3800).

S1MC466 (AHIMS ID#36-3-3804), Artefacts and PAD- Moderate scientific significance

S1MC466 is a sandstone outcrop with an open artefact scatter and Potential Archaeological Deposit. The site comprises of a shelter with limited overhang associated with an open low to moderate density artefact scatter, consisting of 21 artefacts and a Potential Archaeological Deposit visible in exposures along a sandy, incised drainage line. Deposits exposed in the creekline appear to be greater than 50 cm in depth. The drainage line connects two shelter complexes, one containing Wiradjuri cultural heritage sites S1MC 256-262 and the other containing Wiradjuri cultural heritage sites S1MC289-296. It is likely S1MC 466 forms part of a continuous artefact scatter along the drainage line, with its visible components extending over a 270 m by 60 m area. The small overhang associated with the site is located outside LW 401-408 and will not be impacted by subsidence, however the extent of the artefact scatter will be impacted by LW 401-408.

The site type and its features of site S1MC466 are uncommon within MCC but relatively common in the local region. S1MC466 has scientific value as its sandy deposits and artefact assemblage may be datable through OSL/TL and provide information regarding the chronology of Aboriginal use of the UG4 area. The depth of the deposit offers the potential to preserve one or more layers of occupation. The site's close proximity to rockshelter sites, connected by the drainage line which in turn flows through to S1MC 264, provide an opportunity to explore connections and relationships between artefacts, sites and landscape use across a cross section of landscapes from cliff, plateau, ridge and gully to the high significance S1MC 264 at the base of the Gully near the Goulburn River and to the Bora Creek Conservation area. The site is therefore considered to have *moderate* scientific significance.





Plate 10: General photo of site S1MC 466 (AHIMS ID#36-3-3804), facing north. Sandstone outcrop with limited overhang.



Plate 11: Incised drainage line intersection at site S1MC 466 (AHIMS ID#36-3-3804).



Plate 12: S1MC 466 (AHIMS ID#36-3-3804) – stone artefacts



Plate 13: S1MC 466 (AHIMS ID#36-3-3804)- chert flake with usewear.

S1MC474 (AHIMS ID#36-3-3785), Shelter with Artefacts and PAD – Moderate scientific significance

The representatives of the Registered Parties noted that the gully, drainage line, and shelters would have been a good place for families to live, sit and work stone. The setting of this site, with its twin shelters, was noted as being pleasant and unusual by the representatives of the Registered Aboriginal Parties during the site inspection. Shelters with Artefacts (with/without PAD) represent 6% of sites recorded across MCO, Ulan and Wilpinjong. S1MC474 and S1MC475 have some conservation value due to their aesthetic appeal, distinctiveness with twin shelters, the range of the artefact assemblage and connectivity to other sites in the region. Portions of the site are in fair to good condition while other portions have been disturbed by animal burrowing. S1MC474 has scientific value as its sandy deposits and artefact assemblage may be datable through OSL/TL and provide information regarding the chronology of Aboriginal use of the UG4 area. the potential to preserve one or more layers of occupation. The site's close proximity to rockshelter sites, connected by the drainage line which in turn flows through to Bora Creek, provide an opportunity to explore connections and relationships between artefacts, sites and landscape use.





Plate 14: General photo of site S1MC 474 (AHIMS ID#36-3-3785), facing east. Stone artefacts eroding from dripline and visible at exposure around tree. Twin, stone floored shelter located to the south-east (right of frame)



General photo of twin shelter at S1MC 474 (AHIMS ID#36-3-3785), facing east. Stone artefacts present at front of shelter



Plate 15: S1MC474(AHIMS ID#36-3-3785) – volcanic stone core and quartz flake



Plate 16: S1MC474(AHIMS ID#36-3-3785) - chert utilised tool dorsal surface

S1MC475 (AHIMS ID#36-3-3786), Shelter with Grinding Grooves, Artefacts and PAD - Moderate

S1MC475 (AHIMS ID#36-3-3786) comprises twin shelters, one with a grinding groove and the other with a stone artefact and PAD. The representatives of the Registered Parties noted that the gully, drainage line, shelters would have been a good place for families to live, sit and work stone. The setting of this site was noted as being pleasant by the representatives of the Registered Aboriginal Parties during the site inspection. This site type and its features are uncommon within MCC and the local region. S1MC475 has scientific value as its sandy deposits and artefact assemblage may be datable through OSL/TL and provide information regarding the chronology of Aboriginal use of the UG4 area, particularly in respect to raw material selection. The sites close proximity to rockshelter sites, connected by the drainage line which in turn flows through to Bora Creek, provide an opportunity to explore connections and relationships between artefacts, sites and landscape use, including S1MC474 and S1MC478. The site is considered to have moderate research value.





Plate 17: Location of Grinding Groove relative to Shelter, site S1MC 475(AHIMS ID#36-3-3786), facing north-east



Plate 18: Grinding Groove at creeks edge at S1MC 475(AHIMS ID#36-3-3786)



Plate 19: General photo of site S1MC 475(AHIMS ID#36-3-3786), facing north-west towards overhang containing artefact and PAD



Plate 20: Chalcedony complete flake at shelter(north) at S1MC475(AHIMS ID#36-3-3786)

S1MC478 (AHIMS ID#36-3-3796), Artefacts, Moderate scientific significance

S1MC478 is an open artefact scatter located 70 m north-east, upstream, of S1MC475 along Bora Creek and 270 m south-west of S1MC479. Four artefacts were identified in patches of exposure along the sloped, sandy quartz creek banks, including a sandstone chopper tool with stepped retouched, a large tuff flake and two quartz complete flakes. While open artefact scatters are the most common and well represented site type in the region, the chopper/mulitpurpose tool is a relatively uncommon artefact class in the Moolarben assemblage. Archaeological deposits and further surface stone artefacts may be present along the creek banks. Bora Creek and its tributaries provide possible pathways between S1MC474, S1MC475, other recorded Aboriginal Heritage sites in the Bora Creek area and the cliff and rockshelter complex associated with S1MC289-296. The site is considered to have moderate research value because it contains an uncommon class of artefact and offers the opportunity to explore connectivity in the landscape between other Aboriginal Heritage sites through stone artefact analysis. Where dateable samples are recovered, the site has the potential to provide information regarding the chronology of Wiradjuri land use in the area. The site is therefore considered to have *moderate* scientific significance.







Plate 21: S1MC478 (AHIMS ID#36-3-3796), facing south. The drainage line flows towards S1MC475

Plate 22: S1MC478 (AHIMS ID#36-3-3796) - sandstone chopper tool, tuff flake and quartz flakes

S1MC491 (AHIMS ID#36-3-3792), Shelter with PAD -Moderate scientific significance

S1MC491 is a Shelter with PAD. The site type and its features are common in the local region. The site condition is good. The scale and depth of deposit at this location is such that where Aboriginal objects and archaeological deposit are identified, they consist of sandy deposits >40 cm and artefact assemblage may be datable through OSL/TL and provide information regarding the chronology of Aboriginal use of the UG4 area. The site's close proximity to rockshelter sites, connected by the drainage line which in turn flows through to Bora Creek, provide an opportunity to explore connections and relationships between artefacts, sites, such as S1MC474, S1MC475 and S1MC478 and landscape use



Plate 23: S1MC491 (AHIMS ID#36-3-3792), facing north-east

S1MC494 (AHIMS ID#36-3-3793), Shelter with Artefacts and PAD – Moderate scientific significance

S1MC494 (AHIMS ID#36-3-3793) located at the base of a ridge, is positioned with a creek to the north and an actively running drainage line to the west. Shelters with Artefacts (with/without PAD) are uncommon in the local area, representing 6% of the sites recorded across MCO, Ulan and Wilpinjong. A Potential Archaeological Deposit consists of a sandy deposit, approximately > 50cm in depth at the dripline. A small overhang is located immediately east of the primary deposit and contains an artefact scatter. The site is considered to have moderate research value as further investigation may increase the visibility. Where further Aboriginal objects are present, due to the potential depth and sandy nature of the deposit there is the potential that dating samples may be obtained to inform a chronology of the local area and may contribute to an understanding of Aboriginal life and use of shelter resources through a comparative analysis of stone artefacts across the local area.





Plate 24: S1MC494, overhang containing stone artefacts, primary deposit and overhang is to the west (right of this frame)



Plate 25: S1MC494 Shelter with Artefacts and PAD, stone artefacts were identified to the east (left of this frame)

Table 8: Summary of scientific (archaeological) significance for Aboriginal Heritage sites

AHIMS	Site Name	Site Type	Scientific significance rating
36-3-1071	S1MC256	Shelter with Artefacts	Low
36-3-1072	S1MC257	Artefacts	Low
36-3-1073	S1MC258	Artefacts	Low
36-3-1074	S1MC259	Artefacts (Isolated Find)	Low
36-3-1075	S1MC260	Artefacts (Isolated Find)	Low
36-3-1076	S1MC261	Shelter with Artefacts	Low
36-3-1077	S1MC262	Artefacts (Isolated Find)	Low
36-3-1086	S1MC271	Shelter with Artefacts	Moderate
36-3-1088	S1MC273	Artefacts (Isolated Find)	Low
36-3-0042	S1MC280; Ulan Creek 2	Shelter with Art, Artefacts and Grinding Grooves	High
36-3-1104	S1MC290	Shelter with Artefacts	Low
36-3-1105	S1MC291	Artefacts (Isolated Find)	Low
36-3-1108	S1MC294	Shelter with Artefacts	Low
36-3-1415	S1MC321 (NB9)	Artefacts (Isolated Find)	Low
36-3-1416	S1MC322 (NB10)	Artefacts and PAD	Moderate
36-3-3304	S1MC356b	Artefacts (Isolated Find)	Low
36-3-3305	S1MC358b	Shelter with PAD	Low
36-3-3799	S1MC464	Artefacts	Moderate
36-3-3800	S1MC465	Artefacts and PAD	Moderate
36-3-3804	S1MC466*	Shelter with Artefacts and PAD	Moderate
36-3-3801	S1MC468	Shelter with Artefacts and PAD	Low
36-3-3802	S1MC471	Shelter with PAD	Low
36-3-3803	S1MC472	Shelter with Artefacts and PAD	Low
36-3-3798	S1MC473	Shelter with PAD	Low
36-3-3785	S1MC474	Shelter with Artefact and PAD	Moderate
36-3-3786	S1MC475	Shelter with Grinding Grooves, Artefacts and PAD	Moderate
36-3-3796	S1MC478	Artefacts	Moderate
36-3-3787	S1MC479	Artefacts and PAD	Low



AHIMS	Site Name	Site Type	Scientific significance rating
Pending	S1MC483	Shelter with PAD	Low
36-3-3788	S1MC484	Shelter with Artefacts	Low
36-3-3795	S1MC485	Shelter with PAD	Low
36-3-3789	S1MC486	Shelter with PAD	Low
36-3-3794	S1MC487	Shelter	Low
36-3-3790	S1MC488	Shelter with Artefacts and PAD	Low
36-3-3791	S1MC490	Shelter with PAD	Low
36-3-3792	S1MC491	Shelter with PAD	Moderate
36-3-3793	S1MC494	Shelter with Artefacts and PAD	Moderate

^{*} S1MC466 The shelter is located outside of the Study Area for Longwalls 401-408. The extent of the site is within the Study Area, however it is unlikely that the open artefact scatters or isolated finds associated with PAD themselves would be impacted by mine subsidence (MSEC 2021)

6.2.1 Summary of significance

Registered Aboriginal Parties have previously noted the following for UG4:

- All Aboriginal Heritage sites have high cultural value
- The presence of flora and fauna species with known traditional uses has cultural value
- The area along the Goulburn River known as "The Drip" is considered to have high cultural value as the sites in this area represent easily identified material remains and the area is ceremonially important (Hamm, 2006). During the Aboriginal Cultural Heritage Assessment for the Stage 1 project, it was noted that sites, objects and known places of cultural significance (Hands on the Rock, the Drip) within Wiradjuri country are linked together (Hamm 2006a: 82).

The Registered Aboriginal Parties who participated in surveys of UG4 noted that the landscape, with its cliff lines, slopes, plants, animals, creeks and shelters had aesthetic values to them.

No historic values were noted

The recorded Aboriginal Heritage sites provide material evidence of Wiradjuri people's use of shelters and overhangs within most cliff lines and along moderate and steep slopes within the UG4 area, as well as the sandy soils along creeks and drainage lines for a range of utilitarian and artistic activities. One Aboriginal Heritage site has identified high scientific values, eight have moderate scientific values and 28 have low scientific values.



7. The proposed activity and impact assessment

7.1 Previous impact assessment

The current Stage 1 approval was supported by an Aboriginal Cultural Heritage Assessment report (Hamm 2006a and Hamm 2006b) and a Mine Subsidence Impact Assessment for the Proposed Longwall Panels LWs 1 to 14, No. 4 Underground Area Technical Report (Strata Engineering 2006, 2006b). The expected impacts on the Aboriginal Heritage sites and sandstone overhangs with no visible cultural material were assessed by Strata Engineering (2006), based on the following key parameters and reference to ACARP, 2002 and Shepherd and Sefton, 2001:

- The expected magnitudes of subsidence, tilt and strain (tensile or compressive).
- The length of overhang and degree of weathering impact (in the case of a rock shelter), as rated in ACARP, 2002 for cliff line instability.
- The orientation of the overhang or cliff face with respect to the principal strain direction.
- The presence of favourably orientated (i.e. strain relieving) joints and bedding partings (for the case of axe grinding grooves).
- The degree of weathering impact prior to mining.

The proposed extraction of LW401-408 was considered to have the potential to harm the Aboriginal Heritage sites in the Subject Area through subsidence induced changes to the ground surface. These changes were considered to include:

- Opening of cracks at the ground surface in soil
- Buckling and deformation of soils at the ground surface
- Slumping or mass movement of soil and rocks on steep slopes
- Cracking of rock formations
- Rock fall

A damage likelihood assessment was undertaken using a ranking system developed by Strata Engineering 2006. Based on the outcomes of the assessment of the cliffs, it was assessed that the rock shelters within the limits of extraction had a moderate to high likelihood of damage. Any shelters outside of the extraction limits would have low to very low damage likelihood.

Because the open artefact sites and isolated finds occur in open contexts, it was considered unlikely they would be impacted or harmed by changes at the ground surface due to mine subsidence. However, it is possible that sites may be harmed by any local remediation works to any subsidence effected areas.

7.2 Subsidence impact assessment

MCO propose to mine sections of the Ulan Seam using the longwall method of extraction. The longwalls will have a void width of 260 m and chain pillar width of 35 m (solid). The average longwall face extraction height is 3.0m.

The layout of longwalls is presented in Figure 2. Longwall lengths based on the Extraction Plan Layout are slightly shorter than those based on the Approved Layout. The lengths have been shortened from 10 m (LW401) to 85 m (LW405). With the exception of the shortened lengths, the longwall geometry for the Extraction Plan Layout is the same as that for the Approved Layout.



Mine Subsidence Engineering Consultants (MSEC) have prepared a subsidence report to support the Extraction Plan for Longwalls 401 to 408 (MSEC 2021). The predictions and impact assessments provided in this report have been taken from MSEC (2021).

A comparison of the maximum predicted subsidence parameters resulting from the extraction of Longwalls 401 to 408, based on the Extraction Plan Layout, with those based on the Approved Layout with a 3 m cutting height is provided in Table 9. The values are the maxima anywhere above the longwall layouts (MSEC 2021).

Table 9: Comparison of Maximum Predicted Conventional Subsidence Parameters based on the Approved Layout and the Extraction Plan Layout (taken from Table 4.3 in MSEC 2021)

Layout	Maximum Predicted Total Conventional Subsidence (mm)	Maximum Predicted Total Conventional Tilt (mm/m)	Maximum Predicted Total Conventional Hogging Curvature (km-1)	Maximum Predicted Total Conventional Sagging Curvature (km-1)
Stage 1 EA Preferred Project Report (Strata Engineering 2006b)	2440	96	> 3	> 3
Approved Layout	1900	60	>3	>3
Extraction Plan Layout	1900	60	> 3	> 3

It can be seen from the above table, that the maximum predicted total subsidence parameters based on the Approved Layout are the same as or less than the maximum predicted total subsidence parameters for the Stage 1 EA project approval (2006b). Whilst the specific values of the maximum curvatures are not shown, due to these representing the localised irregular movements rather than the macro (i.e. overall) movements, these parameters do not change (MSEC 2021).

Rock shelters and overhangs in the Study Area and above the extracted longwalls are predicted to be subject to similar impacts as described for minor cliffs in Section 5.6 of the subsidence report (i.e. potential for fracturing of sandstone and subsequent rockfalls) (MSEC 2021).

Open sites containing artefact scatters and isolated finds can potentially be affected by cracking of the surface soils as a result of mine subsidence movements. It is unlikely that the scattered artefacts or isolated finds themselves would be impacted by surface cracking (MSEC 2021).

Whilst it is unlikely that the scattered artefacts or isolated finds themselves would be impacted by mine subsidence, it is possible that, if remediation works to the surface areas around the Aboriginal heritage sites was required after mining, these works could potentially impact on the Aboriginal heritage sites. A discussion on surface cracking resulting from the extraction of Longwalls 401 to 408 is provided in Section 4.8 of MSEC (2021).

MSEC (2021) has calculated the potential subsidence impacts at each of the Aboriginal Heritage sites. The predictions have been provided based on the Extraction Plan Layout, as well as for the Approved Layout (LW1 to 8) for comparison.



A small number of sites will experience a change in the predicted subsidence parameters.

- \$1MC258, an Artefact Scatter, would experience a decrease in the predicted sagging curvature
- S1MC294, a Shelter with Artefacts and S1MC479, an Artefact Scatter with PAD, would experience an increase in the predicted maximum subsidence, tilt and hogging curvature when compared with the predicted subsidence impacts from the approved layout.

The changes to predicted subsidence parameters are within the maximum predicted subsidence parameters of the Approved layout.

7.2.1 Performance measures

Schedule 3 of the Stage 1 Project Approval (05_0117) provides a number of subsidence impact performance measures where relevant for Aboriginal heritage and historic heritage sites:

- The Drip and Corner Gorge
- Aboriginal heritage sites 264, 282, 283, 286 and 287: Reduce the likelihood of subsidence damage to low
- S1MC280: Reduce the likelihood of subsidence damage to moderate

MSEC (2021: 29) notes that at a distance of 2.2 km or more, impacts to The Drip and Corner Gorge due to the extraction of Longwalls 401 to 408 are considered to be unlikely to occur.

S1MC264, S1MC282, S1MC283, S1MC286 and S1MC287 are located to the north of the Subject Area and are unlikely to experience impacts due to the extraction of LW401 to LW408

The locations of LW402 and LW403 were relocated so that S1MC280 was located above a pillar to reduce the likelihood of subsidence damage to moderate. The following assessment has been made by MSEC (2021: 50):

The predicted total vertical subsidence at S1MC280 is 150 mm and total tilt is 4.0 mm/m (i.e. 0.4 %, or 1 in 250). The site is unlikely to be impacted by this magnitude of tilt. The site will experience hogging curvature due to the extraction of LW402 and LW403. The maximum predicted total hogging curvature during or after the extraction of the longwalls is 0.25 km-1, which equates to a radius of curvature of 5 km. The site is located in a net tensile zone. The predicted tensile strain based on 10 times hogging curvature is 2 mm/m. Tensile strains of greater than approximately 0.5 mm/m are considered to be sufficient to result in tensile cracking of sandstone. The rock shelter is an isolated site within a small area of steep slopes at a topographical high point. The risk of subsidence impacts to S1MC280 is low to moderate consistent with the approved impacts, and includes tensile cracks and instabilities. Large scale failure of the rock shelter is not expected to occur and the likelihood of tensile cracks coinciding with the location of the grinding grooves and art is considered to be low.



8. Management, mitigation measures and recommendations

8.1 Management framework

A framework for the management of Aboriginal Heritage sites within the approved Moolarben Coal Complex has been developed as part of the Moolarben Heritage Management Plan (MCO 2020) based on sites assessed significance, site type and the nature of proposed impacts.

This management framework provides a robust system for managing subsidence impacts within LW401-408. Table 10 provides a summary of the management framework for each site in LW 401 -408.

8.1.1 Ground disturbance and permit process

In the event that any surface disturbance works are required (e.g. in relation to subsidence remediation activities), MCO should apply the ground disturbance permit process outlined in the currently approved Moolarben Coal Complex Heritage Management Plan.

8.1.2 Monitoring of Aboriginal Heritage sites

8.1.2.1 Monitoring – sites for inclusion in the subsidence monitoring program

Section 5.9.1 of the Heritage Management Plan states that:

Monitoring of potential subsidence impacts will be undertaken for a number of rock shelter and open grinding groove sites (unless previously salvaged), in order to identify and document whether any subsidence impacts have arisen from mining. Monitoring of the above sites will involve the following:

- MCO will engage an appropriately qualified expert to monitor the Aboriginal archaeological sites
 described as requiring monitoring in Appendix D. This may include the establishment of a percentage
 estimate of the likelihood of subsidence occurring in sensitive areas.
- Where insufficient pre-existing information is available for any of the specific Aboriginal archaeological sites to permit comparison with the condition post-mining, more detailed recording will occur prior to undermining
- Monitoring will involve inspecting and recording the condition of these specific Aboriginal archaeological sites within three to six months after undermining has occurred. Each inspection will involve recording of data on environmental conditions, pre-existing human and natural impacts, heritage evidence present and any identified changes to these environmental and heritage conditions compared with previous inspections. The potential cause (subsidence or other impacts) of changes to the condition of individual sites will be assessed.
- Monitoring will be focussed on the features of the site that make it significant (e.g. grooves, art, artefacts and/or PAD).
- A report documenting the results of monitoring will be prepared that details the methodology of the inspections, conditions of the environment and Aboriginal heritage evidence at the relevant sites, comparisons with previously reported conditions at each site, identification of any natural and/or human impacts during the intervening period, identification of any implications for the ongoing management and protection of Aboriginal heritage evidence at the Moolarben Coal Complex, and documentation of the actual impacts of operations on the Aboriginal archaeological sites.
- Copies of this report will be distributed to the RAPs, Heritage NSW and the DPIE and a summary included in the Annual Review.

Sites recommended for monitoring of subsidence impacts at LW 401 – 408 are outlined in Table 10.



8.1.2.2 Baseline recording

In line with the Moolarben Heritage Management Plan (MCO 2020):

Where insufficient pre-existing information is available for any of the specific Aboriginal archaeological sites to permit comparison with the condition post-mining, more detailed recording will occur prior to undermining

Sufficient baseline recording has been completed for:

- S1MC280; Ulan Creek 2 (AHIMS ID#36-3-0042)
- S1MC358b (AHIMS ID#36-3-3305)

8.1.3 Previously unrecorded Aboriginal Heritage sites

Section 5.10 of the Heritage Management Plan describes protocols for the management for previously unrecorded Aboriginal archaeological sites. It says:

5.10.5: If the site is determined to be of 'high scientific significance' by the qualified archaeologist, proposed management actions will be discussed with the RAPs. Following these discussions, management actions will be implemented (e.g. salvage, excavation, subsidence monitoring and blast vibration monitoring) in accordance with the procedures outlined in this HMP appropriate for the type of site.

5.10.6: If the site is determined to be of 'low or moderate scientific significance', the qualified archaeologist will propose appropriate management of the newly identified site in accordance with the procedures outlined in this HMP, at which time a salvage team will be organised. MCO may utilise a salvage team that is already onsite to complete the salvage works depending on the priority of the work area in relation to the construction program.

8.1.4 Surface Collection and Excavation

The Heritage Management Plan requires that sites be managed via surface collection and test excavation. Should test excavation result in the site being determined to be of high scientific significance then salvage excavations should follow.

Individual site recommendations for surface collection and excavation are presented in Table 12.

The Heritage Management Plan describes the process as follows:

Aboriginal archaeological sites that are considered to hold research potential and are scheduled to be impacted will undergo a two-phase program of archaeological excavation. This program will include an initial exploratory phase followed, when warranted, by a more targeted investigation of the site's research potential as follows:

- 1. initial subsurface testing using one or more linear transects of hand excavated, regularly-spaced shovel test pits (Section 5.6.1); and
- 2. controlled salvage excavation of areas with high research potential as identified through Phase 1 (the initial subsurface testing) (Section 5.6.2).

If the initial program of shovel test pits determines that the site does not hold high scientific significance in accordance with the Burra Charter (Australia ICOMOS 1999) and the Guide to Investigating, Assessing and Reporting on Aboriginal Cultural Heritage in NSW (OEH, 2011), then the second phase of investigation (i.e. open area excavation) will not be undertaken. For instance, if initial subsurface testing revealed evidence of poor spatial integrity at the site (e.g. ground disturbance, sheet erosion) or few subsurface artefacts, there will remain little value in a more detailed scientific investigation of the site through controlled salvage excavation.



Initial Subsurface Testing

The objective of the initial phase of the archaeological excavation program is to determine the nature, extent and composition of each site. Data collected during this phase will be used to inform the need for a further controlled salvage excavation phase (where required), which is designed to target in situ concentrations of sub-surface cultural deposits.

Following the initial subsurface testing (shovel test pits), any sites that reveal poor spatial integrity, significant ground disturbance, shallow soil profiles and/or few subsurface cultural material, will not be subject to further subsurface investigation (i.e. the second phase of more detailed investigation and controlled salvage excavation will not occur).

Initial subsurface testing will be undertaken as follows:

- One or more transects of shovel test pits spaced no more than 20 m apart will be excavated along the length and/or width of the site (as determined from surface expression of artefacts). Areas of grossly modified terrain (e.g. dams) will be excluded from the sampling process.
- Approximately 0.5 m x 0.5 m (0.25 square metres $[m^2]$) test pits will be dug by hand (shovel) at each designated shovel test pit point (approximately 20 m apart along the length of the transect).
- For the initial subsurface testing, all excavated material will be sieved through 5 millimetre (mm) aperture screens.
- The number of transects and shovel test pits may be reduced depending on the nature and scale of the site being assessed, subject to advice from a suitably qualified and experienced archaeologist and in consultation with the attending RAPs.
- The spacing of transects and shovel test pits may be reduced depending on the nature and scale of the site being assessed, subject to advice from a suitably qualified and experienced archaeologist and in consultation with the attending RAPs. For example, when undertaking test pits within a rock shelter, testing will be undertaken in closer proximity.

Controlled Salvage Excavation

Where controlled salvage excavation is determined to be warranted in consultation with a suitably qualified and experienced archaeologist and the attending RAPs, the following process will be generally implemented at a level appropriate to the extent and nature of the site:

- Controlled salvage excavation will be undertaken by a suitably qualified archaeologist(s), with assistance provided by the RAPs.
- All excavation will be carried out manually using trowels, shovels and mattocks (where appropriate).
- Open area excavation will proceed in 1 m² units.
- All excavation units (i.e. shovel test pits and open area 1 x 1 m2 squares) will be assigned an alphanumeric identifier.
- The first excavation unit will be excavated and documented in 5 cm spits at each area either PAD or site being investigated. Based on the evidence of the first excavation unit, 10 cm spits or sediment profile/stratigraphic excavation (whichever is smaller) may then be implemented.
- Excavation will cease at culturally sterile units or bedrock in all instances the identification of sterile stratigraphic units will draw upon a geomorphological understanding of the wider Moolarben Coal Complex.



- Photographic and/or scale-drawn records of exposed soil profiles in open area excavations will be made.
- If specific archaeological features (e.g. hearths) are identified, the entire feature will be excavated and recorded prior to the continuation of excavation. Features will be photographed and scale plans drawn.

8.2 Site Specific Management Measures and summary of management requirements

Table 10 includes a summary of the management requirements and recommendation for specific sites in UG4 LW401-408 below.

In addition to the management and mitigation measures above, it is recommended that detailed archival recording occur for the art and grinding groove components of S1MC280 and S1MC475 prior to extraction, utilising tools such as 3D scanning, photogrammetry and photography. Additional analysis through usewear and residue analysis should be undertaken on grinding grooves at S1MC280 and consideration should also be given to the geochemical analysis of art pigments where supported by the RAPs prior to extraction. This information will provide further detail to baseline recording and act as a mitigation measure should harm occur to the features.



Table 10. Summary of management requirements for Aboriginal Heritage sites UG4 LW401-408

AHIMS	Site Name	Site Type	Scientific Significance	Management Requirements
36-3-1071	S1MC256	Shelter with Artefacts	Low	Complete baseline recording prior to extraction. Where impacts are deemed likely to occur, undertake surface collection (Section 5.5)
36-3-1072	S1MC257	Artefacts	Low	Ground disturbance permit process
36-3-1073	S1MC258	Artefacts	Low	Ground disturbance permit process
36-3-1074	S1MC259	Artefacts (Isolated Find)	Low	Ground disturbance permit process
36-3-1075	S1MC260	Artefacts (Isolated Find)	Low	Ground disturbance permit process
36-3-1076	S1MC261	Shelter with Artefacts	Low	Complete baseline recording prior to extraction. Where impacts are deemed likely to occur, undertake surface collection (Section 5.5 of the HMP)
36-3-1077	S1MC262	Artefacts (Isolated Find)	Low	Ground disturbance permit process
36-3-1086	S1MC271	Shelter with Artefacts	Moderate	Complete baseline recording prior to extraction. Where impacts are deemed likely to occur, undertake surface collection (Section 5.5)
36-3-1088	S1MC273	Artefacts (Isolated Find)	Low	Ground disturbance permit process
36-3-0042	S1MC280; Ulan Creek 2	Shelter with Art, Artefacts and Grinding Grooves	High	A baseline recording has been completed for the site. Undertake detailed recording of art (Section 5.5.2 of the HMP). It is recommended this included detailed photography and photogrammetry. Consideration should be given to the geochemical analysis of art pigments where supported by the RAPs. Where impacts are deemed likely to occur, undertake surface collection (Section 5.5) and, if required, archaeological excavation (Section 5.6) prior to extraction Undertake a detailed archival recording of grinding grooves through means such as photography, photogrammetry, and 3D scanning prior to extraction. Usewear and residue analysis of grinding surfaces should be undertaken prior to impact.
36-3-1104	S1MC290	Shelter with Artefacts	Low	Complete baseline recording prior to extraction. Where impacts are deemed likely to occur, undertake surface collection prior to extraction (Section 5.5)
36-3-1105	S1MC291	Artefacts (Isolated Find)	Low	Ground disturbance permit process
36-3-1108	S1MC294	Shelter with Artefacts	Low	Complete baseline recording prior to extraction. Where impacts are deemed likely to occur, undertake surface collection prior to extraction (Section 5.5)
	C4N4C224 (NIDO)	Artofacts (Isolated Find)	Low	Ground disturbance permit process
36-3-1415	S1MC321 (NB9)	Artefacts (Isolated Find)	LOW	Ground disturbance permit process



36-3-3304		Site Type	Scientific Significance	Management Requirements
	S1MC356b	Artefacts (Isolated Find)	Low	Ground disturbance permit process
36-3-3305	S1MC358b	Shelter with PAD	Low	Baseline recording has been completed for this site. Where impacts are deemed likely to occur, undertake surface collection prior to extraction (Section 5.5)
36-3-3799	S1MC464	Artefacts	Moderate	Ground disturbance permit process
36-3-3800	S1MC465	Artefacts and PAD	Moderate	Ground disturbance permit process
36-3-3804	S1MC466*	Shelter with Artefacts and PAD	Moderate	Complete baseline recording prior to extraction. Where impacts are deemed likely to occur, undertake surface collection (Section 5.5)
36-3-3801	S1MC468	Shelter with Artefacts and PAD	Low	Complete baseline recording prior to extraction. Where impacts are deemed likely to occur, undertake surface collection (Section 5.5)
36-3-3802	S1MC471	Shelter with PAD	Low	Unmitigated impact
36-3-3803	S1MC472	Shelter with Artefacts and PAD	Low	Where impacts are deemed likely to occur, undertake surface collection prior to extraction (Section 5.5)
36-3-3798	S1MC473	Shelter with PAD	Low	Unmitigated impact
36-3-3785	S1MC474	Shelter with Artefacts and PAD	Moderate	Complete baseline recording prior to extraction. Where impacts are deemed likely to occur, undertake surface collection (Section 5.5) and, if required, archaeological excavation (Section 5.6) prior to extraction
36-3-3786	S1MC475	Shelter with Grinding Grooves, Artefact and PAD	Moderate	Complete baseline recording prior to extraction. Where impacts are deemed likely to occur, undertake surface collection (Section 5.5) and, if required, archaeological excavation (Section 5.6) prior to extraction. Where impacts are likely to the grinding groove, archival recording through means such as photography, photogrammetry or 3D scanning should be undertaken prior to extraction.
36-3-3796	S1MC478	Artefacts	Moderate	Ground disturbance permit process
36-3-3787	S1MC479	Artefacts and PAD	Low	Ground disturbance permit process
Pending	S1MC483	Shelter with PAD	Low	Unmitigated impact
36-3-3788	S1MC484	Shelter with Artefacts	Low	Where impacts are deemed likely to occur, undertake surface collection (Section 5.5)
36-3-3795	S1MC485	Shelter with PAD	Low	Unmitigated impact
36-3-3789	S1MC486	Shelter with PAD	Low	Unmitigated impact
36-3-3794	S1MC487	Shelter	Low	Unmitigated impact
36-3-3790	S1MC488	Shelter with Artefacts and PAD	Low	Where impacts are deemed likely to occur, undertake surface collection (Section 5.5)
36-3-3791	S1MC490	Shelter with PAD	Low	Unmitigated impact



AHIMS	Site Name	Site Type	Scientific Significance	Management Requirements
36-3-3792	S1MC491	Shelter with PAD	Moderate	Complete baseline recording prior to extraction. Where impacts are deemed likely to occur, undertake surface collection (Section 5.5) and, if required, archaeological excavation (Section 5.6) prior to extraction
36-3-3793	S1MC494	Shelter with Artefacts and PAD	Moderate	Complete baseline recording prior to extraction. Where impacts are deemed likely to occur, undertake surface collection (Section 5.5) and, if required, archaeological excavation (Section 5.6) prior to extraction

^{*} S1MC466 The shelter is located outside of the Study Area for Longwalls 401-408. The extent of the site is within the Study Area, however it is unlikely that the open artefact scatters and PAD themselves would be impacted by mine subsidence (MSEC 2021)



9. References

AECOM 2011. Archaeological Collection & Excavation: Northern Borefield, Moolarben Coal Operations, Ulan, NSW. Unpublished report prepared for Moolarben Coal.

AECOM 2014. Aboriginal archaeological due diligence assessment for Underground 4 (UG4) south drilling works. Unpublished

Australia ICOMOS 2013. The Burra Charter: The Australian ICOMOS Charter for Places of Cultural Significance 2013. Australia ICOMOS.

DECCW 2010. Code of Practice for Archaeological Investigation of Aboriginal Objects in New South Wales. New South Wales Department of Environment, Climate Change and Water, Sydney.

Doelman, T. 2018. Artefact Analysis of Moolarben Coal Mine – Stage 3 Salvage Lithic Analysis, Moolarben Coal Project Stage 2, Open Cut 4 – Additional Aboriginal heritage Survey and Salvage Appendix 1 Artefact Analysis Report Stage 3.

Hamm, G. 2006a. Moolarben Coal Project - Aboriginal Cultural Heritage Assessment Report. Report to Moolarben Coal Mines Pty Ltd.

Hamm, G. 2006b. Response to issues raised in respect of the Moolarben Coal Project Aboriginal Cultural Heritage Assessment Report. Unpublished report prepared for Moolarben Coal Operations

Kuskie, P. 2009. Ulan Coal Continued Operations: Aboriginal Heritage Assessment Volumes A and B. Unpublished report prepared for Umwelt Australia on behalf of Ulan Coal Mines.

Kuskie, P. 2018. Ulan Coal Mines Limited, Central Tablelands of New South Wales: Modification 4 - Aboriginal Cultural Heritage Assessment. Unpublished report prepared for Ulan Coal Mines.

MCO 2010. Response to Submissions Section 75W Modification Application Moolarben Coal Project – Stage 1 (05 0117 MOD 7) Northern Borefield. Report Submission to Department of Planning.

MCO 2020. Moolarben Coal Operations Heritage Management Plan.

MSEC 2021. Moolarben Project Stage 1 – Longwalls 401 to 408 Subsidence Predictions and Impact Assessments for the Natural and Built Features in Support of the Extraction Plan. Report submitted to the Department of Planning and Environment.

Murphy, B.W. & Lawrie, J.W. 1998. Soil Landscapes of the Dubbo 1:250 000 Sheet - Department of Land & Water Conservation

New South Wales. National Parks and Wildlife Service. 1997. Aboriginal Cultural Heritage: Standards and Guidelines Kit. NSW National Parks and Wildlife Service Hurstville, N.S.W.

Niche 2015. Aboriginal Cultural Heritage Assessment - Moolarben Coal Complex UG1 Optimisation Modification June 2015. Unpublished report prepared for Moolarben Coal.

Niche 2016. Moolarben UG4 Exploration Boreholes – Aboriginal Objects Due Diligence Assessment.

Niche 2019a. Aboriginal Cultural Heritage Assessment Report Moolarben Coal Operations UG4 Ancillary Works Modification, Ulan NSW.



Niche 2019b. Addendum to Aboriginal Cultural Heritage Assessment Moolarben Coal Operations UG4 Ancillary Works Modification Ulan NSW.

Niche 2021. Archaeological Report UG4 Additional Survey, Moolarben, NSW.

Office of Environment and Heritage 2011. Guide to investigating, assessing and reporting on Aboriginal Cultural heritage in NSW: Part 6 National Parks and Wildlife Act 1974, Office of Environment and Heritage, Sydney South, N.S.W.

Strata Engineering 2006. Mine Subsidence Impact Assessment for the Proposed Longwall Panels LWs 1 to 14, No. 4 Underground Area, Moolarben Coal Project. Report to Moolarben Coal Mines Pty Ltd.

Strata Engineering 2006b. Preferred Project Report for the Proposed Longwalls 1 to 14 in the No. 4 Underground Area, Moolarben (Stage 1), Report no. 06-002-WHT/1, 1st December 2006, Moolarben Coal Project Response to Submissions Appendix A8 Subsidence Response



Annex 1. AHIMS Search Results

Moolarben Coal UG4 LW401-408 Extraction Plan



Your Ref/PO Number: 6075 Bottom Section

Client Service ID: 569300

GOVERNMENT		Enterior C Scar on	site iist repert							-	
<u>iteID</u>	<u>SiteName</u>		<u>Datum</u>	Zone	Easting	Northing	Context	Site Status	<u>SiteFeatures</u>	<u>SiteTypes</u>	Reports
-3-3027	S2MC 347		GDA	55	762025	6424710	Closed site	Valid	Artefact : -, Potential		
									Archaeological		
									Deposit (PAD): -		
	<u>Contact</u>		<u>Recorders</u>	Nich	ie Environme	ent and Heritag	ge,Ms.Clare Anderso		<u>Permits</u>		
-3-3028	S2MC 348		GDA	55	762027	6424745	Closed site	Valid	Potential		
									Archaeological		
									Deposit (PAD) : -		
	<u>Contact</u>		<u>Recorders</u>	Nich	ie Environmo	ent and Heritag	ge,Ms.Clare Anders		<u>Permits</u>		
3-3029	S2MC 349		GDA	55	761992	6424821	Closed site	Valid	Potential		
									Archaeological		
									Deposit (PAD) : -		
	<u>Contact</u>		<u>Recorders</u>				ge,Ms.Clare Anders		<u>Permits</u>		
-3-3030	S2MC 350		GDA	55	762036	6424934	Closed site	Valid	Potential		
									Archaeological		
									Deposit (PAD) : -		
	<u>Contact</u>		<u>Recorders</u>	Nich	ie Environmo	ent and Heritag	ge,Ms.Clare Anderso		<u>Permits</u>		
-3-3031	S2MC 351		GDA	55	762001	6424823	Closed site	Valid	Artefact : -, Potential		
									Archaeological		
									Deposit (PAD) : -		
	<u>Contact</u>		Recorders	Nich	ie Environm		ge,Ms.Clare Anders		<u>Permits</u>		
-3-3586	S2MC435		GDA	55	763208	6424230	Closed site	Valid	Artefact : -, Potential		
									Archaeological		
									Deposit (PAD) : -		
	<u>Contact</u>		<u>Recorders</u>				ge,Mr.Jamie Reeves		<u>Permits</u>		
-3-3587	S2MC434		GDA	55	763234	6424245	Closed site	Valid	Artefact : -, Potential		
									Archaeological		
									Deposit (PAD) : -		
	<u>Contact</u>		Recorders				ge,Mr.Jamie Reeves		<u>Permits</u>		
-3-3585	S2MC433		GDA	55	763331	6424253	Closed site	Valid	Potential		
									Archaeological		
									Deposit (PAD) : -		
	<u>Contact</u>		<u>Recorders</u>			_	ge,Mr.Jamie Reeves		<u>Permits</u>		
-3-1041	S1MC 225		AGD	55	761752	6425887	Open site	Valid	Artefact : 1		
	Contact		Recorders	Mr.C	Giles (dup ID	#12832) Hamn	n		<u>Permits</u>	3439	
-3-1042	S1MC226		AGD	55	761726	6426232	Open site	Valid	Artefact : 1		
	<u>Contact</u>		Recorders	Mr	iles (dun ID	#12832) Hamn	-		<u>Permits</u>	3439	
	Contact		AGD		761825	6426206	Open site	Valid	Artefact : 1	3137	
2.1042	\$1MC227						ODEH SILE	valiu	AI teldet : 1		
3-1043	S1MC227						-				
	S1MC227 Contact S1MC228		Recorders AGD	Mr.C		#12832) Hamn 6426370	-	Valid	Permits Artefact: 1	3439	

Report generated by AHIMS Web Service on 18/02/2021 for Kosta Contos for the following area at Datum: GDA, Zone: 55, Eastings: 761800 - 763800, Northings: 6424000 - 6428000 with a Buffer of 0 meters. Additional Info: Due Diligence and site cards. Number of Aboriginal sites and Aboriginal objects found is 73



AHIMS Web Services (AWS)

Extensive search - Site list report

Your Ref/PO Number: 6075 Bottom Section

Client Service ID: 569300

<u>SiteID</u>	SiteName	<u>Datum</u>	Zone	Easting	Northing	Context	Site Status	SiteFeature	es	<u>SiteTypes</u>	Reports
	Contact	Recorders	Mr.Gi	les (dup ID#	12832) Hamn	n			Permits	3439	
36-3-1045	S1MC229	AGD	55	762430	6426375	Open site	Valid	Artefact : 1			
	Contact	Recorders	Mr.Gi	les (dup ID#	12832) Hamn	n			Permits	3439	
86-3-1047	S1MC231	AGD	55	761907	6426804	Open site	Valid	Artefact : 1			
	Contact	Recorders	Mr.Gi	les (dup ID#	12832) Hamn	n			Permits	3439	
6-3-1048	S1MC232	AGD	55	761926	6426825	Open site	Valid	Artefact : 1			
	Contact	Recorders	Mr.Gi	les (dup ID#	12832) Hamn	1			Permits	3439	
6-3-1049	S1MC233	AGD	55	761954	6426840	Open site	Valid	Artefact : 1			
	Contact	Recorders	Mr.Gi	les (dup ID#	12832) Hamn	n			<u>Permits</u>	3439	
6-3-1050	S1MC234	AGD	55	761990	6426858	Open site	Valid	Artefact : 1			
	Contact	Recorders	Mr.Gi	les (dup ID#	12832) Hamn	1			Permits	3439	
6-3-1051	S1MC235	AGD		762126	6426823		Valid	Artefact : 1			
	Contact	Recorders	Mr.Gi	les (dup ID#	12832) Hamn	1			<u>Permits</u>	3439	
6-3-1052	S1MC236	AGD		762199	6426811		Valid	Artefact : 1			
	Contact	Recorders	Mr.Gi	les (dup ID#	12832) Hamn	1			Permits Permits	3439	
6-3-1053	S1MC237	AGD		` .	6426805		Valid	Artefact : 1			
	Contact	Recorders	Mr.Gi	les (dun ID#	12832) Hamn	- 1			<u>Permits</u>	3439	
6-3-1054	S1MC238	AGD			6426803		Valid	Artefact : 1		0.103	
	Contact	Recorders	Mr.Gi	les (dun ID#	12832) Hamn	1			<u>Permits</u>	3439	
6-3-1055	S1MC239	AGD		• •	6426805		Valid	Artefact : 1		0.00	
	Contact	Recorders	Mr Gi		12832) Hamn				<u>Permits</u>	3439	
6-3-1056	S1MC240	AGD			6426802	Open site	Valid	Artefact : 1	<u>r crimits</u>	3137	
	Contact	Recorders			12832) Hamn	•			<u>Permits</u>	3439	
6-3-1057	S1MC241	AGD		• •	6426800		Valid	Artefact : 1	<u>i crimita</u>	3137	
	Contact	Recorders			12832) Hamn	•			<u>Permits</u>	3430	
6-3-1058	S1MC242	AGD			6426801		Valid	Artefact : 1	<u>r crimits</u>	3137	
0 0 1000	Contact	Recorders			12832) Hamn		, and		<u>Permits</u>	3439	
6-3-1059		AGD		762310	6424801		Valid	Artefact : 1	remits	3439	
0 0 100)						•	vana		Dormite	2420	
6-3-1060	Contact S1MC244	Recorders AGD		168 (dup 1D# 762395	12832) Hamn 6426732		Valid	Artefact : 1	<u>Permits</u>	3437	
0.3-1000						•	y anu		Dameita	2420	
6-3-1062	Contact S1MC246	Recorders AGD			12832) Hamn 6426775		Valid	Artefact : 1	<u>Permits</u>	3439	
0-3-1002						•	vallu		D	2420	
C 2 10C2	Contact	Recorders		` .	12832) Hamn		17-1: J		<u>Permits</u>	3439	
6-3-1063	S1MC247	AGD	55	761831	6426745	Open site	Valid	Artefact : 1			

Report generated by AHIMS Web Service on 18/02/2021 for Kosta Contos for the following area at Datum: GDA, Zone: 55, Eastings: 761800 - 763800, Northings: 6424000 - 6428000 with a Buffer of 0 meters. Additional Info: Due Diligence and site cards. Number of Aboriginal sites and Aboriginal objects found is 73



Your Ref/PO Number: 6075 Bottom Section

Client Service ID: 569300

<u>SiteID</u>	<u>SiteName</u>	Datum	Zone Eastin	g <u>Northing</u>	<u>Context</u>	Site Status	<u>SiteFeatures</u>		<u>SiteTypes</u>	Reports
	<u>Contact</u>	Recorders	Mr.Giles (dup	ID#12832) Han	ım		<u>Per</u>	<u>rmits</u>	3439	
6-3-1064	S1MC248	AGD	55 761863	6426758	Open site	Valid	Artefact : 1			
	<u>Contact</u>	Recorders	Mr.Giles (dup	ID#12832) Han	ım		<u>Per</u>	rmits	3439	
36-3-1065	S1MC249	AGD	55 761863		Open site	Valid	Artefact : 1			
	Contact	Recorders	Mr.Giles (dun	ID#12832) Han	ım		Pei	rmits	3439	
36-3-1066	S1MC250	AGD	55 761860		Open site	Valid	Artefact : 1			
	Contact	Recorders		ID#12832) Han	•			rmits	3439	
6-3-1067	S1MC252	AGD	55 761867		Open site	Valid	Artefact : 1	111111111111111111111111111111111111111	3137	
0 5 1007					•	vana			2420	
36-3-1068	Contact S1MC253	Recorders AGD	55 761870	ID#12832) Han	Open site	Valid	Artefact : 1	<u>rmits</u>	3439	
00-3-1000					•	valiu		_		
26.0.4000	Contact	Recorders		ID#12832) Han		** 1. 1		<u>rmits</u>	3439	
36-3-1090	S1MC275	AGD	55 761878		•	Valid	Artefact : 1			
	Contact	Recorders		ID#12832) Han				<u>rmits</u>		
36-3-1091	S1MC276	AGD	55 761877	6426917	Open site	Valid	Artefact : 1			
	<u>Contact</u>	Recorders	Mr.Giles (dup	ID#12832) Han	ım		<u>Per</u>	rmits		
36-3-1092	S1MC277	AGD	55 761862	6426931	Open site	Valid	Artefact : 1			
	<u>Contact</u>	Recorders	Mr.Giles (dup	ID#12832) Han	ım		<u>Per</u>	rmits		
36-3-1093	S1MC278	AGD	55 761688	6426940	Open site	Valid	Artefact : 1			
	<u>Contact</u>	Recorders	Mr.Giles (dup	ID#12832) Han	ım		Pei	rmits		
86-3-0822	S1MC25	AGD	55 761802		Open site	Valid	Artefact : 1			
	Contact	Recorders	Mr Giles (dun	ID#12832) Han	· nm		Pei	rmits	3439	
86-3-0823	S1MC26	AGD		6425183		Valid	Artefact : 1	<u> </u>	3137	
.00000						7 4.114		umita		
36-3-0824	Contact S1MC27	Recorders AGD	55 761828	ID#12832) Han 6425100	Open site	Valid	Artefact : 1	<u>rmits</u>		
00-3-0024					•	vanu				
06.0.1140	Contact	Recorders		ID#12832) Han		77 1:1		<u>rmits</u>		101600
36-3-1140	S1MC303	GDA	55 762029		Open site	Valid	Artefact : 1			101600
	Contact	Recorders		ID#12832) Han				<u>rmits</u>		
36-3-1141	S1MC304	GDA	55 762216	6426991	Open site	Valid	Artefact : 1			101600
	<u>Contact</u>	<u>Recorders</u>	Mr.Giles (dup	ID#12832) Han	ım		<u>Pe</u>	<u>rmits</u>		
36-3-1142	S1MC305	GDA	55 762474	6426945	Open site	Valid	Artefact : 1			101600
	<u>Contact</u>	Recorders	Mr.Giles (dup	ID#12832) Han	nm		Per	rmits		
36-3-1143	S1MC306	GDA	55 762426	6426370	Open site	Valid	Artefact : 1			101600
	Contact	Recorders	Mr.Giles (dup	ID#12832) Han	ım		Pei	rmits	3439	
			(P	- ,						

Report generated by AHIMS Web Service on 18/02/2021 for Kosta Contos for the following area at Datum :GDA, Zone : 55, Eastings : 761800 - 763800, Northings : 6424000 - 6428000 with a Buffer of 0 meters. Additional Info : Due Diligence and site cards. Number of Aboriginal sites and Aboriginal objects found is 73



Your Ref/PO Number : 6075 Bottom Section

Client Service ID: 569300

GOVERNMENT		F								
<u>iteID</u>	<u>SiteName</u>	<u>Datum</u>	<u>Zone</u>	Easting	Northing	Context	<u>Site Status</u>	<u>SiteFeatures</u>	<u>SiteTypes</u>	<u>Reports</u>
	<u>Contact</u>	Recorders	Mr.Pe	eter Kuskie				<u>Permits</u>		
6-3-1150	S2MC1	GDA	55	763454	6426266	Open site	Valid	Artefact : 1		
	Contact	Recorders	Mr.Gi	les (dup ID#	‡12832) Hamn	1		Permits		
6-3-1154	S2MC5	GDA	55	763592	6424924	Open site	Valid	Artefact : 2		101603
	Contact	Recorders	Mr.Gi	les (dup ID#	‡12832) Hamn	n		<u>Permits</u>		
6-3-1155	S2MC6	GDA	55	763750	6424949	Open site	Valid	Artefact : 26		101603
	<u>Contact</u>	Recorders	Mr.Gi	les (dup ID#	‡12832) Hamn	n		<u>Permits</u>		
6-3-1156	S2MC7	GDA	55	763625	6425020	Open site	Valid	Artefact : 1		101603
	<u>Contact</u>	Recorders	Mr.Gi	les (dup ID#	‡12832) Hamn	1		<u>Permits</u>		
6-3-1157	S2MC8	GDA		762810	6425021		Valid	Artefact : 1		101603
	<u>Contact</u>	Recorders	Mr.Gi	les (dun ID#	‡12832) Hamn	1		<u>Permits</u>		
6-3-1158	S2MC9	GDA		762818	6424980		Valid	Artefact : 1		101603
	<u>Contact</u>	Recorders			‡12832) Hamn			<u>Permits</u>		
6-3-1159	S2MC10	GDA		762899	6425019		Valid	Artefact : 3		101603
	Contact	Recorders			‡12832) Hamn	•	,	Permits		
6-3-1160	S2MC11	GDA		762932	6425019		Valid	Artefact : 1		101603
0 0 1100					‡12832) Hamn	•	Vana			101003
86-3-1161	Contact S2MC12	<u>Recorders</u> GDA		762928	6425072	Open site	Valid	Permits Art (Pigment or		101603
0-3-1101	32MG12	UDA	33	702720	0423072	open site	vanu	Engraved): 1		101003
	<u>Contact</u>	Recorders	Mr.Gi	les (dup ID#	‡12832) Hamn	n		Permits		
6-3-2654	S2MC269	GDA	55	763744	6424582	Open site	Valid	Artefact : 1		
	<u>Contact</u>	Recorders	South	East Archa	eology			<u>Permits</u>		
6-3-3005	S2MC273	GDA	55	763778	6424129	Open site	Valid	Artefact : -		
	<u>Contact</u>	Recorders	Mr.Pe	eter Kuskie				<u>Permits</u>		
6-3-3265	S2MC277	GDA		763404	6426033	Open site	Valid	Artefact : -		
	<u>Contact</u>	Recorders	Niche	Environme	nt and Heritag	e,Ms.Caitlin Mars	h	<u>Permits</u>		
6-3-0692	CE-16-IF	AGD		763631	6425794	Open site	Valid	Artefact : 1		
	<u>Contact</u>	Recorders		ince Syme		•		<u>Permits</u>	2531	
6-3-1415		GDA		763728	6427662	Open site	Valid	Artefact : 1	2331	
	Contact	Recorders			‡12832) Hamn	•		Permits Permits	2420	
6-3-1201	S2MC56	GDA		763691	6426485	Open site	Valid	Artefact : 110	3437	101603
0 0 1201						•	v and			101003
6-3-1401	Contact S2M257	<u>Recorders</u> GDA			‡12832) Hamn 6426910		Valid	Permits Artefact : 2		101603
0-3-1401						•	valiu			101003
6.0.1400	Contact	Recorders			‡12832) Hamn		77 1:1	<u>Permits</u>		101602
36-3-1402	S2MC257	GDA	55	763567	6426991	Open site	Valid	Artefact : 1		101603

Report generated by AHIMS Web Service on 18/02/2021 for Kosta Contos for the following area at Datum :GDA, Zone : 55, Eastings : 761800 - 763800, Northings : 6424000 - 6428000 with a Buffer of 0 meters. Additional Info : Due Diligence and site cards. Number of Aboriginal sites and Aboriginal objects found is 73



AHIMS Web Services (AWS)

Extensive search - Site list report

Your Ref/PO Number: 6075 Bottom Section

Client Service ID: 569300

SiteID	SiteName	Datum	Zone	Easting	Northing	Context	Site Status	SiteFeature	<u>s</u>	SiteTypes	Reports
	Contact	Recorders	Mr	Giles (dup ID:	#12832) Hamn	1			Permits Permits		•
36-3-1403	S2MC258	GDA	55	763414	6427000	Open site	Valid	Artefact: 9			101603
	Contact	Recorders	Mr	Giles (dup ID:	#12832) Hamn	1			Permits Permits		
36-3-1404	S2MC259	GDA	55	763374	6427039	Open site	Valid	Artefact: 1			101603
	Contact	Recorders	Mr	Giles (dup ID:	#12832) Hamn	1			<u>Permits</u>		
36-3-1406	S2MC261	GDA	55	763640	6426505	Open site	Valid	Grinding Gro	oove : 92		101603
	Contact	Recorders	Mr	Giles (dup ID	#12832) Hamn	1			Permits Permits		
36-3-1478	Ulan ID#85 (Identifier 85)	GDA	55	762012	6426721	Open site	Valid	Artefact : -			102138
	Contact	Recorders	Ms	.Laila Haglun	d				Permits Permits		
36-3-3041	S2MC324	GDA	55	762693	6425223	Open site	Valid	Artefact:-			
	Contact	Recorders	Nie	che Environm	ent and Heritag	e,Ms.Caitlin Marsh			Permits Permits		
36-3-3218	S2MC408	GDA	55	762045	6425394	Open site	Valid	Potential			
								Archaeologi			
	Contact	Dogondono	NI:	ah a Envisans	ant and Haritag	o Ni ah o Environmen	t and Havitaga Ma (Deposit (PA	,		
36-3-3219	Contact S2MC407	Recorders GDA		5 761975		e,Niche Environmen Open site	Valid	Artefact : -	<u>Periiits</u>		
30-3-3217						•			D		
36-3-3220	Contact S2MC406	Recorders GDA		cne Environm 5 762518	U	e,Niche Environmen Open site	t and Heritage,Ms.C Valid	Artefact : -	<u>Permits</u>		
30-3-3220						•			D		
36-3-3144	Contact MUG1-Mod 1	Recorders GDA		cne Environm 5 763495	ent and Heritag 6426122	e,Niche Environmen Open site	Valid	Artefact : -	<u>Permits</u>		
30-3-3144						•	vanu		.		
36-3-3145	Contact MUG1-Mod 2	Recorders GDA		che Environm 763481	ent and Heritag 6425902	e,Ms.Caitlin Marsh Open site	Valid	Artefact : -	<u>Permits</u>		
20-3-3143						•	v ailu		.		
	Contact	Recorders	Nie	che Environm	ent and Heritag	e,Ms.Caitlin Marsh			<u>Permits</u>		



AHIMS Web Services (AWS)

Extensive search - Site list report

Your Ref/PO Number: 6075 Top Section

Client Service ID: 569290

<u>SiteID</u>	<u>SiteName</u>	<u>Datum</u>	Zone	Easting	Northing	Context	Site Status	SiteFeatures	<u>SiteTypes</u>	Reports
36-3-3470	S1MC461	GDA	55	762945	6431533	Open site	Valid	Artefact : -		_
	Contact	Recorders	Nich	e Environme	ent and Heritag	e,Mr.Jamie Reeves		Pern	nits	
36-3-3471		GDA		763572	6432235	Open site	Valid	Artefact : -		
	<u>Contact</u>	Recorders	Nich	e Environme	nt and Heritag	ge,Mr.Jamie Reeves		<u>Pern</u>	nits	
36-3-0051	Ulan Creek Site 9	AGD		761204	6430454	Closed site	Valid	Artefact : -	Shelter with Deposit	361
	<u>Contact</u>	<u>Recorders</u>	Ms.L	aila Haglund				<u>Pern</u>	<u>nits</u>	
36-3-0008	Curra Creek;Goulburn River;	AGD	55	762677	6430674	Open site	Valid	Grinding Groove	: - Axe Grinding Groove	1299
	<u>Contact</u>	Recorders						<u>Pern</u>	<u>nits</u>	
36-3-1069	S1MC254	AGD	55	763332	6431357	Open site	Valid	Artefact : 1		
	Contact	<u>Recorders</u>	Mr.C	iles (dup ID#	‡12832) Hamn	n		<u>Pern</u>	<u>nits</u>	
36-3-1070	S1MC255	AGD	55	763334	6431358	Open site	Valid	Artefact : 1		
	Contact	Recorders	Mr.C	iles (dup ID#	#12832) Hamn	n,Mr.Giles (dup ID#	‡12832) Hamm	Pern	<u>nits</u> 3439	
36-3-1071	S1MC256	AGD	55	762878	6429620	Open site	Valid	Artefact : 1		
	<u>Contact</u>	Recorders	Mr.C	iles (dup ID#	‡12832) Hamn	n		<u>Pern</u>	<u>nits</u>	
36-3-1072	S1MC257	AGD	55	762850	6429600	Open site	Valid	Artefact: 1		
	<u>Contact</u>	Recorders	Mr.C	iles (dup ID#	#12832) Hamn	n		Pern	<u>nits</u>	
36-3-1073	S1MC258	AGD		762865	6429652		Valid	Artefact : 1		
	<u>Contact</u>	Recorders	Mr.C	Giles (dup ID#	#12832) Hamn	n		Pern	<u>nits</u>	
36-3-1074	S1MC259	AGD		762889	6429671		Valid	Artefact : 1		
	<u>Contact</u>	Recorders	Mr.C	Giles (dup ID#	#12832) Hamn	n		<u>Pern</u>	nits	
36-3-1075	S1MC260	AGD		762849	6429605	Open site	Valid	Artefact : 1		
	Contact	Recorders	Mr.0	iles (dup ID#	#12832) Hamn	n		Pern	nits	
36-3-1076		AGD		762876	6429660		Valid	Artefact : 1		
	Contact	Recorders	Mr.0	iles (dup ID#	#12832) Hamn	n		Pern	nits	
36-3-1077	S1MC262	AGD		762876	6429676	Open site	Valid	Artefact : 1		
	Contact	Recorders			#12832) Hamn	-		Pern	nits	
36-3-1078		AGD		762177	6430458	Open site	Valid	Artefact : 1		
	Contact	Recorders			#12832) Hamn	•		Pern	nits	
36-3-1079	S1MC264	AGD		762010	6430705	Open site	Valid	Artefact : 1		
	Contact	Recorders			#12832) Hamn	•		Pern	nite	
36-3-1080		AGD		762224	6430592		Valid	Artefact : 1	<u> </u>	
	Contact	Recorders			#12832) Hamn	•		Perm	nite	
		Recorders	IVII.	mes tuub ID7	1140041 Hami	11		rern	11179	

Report generated by AHIMS Web Service on 18/02/2021 for Kosta Contos for the following area at Datum: GDA, Zone: 55, Eastings: 761000 - 764000, Northings: 6429000 - 6432603 with a Buffer of 0 meters. Additional Info: Due diligence and purchase of site cards. Number of Aboriginal sites and Aboriginal objects found is 55



Your Ref/PO Number: 6075 Top Section

Client Service ID: 569290

<u>SiteID</u>	<u>SiteName</u>	<u>Datum</u>	Zone Easting	Northing	<u>Context</u>	Site Status	<u>SiteFeatures</u>	<u>SiteTypes</u>	Reports
	Contact	<u>Recorders</u>	Mr.Giles (dup ID	#12832) Ham	m		<u>Permits</u>		
6-3-1082	S1MC267	AGD	55 761945	6430063	Open site	Valid	Artefact : 1		
	<u>Contact</u>	Recorders	Mr.Giles (dup ID	#12832) Ham	m		<u>Permits</u>		
36-3-1083	S1MC268	AGD	55 761875		Open site	Valid	Artefact : 1		
	Contact	Recorders	Mr.Giles (dup ID	#12832) Ham	m		<u>Permits</u>		
36-3-1084	S1MC269	AGD	55 761882	6430110		Valid	Artefact : 1		
	<u>Contact</u>	Recorders	Mr.Giles (dup ID	#12832) Ham	m		<u>Permits</u>		
6-3-1085	S1MC270	AGD	55 762024		Open site	Valid	Artefact : 1		
0 0 1000					-	Vuila			
6-3-1086	Contact S1MC271	<u>Recorders</u> AGD	Mr.Giles (dup ID		m Open site	Valid	Permits Artefact : 1		
0-3-1000					•	vanu			
16 0 100E	Contact	Recorders				77 1: 3	<u>Permits</u>		
86-3-1095	S1MC281	AGD	55 762865	6432219	Open site	Valid	Artefact : 1		
	<u>Contact</u>	Recorders		-			<u>Permits</u>		
86-3-1096	S1MC282	AGD	55 762851	6432207	Open site	Valid	Artefact : 1		
	<u>Contact</u>	<u>Recorders</u>	Mr.Giles (dup ID	#12832) Ham	m		<u>Permits</u>		
6-3-1097	S1MC283	AGD	55 762912	6432185	Open site	Valid	Artefact : 1		
	<u>Contact</u>	Recorders	Mr.Giles (dup ID	#12832) Ham	m		<u>Permits</u>		
6-3-1098	S1MC284	AGD	55 762877	6432127	Open site	Valid	Artefact : 1		
	<u>Contact</u>	Recorders	Mr.Giles (dup ID	#12832) Ham	m		<u>Permits</u>		
6-3-1099	S1MC285	AGD	55 762905		Open site	Valid	Artefact : 1		
	Contact	Recorders	Mr.Giles (dup ID	#12832) Ham	m		<u>Permits</u>		
6-3-1100	S1MC286	AGD		6431969		Valid	Artefact : 1		
0 0 1100					-	, una			
36-3-1101	Contact S1MC287	Recorders AGD	Mr.Giles (dup ID-	#12632) naiii 6430143	Open site	Valid	Permits Artefact : 1		
0-3-1101					•	vanu			
	Contact	Recorders				77.31.3	<u>Permits</u>		
6-3-1102	S1MC288	AGD	55 763336		•	Valid	Artefact : 1		
	Contact	Recorders	(1				<u>Permits</u>		
86-3-1103	S1MC289	AGD	55 763795	6429838	Open site	Valid	Artefact : 1		
	<u>Contact</u>	<u>Recorders</u>	Mr.Giles (dup ID	#12832) Ham	m		<u>Permits</u>		
6-3-1104	S1MC290	AGD	55 763739	6429835	Open site	Valid	Artefact : 1		
	<u>Contact</u>	Recorders	Mr.Giles (dup ID	#12832) Ham	m		<u>Permits</u>		
6-3-1105	S1MC291	AGD	55 763726	6429853	Open site	Valid	Artefact : 1		
	Contact	Recorders	Mr.Giles (dup ID	#12832) Ham	m		Permits Permits		

Report generated by AHIMS Web Service on 18/02/2021 for Kosta Contos for the following area at Datum: GDA, Zone: 55, Eastings: 761000 - 764000, Northings: 6429000 - 6432603 with a Buffer of 0 meters. Additional Info: Due diligence and purchase of site cards. Number of Aboriginal sites and Aboriginal objects found is 55



Your Ref/PO Number : 6075 Top Section

Client Service ID: 569290

<u>SiteID</u>	<u>SiteName</u>	Datum	Zone	Easting	Northing	Context	Site Status	<u>SiteFeatures</u>	SiteTypes	Reports
	Contact	Recorders	Mr.	Giles (dup ID	#12832) Hami	m		<u>Permits</u>		
36-3-1107	S1MC293	AGD	55	763385	6429901	Open site	Valid	Artefact : 1		
	Contact	Recorders	Mr.	Giles (dup ID	#12832) Ham	m		<u>Permits</u>		
36-3-1108	S1MC294	AGD	55	763673	6429849	Open site	Valid	Artefact : 1		
	Contact	Recorders	Mr.	Giles (dup ID	#12832) Hami	m		Permits		
36-3-1109	S1MC295	AGD	55	763273	6429928	Open site	Valid	Artefact : 1		
	Contact	Recorders	Mr.	Giles (dup ID	#12832) Hami	m		<u>Permits</u>		
6-3-1110	S1MC296	AGD	55	763503	6429961	Open site	Valid	Artefact : 1		
	Contact	Recorders	Mr.	Giles (dup ID	#12832) Hami	m		<u>Permits</u>		
6-3-1111	S1MC297	AGD		763420	6430329		Valid	Artefact : 1		
	Contact	Recorders	Mr.	Giles (dup ID	#12832) Hami	m		<u>Permits</u>		
36-3-1146		GDA	_	761931	6429034		Valid	Artefact : 1		101600
	Contact	Recorders	Mr.	Giles (dup ID	#12832) Hami	m		Permits	3439	
36-3-1147		GDA	_	761821	6429070		Valid	Artefact : 1		101600
	Contact	Recorders	Mr.	Giles (dup ID	#12832) Hami	m		<u>Permits</u>		
86-3-1148	S1MC311a	GDA		761748	6429079		Valid	Artefact : 1		101600
	Contact	Recorders	. Mr.	Giles (dun ID:	#12832) Hami	m		Permits		
6-3-1149		GDA		761120	6429161		Valid	Artefact : 1		101600
	Contact	Recorders	Mr	Giles (dun ID:	#12832) Hami	m		<u>Permits</u>		
6-3-2597	S1MC324	AGD	_	763245	6432104	Open site	Valid	Artefact : 1		
	Contact	Recorders	a Arc	haeological R		nt Services (ARAS)		Permits	3439	
6-3-1407	S1MC313	GDA		762188	6429182	Open site	Valid	Art (Pigment or	3107	
						op		Engraved) : 2		
	Contact	Recorders	Mr.	Giles (dup ID	‡12832) Ham	m		<u>Permits</u>	3439	
6-3-1408	S1MC314	GDA	55	761819	6429071	Open site	Valid	Artefact : 2		
	Contact	Recorders	Mr.	Giles (dup ID	#12832) Hami	m		<u>Permits</u>		
6-3-1409	S1MC315	GDA	55	761959	6429047	Open site	Valid	Artefact : 1		
	Contact	Recorders	Mr.	Giles (dup ID	#12832) Hami	m		Permits	3439	
36-3-1410	S1MC316	GDA	55	762039	6429072	Open site	Valid	Artefact : 2		
	Contact	Recorders	Mr.	Giles (dup ID	#12832) Hami	m		<u>Permits</u>	3439	
6-3-1411	S1MC317	GDA	55	762078	6429120	Open site	Valid	Artefact : 1		
	Contact	Recorders	Mr.	Giles (dup ID	#12832) Hami	m		<u>Permits</u>	3439	
86-3-1412	S1MC318	GDA		762107	6429141		Valid	Artefact : 1		
	Contact	Recorders	Mr.	Giles (dup ID	#12832) Hami	m		<u>Permits</u>	3439	
36-3-1413	S1MC319	GDA		761634	6429082		Valid	Artefact : 1		

Report generated by AHIMS Web Service on 18/02/2021 for Kosta Contos for the following area at Datum :GDA, Zone : 55, Eastings : 761000 - 764000, Northings : 6429000 - 6432603 with a Buffer of 0 meters. Additional Info : Due diligence and purchase of site cards. Number of Aboriginal sites and Aboriginal objects found is 55



Your Ref/PO Number : 6075 Top Section

Client Service ID: 569290

<u>SiteID</u>	SiteName	<u>Datum</u>	Zone	Easting	Northing	<u>Context</u>	Site Status	<u>SiteFeatur</u>	<u>res</u>	SiteTypes	Reports
	Contact	Recorders	Mr.G	iles (dup ID#	12832) Hamn	n			Permits	3439	
36-3-1414	S1MC320	GDA	55	761047	6429251	Open site	Valid	Artefact : 1			
	<u>Contact</u>	Recorders	Mr.G	iles (dup ID#	12832) Hamn	n			<u>Permits</u>	3439	
36-3-1417	S1MC323	GDA	55	763211	6432118	Open site	Valid	Artefact : 1			
	Contact	Recorders	Mr.G	iles (dup ID#	12832) Hamn	n			Permits	3439	
36-3-3236	S1MC432	GDA	55	762917	6431617	Open site	Valid	Artefact : -			
	<u>Contact</u>	Recorders	Nich	e Environme	nt and Heritag	e,Mr.Balazs Hansel			<u>Permits</u>		
36-3-3228	Liverpool Range TL LU2/L1	GDA	55	761702	6430532	Open site	Valid	Artefact : -			
	<u>Contact</u>	Recorders	Doct	or.Julie Dibd	en,NSW Archa	eology Pty Ltd			Permits		

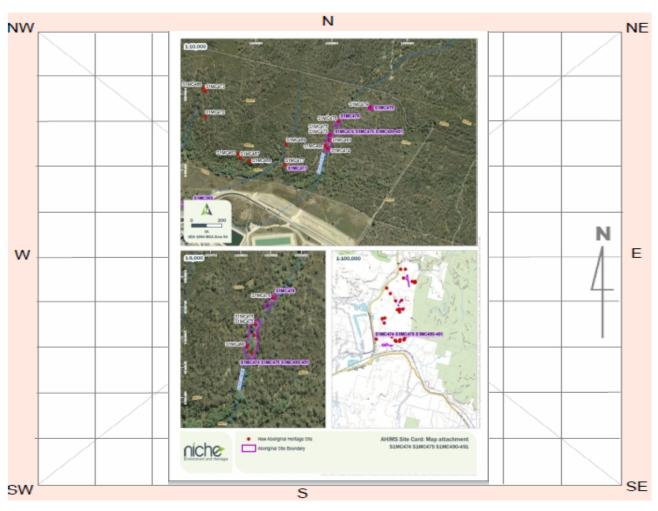


Aboriginal Site Recording Form

AHIMS Registrar PO Box 1967, Hurstville 2220 NSW

AHIMS site ID	36-3-3785					Date recorded:	19-08-2021
Site Location	Information	1					
Site name:	S1MC474						
Easting: 7	63347		Northing:	6427365		Coordinates must b	e in GDA (MGA)
Horizontal Ad	ccuracy (m):	5					
Zone: 55		Location	on method:	Non-Differenti	al GPS	3	
Recorder Info		and submis	ssion of this form	1)			
Title	Surna	ame				First name	
Ms. Freem	nan			Chels	ea		
Organisation:	Niche environme	ent and h	neritage				
Address:	4/460 church str	eet parra	amatta nsw 2	150			
Phone: 04887	74501	E-mail:	cfreeman	@niche-eh.com			
Site Context	Information						
Land Form Pattern:	Steep Hills			Land Use:	Mini	ng	
Land Form Unit:	Ridge			Vegetation): Ope	n Woodland	
Distance to Water (m):		rimary eport:	UG4 Additio	nal Survey Moola	arben, A	АСНА.	
How to get to the site: Site recorded within Moolarben Coal Operations (MCO). Contact MCO for more information.							
Other site information:	tree has collapsoleft to right along	ed onto s g the ceil	shelter roof. Fing of the she	(d) x 2.2m (h) in s Fissuring is evider elter for approximates ocated directly sou	nt, runn ately 2	ning	

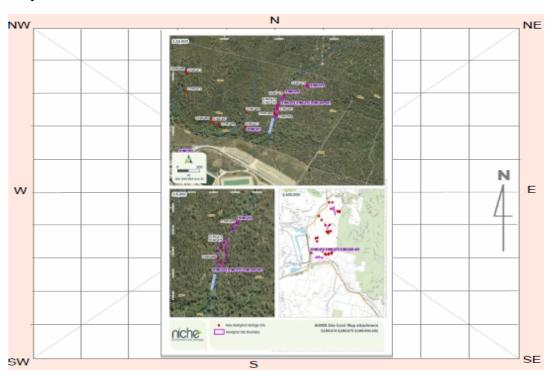
Site location map



ite contents information	open/closed site: Closed	Site condition: Good
		Scarred Trees
Features:	Number of feature(s) feature (s) extent (m) Width of feature (s)	, (OIII)
1. Artefact	5 5 4	
Description:		
Conglomerate sandstone outcrop with shelter, Sto	tone floor with sandy deposit, approximately 30 to 40 cm ds located in the dripeline of shelter and downslope. PAD ha	
Conglomerate sandstone outcrop with shelter, Str dripline and downslope of the shelter. 5 artefacts		
Conglomerate sandstone outcrop with shelter, Str dripline and downslope of the shelter. 5 artefacts		Scarred Trees Scar Depth Regrowth (cm) (cm) Scar shape Tree Species
Conglomerate sandstone outcrop with shelter, Str dripline and downslope of the shelter. 5 artefacts animal interference, wombat burrowing.	s located in the dripeline of shelter and downslope. PAD ha Number of Length of Width of features feature(s) feature (s)	Scarred Trees Scar Depth Regrowth (cm) (cm) Scar shape Tree Species

	Scarred Trees
Features:	Number of feature(s) feature (s) extent (m) extent (m) Scar Depth Regrowth (cm) Scar shape Tree Species
3.	
Description:	
	Scarred Trees
Features:	Number of feature(s) feature (s) extent (m) feature (m
4.	
Description:	
	Scarred Trees
Features:	Number of feature(s) feature (s) extent (m) extent (m) Scar Depth Regrowth (cm) (cm) Scar shape Tree Species
5.	
Description:	
evident, running left to ri	n (w) x 4.7m (d) x 2.2m (h) in size. Ringbark tree has collapsed onto shelter roof. Fissuring is although the ceiling of the shelter for approximately 2m. Another shelter with a stone floor of shelter.

Site plan



Site photographs General photo of primary overhang at S1MC 474, facing east. General photo of site S1MC 474, facing east. Description: S1MC474- volcanic core and quartz flake S1MC474- chert utilised tool ventral surface Description: Description: Site restrictions Gender General Location Do you want to Restriction type: Restrict this site?: Why is this site restricted?: **Further information contact** Title First name Surname Organisation: Address: Phone: E-mail:

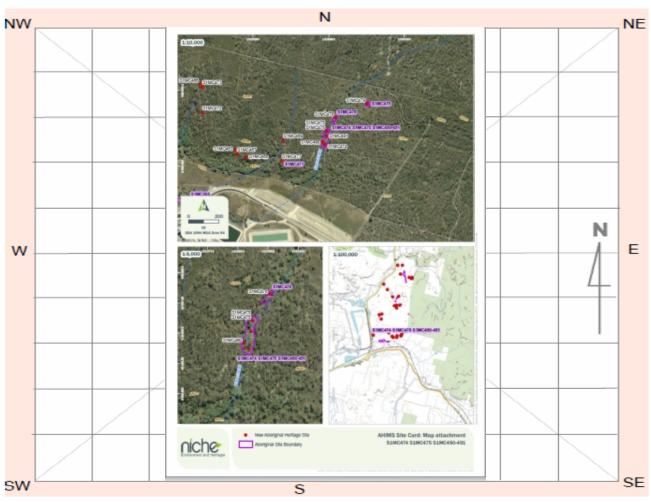


Aboriginal Site Recording Form

AHIMS Registrar PO Box 1967, Hurstville 2220 NSW

AHIMS site II	36-3-3786					Date recorded:	19-08-2021			
Site Location	n Information S1MC475	1								
Easting: 763355 Northing: 6427457 Coordinates must be in GDA (I										
Horizontal Accuracy (m): 5										
Zone: 55		Location	on method:	Non-Diff	erential GP	S				
	Recorder Information (The person responsible for the completion and submission of this form)									
Title Ms. Freen	Surn	ame			Chelsea	First name				
Organisation:	Niche environme	ent and h	neritage		<u> </u>					
Address:	4/460 church str			2150						
Phone: 04887	774501	E-mail:	cfreeman	@niche-eh.c	com					
Site Context	Information									
Land Form Pattern:	Steep Hills			Land	Use: Min	ing				
Land Form Unit:	Stream Channe			Vege	tation: Ope	en Woodland				
Distance to Water (m):		rimary eport:	UG4 Additio	onal Survey	Moolarben,	ACHA.				
How to get to the site: Site recorded within Moolarben Coal Operations (MCO). Contact MCO for more information.										
Other site information:	The drainage lingrowing on top of line has a slope	of sandst	one shelf. Th	ne overhang		· -				

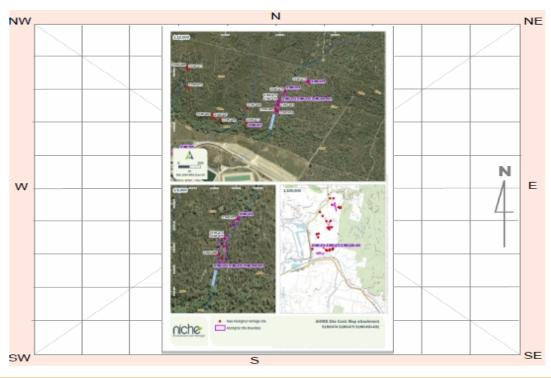
Site location map



ite contents information	open/closed site:	Closed	Site condition	1: Good
			Scarred	d Trees
Features:	Number of features feat	ngth of Width of ture(s) feature (s) ent (m) extent (m)	Scar Depth Regrowth (cm) (cm)	Scar shape Tree Species
1. Artefact	1 2	2 1		
Description: Two conglomerate sandstone overhangs/shelters (raround drainage line. Small deposit with rockfall and dimension located in northern shelter.				
around drainage line. Small deposit with rockfall and				d Trees
Two conglomerate sandstone overhangs/shelters (raround drainage line. Small deposit with rockfall and	d animal burrowing. 1 grey chalced Number of features feat		Omm in maximum	
Two conglomerate sandstone overhangs/shelters (raround drainage line. Small deposit with rockfall and dimension located in northern shelter.	d animal burrowing. 1 grey chalced Number of feat features exte	ngth of Width of ture(s) feature (s)	Scarred Scar Depth Regrowth	d Trees Scar shape Tree Specie

	Scarred Trees	
Features:	Number of feature(s) feature (s) extent (m) extent (m) Scar Depth Regrowth (cm) Scar shape Tree Species	s
Potential Archaeological Deposit		
Description:		
The northern most of the two shelters contains PAD with a com		
	Scarred Trees	
Features:	Number of feature(s) feature (s) extent (m) extent (m) Scar Depth Regrowth (cm) Scar shape Tree Species	s
4. Description:		
	Scarred Trees	\exists
Features:	Number of feature(s) feature (s) extent (m) extent (m) Figure Scar Depth Regrowth (cm) Scar Shape Tree Species (cm)	S
5.		
Description:		
Other Site Info: The drainage line is sandstone lined and ha south of the drainage line has a sloped ston	s dirt build up. Apple gum growing on top of sandstone shelf. The overhang e floor with no deposit.	

Site plan



Site photographs





Description: Shelter (north), containing stone artefact, facing north-east.

Shelter (south), with grinding roove immediately adjacent, facing north-east.



Grinding Groove at creeks edge of site S1MC 475. Description:



Chalcedony complete flake at shelter(north) at S1MC475. Description:

Site restrictions

Do you want to Restrict this site?:	Restriction type:	Gender General	Location
Why is this site restricted?:			

urther	information contact	
Title	Surname	First name
Organisa	ation:	
Address	:	
Phone:	E-mail:	

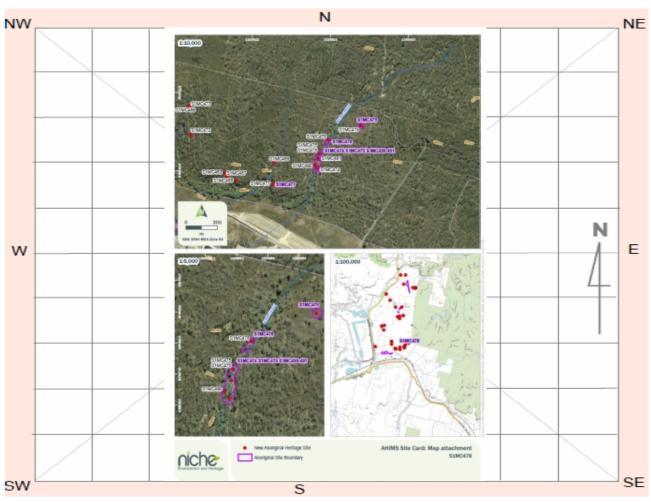


Aboriginal Site Recording Form

AHIMS Registrar PO Box 1967, Hurstville 2220 NSW

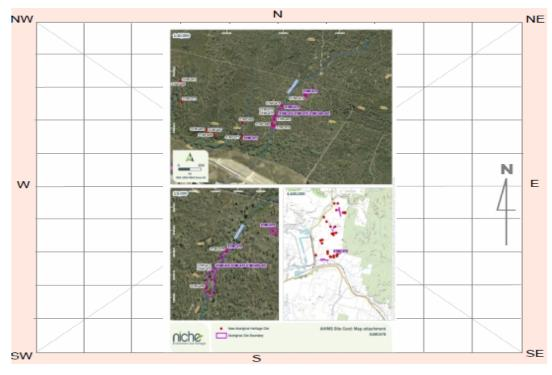
AHIMS site II	3 6-3-3787			Date recorded:	19-08-2021
Site Location	Information S1MC479				
Easting: 7	63609	Northing:	6427650	Coordinates must l	be in GDA (MGA)
Horizontal A	ccuracy (m): 5				
Zone: 55	Lo	ocation method:	Non-Differentia	I GPS	
Recorder Info	Drmation le for the completion and	submission of this form)		
Title	Surname	9		First name	
Ms. Freen Organisation:	Niche environment	and heritage	Chelse	<u>a</u>	
Address:	4/460 church street		 150		
Phone: 04887	774501 E-n	nail: cfreeman@	niche-eh.com		
Site Context	Information				
Land Form Pattern:	Steep Hills		Land Use:	Mining	
Land Form Unit:	Flat		Vegetation:	Open Woodland	
Distance to Water (m):	140 Prima Repo		nal Survey Moolar	ben, ACHA.	
How to get to the site:	Site recorded within more information.	n Moolarben Coal (Operations (MCO).	Contact MCO for	
Other site information:					

Site location map



Site contents information	open/closed site: Close	ed	Site condition	1: Good
			Scarred Trees	
Features:	Number of feature(s) extent (m)	Width of feature (s) extent (m)	Scar Depth Regrowth (cm) (cm)	Scar shape Tree Species
1. Artefact	5 30	30		
Description: S1MC479 is a low density open artefact scatter copen sandy quartz plateau, surrounded by upland			eposit located on an	
S1MC479 is a low density open artefact scatter of			eposit located on an	d Trees
S1MC479 is a low density open artefact scatter open sandy quartz plateau, surrounded by upland	d swamp, approximately 140 m east of Bora C Number of Length of feature(s)			
S1MC479 is a low density open artefact scatter open sandy quartz plateau, surrounded by upland	d swamp, approximately 140 m east of Bora C Number of Length of feature(s)	Width of feature (s)	Scarred Scarred	
open sandy quartz plateau, surrounded by upland Features: 2.	Number of features Pextent (m)	Width of feature (s) extent (m)	Scarred Scarred	d Trees Scar shape Tree Species

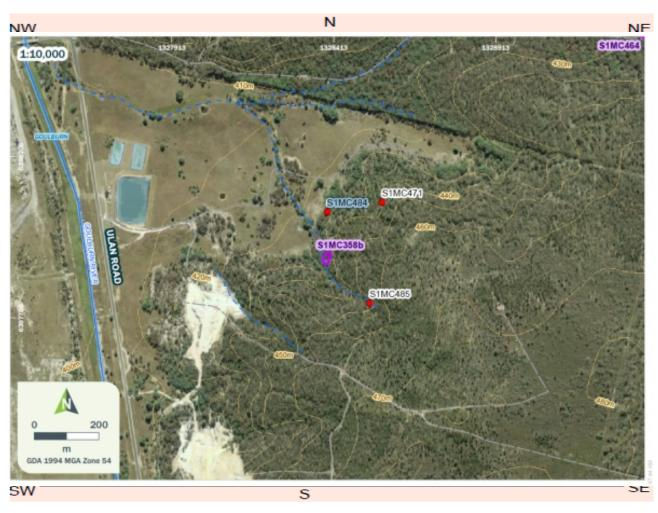
_	
	Scarred Trees
Features:	Number of features Length of Width of feature (s) feature (s) extent (m) extent (m) Scar Depth Regrowth (cm) (cm) Scar shape Tree Species
3.	
Description:	
	Scarred Trees
Features:	Number of feature(s) feature(s) extent (m) feature(s) extent (m) feature(s) f
4.	
Description:	
	From
	Scarred Trees
Features:	Number of feature(s) Length of feature(s) feature(s) feature(m) Extent (m) Scar Depth Regrowth (cm) Scar shape Tree Species
5.	
Description:	
Cther Site	
Info:	
Site plan	



Site photographs General photo of site s1mc479, facing south site s1mc479, stone artefact. Description: Description: Description: Description: Site restrictions Gender General Location Do you want to **Restriction type:** Restrict this site?: Why is this site restricted?: **Further information contact** Title Surname First name Organisation: Address: Phone: E-mail:

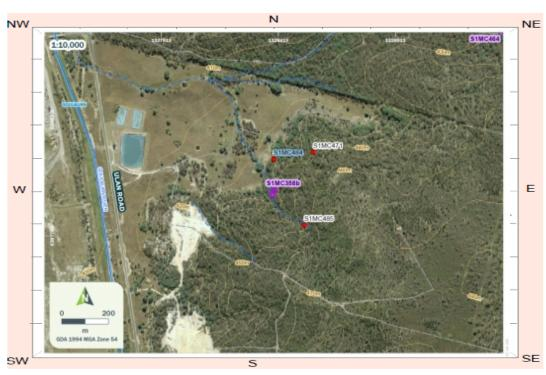


AHIMS site II): 36-3-3788]		Date recorded:	19-08-2021
Site Location	n Information S1MC484	า					
Easting:	761836		Northing:	6428672		Coordinates must be	e in GDA (MGA)
Horizontal A	ccuracy (m):	5					
Zone: 55		Location	on method:	Non-Dit	fferential GF	PS	
Recorder Info		and submi	ssion of this for	m)			
Title	Surn	ame			0	First name	
Ms. Freer Organisation:	nan Niche environm	ent and h	neritage		Chelsea		
Address:	4/460 church st			 2150			
	774501	E-mail:	cfreeman	@niche-eh.	com		
Site Context	Information						
Land Form Pattern:	Steep Hills			Land	d Use:	ning	
Land Form Unit:	Slope			Vege	etation: Op	oen Woodland	
Distance to Water (m):		rimary eport:	UG4 Addition	onal Survey	Moolarben	, АСНА.	
How to get to the site:	Site recorded w more informatio		olarben Coal	Operations	(MCO). Co	ntact MCO for	
Other site information:	Overhang locate at front of shelte		e of a contin	nuous ridgel	ine. Burnt w	vood buried	



Site contents information	open/closed site:	osed	Site condition	1: Good
			Scarred	d Trees
Features:	Number of features features	s) feature (s)	Scar Depth Regrowth (cm) (cm)	Scar shape Tree Species
1. Artefact	1 2.8	2.4		
December 41 and				
S1MC484 consists of a conglomerate sandstone approximately 10cm. 1 complete quartz flake, widripline.				
S1MC484 consists of a conglomerate sandstone approximately 10cm. 1 complete quartz flake, wi				i Trees
S1MC484 consists of a conglomerate sandstone approximately 10cm. 1 complete quartz flake, widripline.		of Width of S) feature (s)	5mm identified in	
S1MC484 consists of a conglomerate sandstone approximately 10cm. 1 complete quartz flake, widripline. Features:	ith platform, feather termination and maxim Number of Length features feature	of Width of s) feature (s)	Scarred Scar Depth Regrowth	Trees Scar shape Tree Species
approximately 10cm. 1 complete quartz flake, wi dripline. Features:	ith platform, feather termination and maxim Number of Length features feature	of Width of s) feature (s)	Scarred Scar Depth Regrowth	

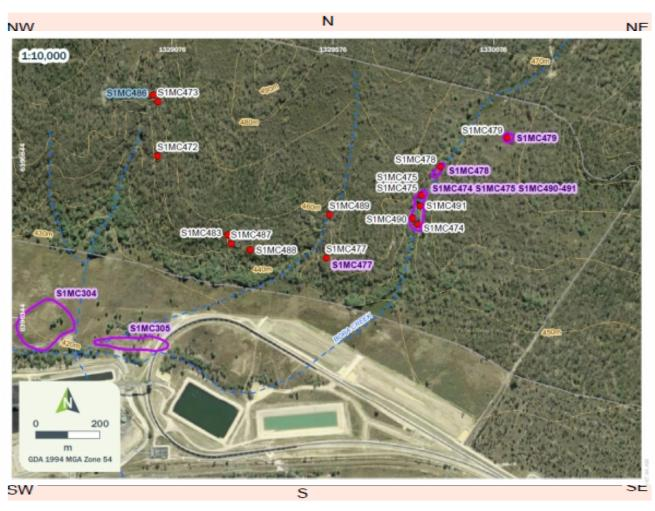
		Scarred Trees
Features:	Number of feature(s) Heature (s) feature (s) extent (m)	Scar Depth Regrowth (cm) Scar shape Tree Species
3.		
Description:		
		Scarred Trees
Features:	Number of feature(s) Heature (s) feature (s) feature (m)	Scar Depth Regrowth (cm) Scar shape Tree Species
4.		
Description:		
		Scarred Trees
Features:	Number of feature(s) feature (s) feature (s) extent (m)	Scar Depth Regrowth (cm) Scar shape Tree Species
5.		
Description:		
Other Site Overhang located at base of a continuous Info:	ridgeline. Burnt wood buried at front of shelter.	



Site photographs General photo of site S1MC484, facing north-east S1MC484 Isolated quartz flake located in dripline Description: Description: Description: Description: Site restrictions Gender General Location Do you want to Restriction type: Restrict this site?: Why is this site restricted?: **Further information contact** Title Surname First name Organisation: Address: Phone: E-mail:

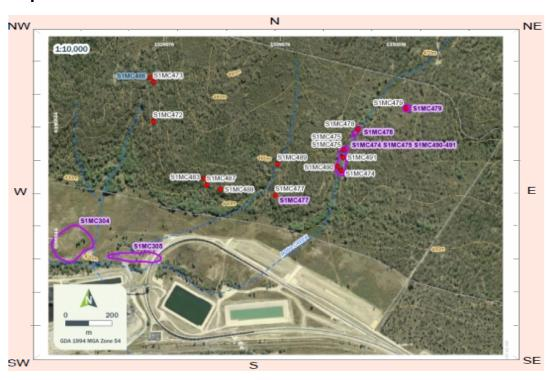


AHIMS site ID	36-3-3789				Date recorded:	19-08-2021
Site Location	Information)				
Site name:	S1MC486					
Easting: 7	62509		Northing:	6427718	Coordinates must	be in GDA (MGA)
Horizontal Ac	ccuracy (m):	5				
Zone: 55		Location	on method:	Non-Differentia	al GPS	
Recorder Info		and submis	ssion of this form)		
Title	Surna	ame			First name	
Ms. Freem	nan			Chelse	ea	
Organisation:	Niche environme					
Address:	4/460 church str	eet parra	amatta nsw 2	150		
Phone: 04887	74501	E-mail:	cfreeman@	niche-eh.com		
Site Context	Information					
Land Form Pattern:	Steep Hills			Land Use:	Mining	
Land Form Unit:	Slope			Vegetation	Open Woodland	
Distance to Water (m):	100	rimary eport:	UG4 Additio	nal Survey Moola	rben, ACHA.	
How to get to the site:	Site recorded wi more information		olarben Coal (Operations (MCO)	. Contact MCO for	
Other site information:	Substantial block	kfall indic osit has p s inacces	cate there wa potential to co ssible due to b	jully, centered on a s originally a large ontain Aboriginal s blockfall. Some are	er stone objects.	



1. Potential Archaeological Deposit Description: PAD located in Conglomerate sandstone outcrop with overhang and shelter. Sandstone with red ironstone and yellow sandstone horizontal bedding. PAD consists of a Rocky deposit with iron rich soils and quartz pebbles with a depth of approximately 20 cm. Scarred Trees Features: New Length of Width of Scar Dooth Bearsuith	Site contents information	open/closed site: Clo	ed	Site condition	1: Good
Number of features feature(s) feature(s) feature(s) extent (m)				Scarred	d Trees
Potential Archaeological Deposit Description: PAD located in Conglomerate sandstone outcrop with overhang and shelter. Sandstone with red ironstone and yellow sandstone horizontal bedding. PAD consists of a Rocky deposit with iron rich soils and quartz pebbles with a depth of approximately 20 cm. Scarred Trees Number of feature(s) feature(s) feature(s) extent (m) extent (m) Scar Depth Regrowth (cm) (cm) Scar shape Tree Species	Features:	features feature(s)	feature (s)		Scar shape Tree Species
PAD located in Conglomerate sandstone outcrop with overhang and shelter. Sandstone with red ironstone and yellow sandstone horizontal bedding. PAD consists of a Rocky deposit with iron rich soils and quartz pebbles with a depth of approximately 20 cm. Scarred Trees Number of features feature(s) feature(s) feature(s) extent (m) Scar Depth Regrowth (cm) (cm) Scar shape Tree Species extent (m)		2	10		
Features: Number of features Number of features Number of feature (s) extent (m) Scar Depth Regrowth (cm) Scar shape Tree Species					
2. Cm) (cm) (cm) (cm)	Description: PAD located in Conglomerate sandstone outcro				
	Description: PAD located in Conglomerate sandstone outcro			proximately 20 cm.	d Trees
Description:	Description: PAD located in Conglomerate sandstone outcro horizontal bedding. PAD consists of a Rocky de	oosit with iron rich soils and quartz pebbles w Number of Length of features feature(s)	th a depth of ap Width of feature (s)	Scarred Scar Depth Regrowth	
	Description: PAD located in Conglomerate sandstone outcro horizontal bedding. PAD consists of a Rocky department of the consist of a Rocky department of the consist of a Rocky department of the consist of the consist of a Rocky department of the consist of the	oosit with iron rich soils and quartz pebbles w Number of Length of features feature(s)	th a depth of ap Width of feature (s)	Scarred Scar Depth Regrowth	d Trees Scar shape Tree Species

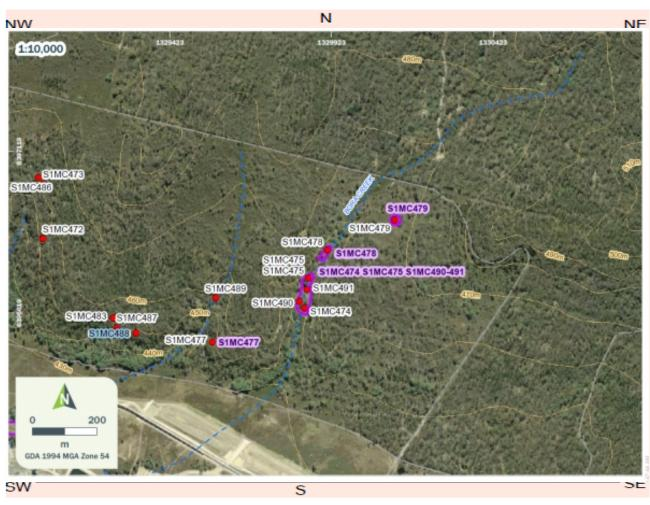
	Scarred Trees
Features:	Number of features Length of width of feature (s) feature (s) extent (m) Scar Depth Regrowth (cm) Scar shape Tree Species
3.	
Description:	
	Scarred Trees
Features:	Number of feature(s) Length of feature(s) feature(s) extent (m) Extent (m) Scar Depth Regrowth (cm) Scar shape Tree Species
4.	
Description:	
	Scarred Trees
Features:	Number of features Length of feature (s) Scar Depth Regrowth (cm) Scar shape Tree Species Scar Shape T
5.	
Description:	
Other Site Info: Overhangs have formed a sheltered gully, originally a larger shelter. The deposit has due to blockfall. Some areas of flatter ground the shelter gr	centered on a drainage line. Substantial blockfall indicate there was potential to contain Aboriginal stone objects. However most is inaccessible and are further downslope.



Site photographs General photo of S1MC486, facing north-west. General photo of S1MC486, facing south-east Description: Description: Head of gully with collapsed overhangs near S1MC486. Description: Description: Site restrictions Gender General Location Do you want to Restriction type: Restrict this site?: Why is this site restricted?: **Further information contact** Title Surname First name Organisation: Address: Phone: E-mail:

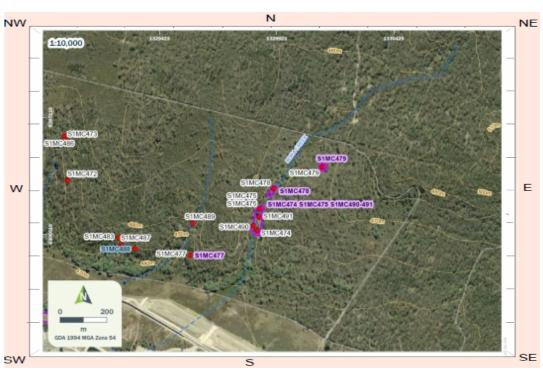


				<u> </u>			
AHIMS site II	36-3-3790					Date recorded:	19-08-2021
Site Location	n Information	1					
Site name:	S1MC488						
Footing: 7	······································		Northing:	6427259		Coordinates must be	in GDA (MGA)
Easting: 7	02033			0427259			0211 (014)
Horizontal A	ccuracy (m):	5					
Zone: 55		Location	on method:	Non-Diffe	erential G	PS	
Recorder Info (The person responsible)			ssion of this form	n)		First name	
Ms. Freer	nan				Chelsea		
Organisation:	Niche environme	ent and h	neritage				
Address:	4/460 church str	reet parra	amatta nsw 2	2150			
, , , , , , , , , , , , , , , , , , ,							
Phone: 0488	774501	E-mail:	cfreeman	@niche-eh.c	om		
Site Context	Information						
Land Form Pattern:	Steep Hills			Land	Use:	ining	
Land Form Unit:	Slope			Veget	tation:	pen Woodland	
Distance to Water (m):		rimary eport:	UG4 Additio	onal Survey I	Moolarber	n, ACHA.	
How to get to the site:	Site recorded wi		larben Coal	Operations ((MCO). Co	ontact MCO for	
Other site information:	Overhangs has burrowing. Loca		_		_		



ite contents information	open/closed site:	Closed	Site condition	1: Good
			Scarred	d Trees
Features:	Number of feat	gth of Width of ture(s) feature (s) ent (m) extent (m)	Scar Depth Regrowth (cm) (cm)	Scar shape Tree Species
1. Artefact	1 9	3.4		
Description: Conglomerate sandstone outcrop with overhang a animal bones discovered in deposit. No indication				
				i Trees
Conglomerate sandstone outcrop with overhang a	of cultural modification of bone. Dep		nimal use.	
Conglomerate sandstone outcrop with overhang a animal bones discovered in deposit. No indication	of cultural modification of bone. Dep	ngth of Width of ture(s) feature (s)	Scarred Scar Depth Regrowth	d Trees Scar shape Tree Specie

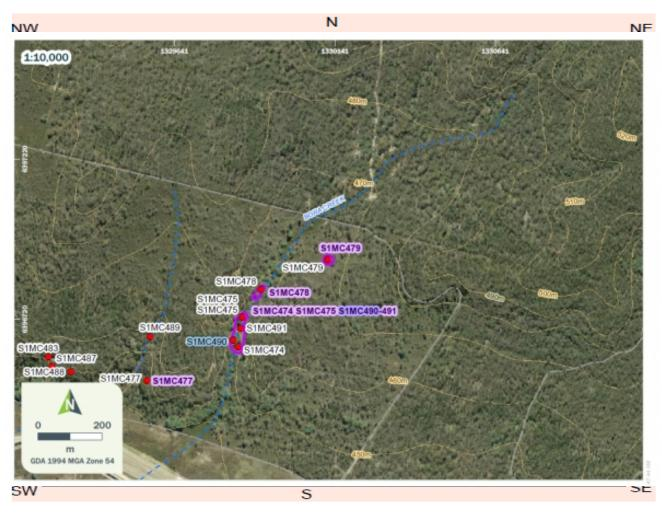
	Scarred Trees
Features:	Number of feature(s) feature(s) extent (m) extent (m) Length of Width of feature (s) feature (s) extent (m) Scar Depth Regrowth (cm) Scar shape Tree Species
3.	
Description:	
	Scarred Trees
Features:	Number of feature(s) feature(s) extent (m) Expense Scar Depth Regrowth (cm) Scar Shape Tree Species
4. Description:	
	Scarred Trees
Features:	Number of feature(s) feature(s) extent (m) Expense Scar Depth Regrowth (cm) Scar Shape Tree Species
5.	
Description:	
Other Site Overhangs has formed to Info:	ough cavernous weathering and animal burrowing. Located in a continuous exposure of sandstone.



Site photographs General photo of S1MC488, facing north General photo of S1MC488, facing north Description: Description: Description: Description: Site restrictions Gender General Location Do you want to Restriction type: Restrict this site?: Why is this site restricted?: **Further information contact** Title Surname First name Organisation: Address: Phone: E-mail:

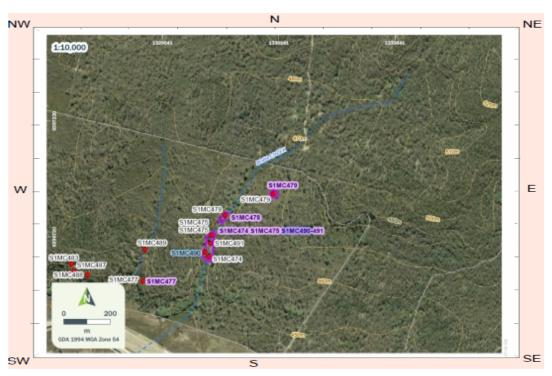


AHIMS site I): 36-3-3791					Date recorded:	19-08-2021
Site Location	n Information S1MC490	1					
Easting: 7	63332		Northing:	6427384		Coordinates must be	e in GDA (MGA)
Horizontal A	ccuracy (m):	5					
Zone: 55		Locatio	n method:	Non-Differe	ntial GPS	6	
Recorder Info		and submiss	sion of this forn	n)			
Title Ms. Freen	Surn	ame		Ch	lsea	First name	
Organisation:	Niche environme	ent and h	eritage	Cite	isea .		
Address:	4/460 church str			2150			
Phone: 04887	774501	E-mail:	cfreeman	@niche-eh.com			
Site Context	Information						
Land Form Pattern:	Steep Hills			Land Us	e: Min	ing	
Land Form Unit:	Slope			Vegetati	on: Ope	en Woodland	
Distance to Water (m):		rimary eport:	UG4 Additic	onal Survey Mo	olarben,	АСНА.	
How to get to the site:	Site recorded wi		arben Coal	Operations (M0	CO). Con	tact MCO for	
Other site information:	The shelter has identified, the cludrainage line an subsurface About	ose proxii d other si	mity to the o	verhang within es the likelihoo	the gully		



PAD located in Conglomerate sandstone outcrop with overhang and shelter. Shelter has a sandy floor with a depth greater than 30cm, extending into dripline and downslope of the shelter. No Aboriginal objects were identified within the PAD. Scarred Trees Features: Length of Width of Seat Poeth Pagazentth	Site contents information	open/closed site:	osed	Site condition	Good
Number of features feature (s) extent (m)				Scarred	Trees
Potential Archaeological Deposit Description: PAD located in Conglomerate sandstone outcrop with overhang and shelter. Shelter has a sandy floor with a depth greater than 30cm, extending into dripline and downslope of the shelter. No Aboriginal objects were identified within the PAD. Scarred Trees Features: Number of feature(s) feature(s) feature(s) extent (m) extent (m) 2.	Features:	Number of feature(s) feature (s)	_	Scar shape Tree Species
PAD located in Conglomerate sandstone outcrop with overhang and shelter. Shelter has a sandy floor with a depth greater than 30cm, extending into dripline and downslope of the shelter. No Aboriginal objects were identified within the PAD. Scarred Trees Number of feature(s) feature(s) feature(s) extent (m) extent (m)		1.8	2		
extending into dripline and downslope of the shelter. No Aboriginal objects were identified within the PAD. Scarred Trees Number of feature(s) feature(s) feature(s) extent (m) Scar Depth Regrowth (cm) (cm) Scar shape Tree Specients (cm)	Description:				_
features extent (m) extent (m) (cm) (cm) (cm)					I Trees
			f Width of	T.	
Description:	Features:	features "outuro(o	icatare (3)		Scar shape Tree Species
	2.	features "outuro(o	icatare (3)		Scar shape Tree Species

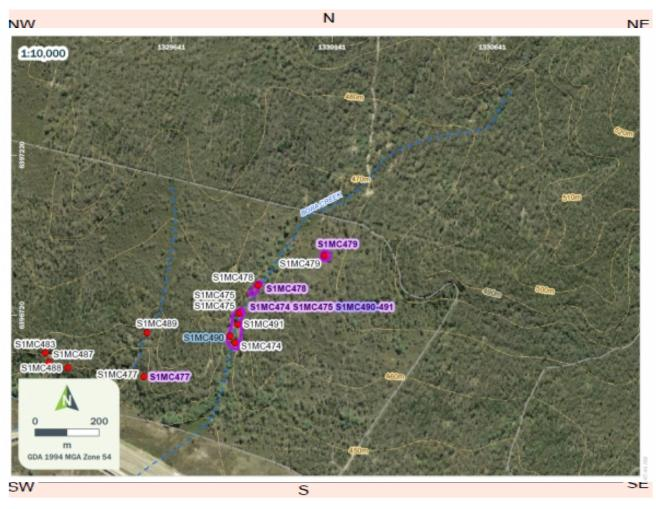
		Scarred Trees
Features:	Number of feature(s) Heature (s) feature (s) extent (m)	Scar Depth Regrowth (cm) Scar shape Tree Species
3.		
Description:		
		Scarred Trees
Features:	Number of feature(s) Heature (s) feature (s) feature (m)	Scar Depth Regrowth (cm) Scar shape Tree Species
4.		
Description:		
		Scarred Trees
Features:	Number of feature(s) feature (s) extent (m) Width of feature (s)	Scar Depth Regrowth (cm) (cm) Scar shape Tree Species
5.		
Description:		
Other Site Info: The shelter has a sandy floor. While no the gully to a drainage line and other sit present.	Aboriginal objects were identified, the close proxing tes, increases the likelihood that subsurface Aborig	nity to the overhang within ginal objects may be



Site photographs Description: S1MC490 shelter interior showing blockfall and leaf litter covering floor. S1MC490 facing north-east Description: Description: Description: Site restrictions Gender General Location Do you want to Restriction type: Restrict this site?: Why is this site restricted?: **Further information contact** Title Surname First name Organisation: Address: Phone: E-mail:



AHIMS site II	3 6-3-3792					Date reco	rded:	19-08-2021
Site Location	n Information S1MC491	1						
Easting: 7	63352		Northing:	6427422		Coordinates r	nust be	in GDA (MGA)
Horizontal A	ccuracy (m):	5						
Zone: 55		Location	on method:	Non-Dif	ferential	GPS		
Recorder Info		and submis	ssion of this form	n)				
Title	Surna	ame				First nam	ne	
Ms. Freen					Chelsea	<u> </u>		
Organisation:	Niche environme							
Address:	4/460 church str	eet parra	amatta nsw 2	2150				
Phone: 04887	774501	E-mail:	cfreeman	@niche-eh.	com			
Site Context	Information							
Land Form				Land	d Use:			
Pattern:	Steep Hills					Mining		
Land Form Unit:	Slope			Vege	etation:	Open Woodland		
Distance to Water (m):		rimary eport:	UG4 Additio	onal Survey	Moolarb	en, ACHA.		
How to get to the site:	Site recorded wi more information		olarben Coal	Operations	(MCO).	Contact MCO for		
Other site information:	While the floor of blockfall, areas a level. The site is number of sands artefacts.	at and do located	ownslope of t in a gully alc	the dripline ong Bora Cr	are relat eek and	ively contains a		



Potential Archaeological Deposit Pescription: PAD located in Conglomerate sandstone outcrop with overhang a extending into dripline and downslope of the shelter. No Aborigina	features 6	Length of feature(s) extent (m)	Width of feature (s) extent (m)	Scarred Scar Depth Regrowth (cm) (cm)	d Trees Scar shape Tree Species
Potential Archaeological Deposit Description: PAD located in Conglomerate sandstone outcrop with overhang a	features 6	feature(s) extent (m)	feature (s)		Scar shape Tree Species
Potential Archaeological Deposit Description: PAD located in Conglomerate sandstone outcrop with overhang a	and shelter. Shelt	2	4		
PAD located in Conglomerate sandstone outcrop with overhang a	and shelter Shelt				
	and shelter Shelte				
				Scarre	d Trees
Features:		Length of feature(s) extent (m)	Width of feature (s) extent (m)	Scar Depth Regrowth (cm) (cm)	Scar shape Tree Species
2.					
escription:					

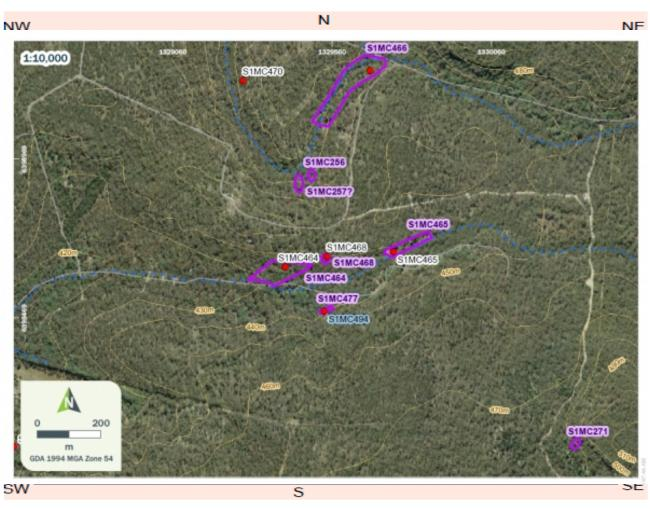
		Scarred Trees
Features:	Number of feature(s) feature (s) feature (s) extent (m) extent (m) Scar Depth (cm)	Regrowth (cm) Scar shape Tree Species
3.		
Description:		
		Scarred Trees
Features:	Number of feature(s) feature (s) feature (s) extent (m) extent (m)	Regrowth (cm) Scar shape Tree Species
4.		
Description:		
		Scarred Trees
Features:	Number of feature(s) feature (s) feature (s) extent (m) extent (m) Scar Depth (cm)	Regrowth (cm) Scar shape Tree Species
5.		
Description:		
	h minor to moderate blockfall, areas at and downslope of the dripl ully along Bora Creek and contains a number of sandstone overha	



Site photographs S1MC491, facing north-east Description: Description: Description: Description: Site restrictions Gender General Location Do you want to Restriction type: Restrict this site?: Why is this site restricted?: **Further information contact** Title Surname First name Organisation: Address: Phone: E-mail:

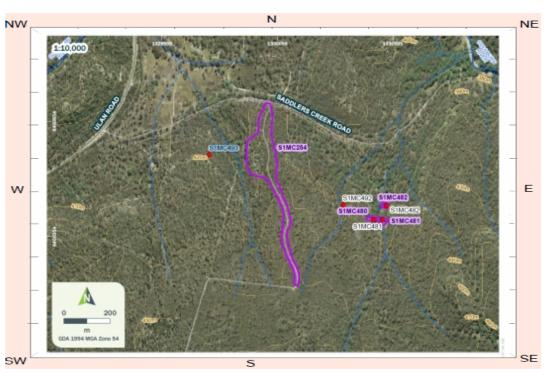


				_			
AHIMS site II) : 36-3-3793					Date recorded:	19-08-2021
Site Location	n Information	1					
Site name:	S1MC494						
Easting: 7	62943		Northing	<u>ı:</u> [6429187	Coordinates must be	in GDA (MGA)
5				' L	0423107	J	, ,
Horizontal A	ccuracy (m):	5					
Zone: 55		Location	on method	l:	Non-Differential GPS	3	
Recorder Info (The person responsible)			ssion of this fo	orm))	First name	
Ms. Freer	nan				Chelsea		
Organisation:	Niche environm	ent and h	neritage				
Address:	4/460 church st	reet parra	amatta nsw	ı 21	150		
-	77.4504	_			\		
Phone: 0488	774501	E-mail:	cfreema	ın@	niche-eh.com		
Site Context	Information						
Land Form Pattern:	Steep Hills				Land Use: Mini	ng	
Land Form	Didge				Vegetation:	n Waadland	
Unit:	Ridge	rimary			Оре	n Woodland	
Distance to Water (m):		eport:	UG4 Addi	tior	nal Survey Moolarben,	ACHA.	
How to get	Site recorded w	ithin Moc	olarben Coa	al C	Operations (MCO). Con	tact MCO for	
to the site:	more informatio	n.					
Other site	_			_	eline with a creek to the		
information:	and active drain	-		t. G	Graffiti damage evident	on the	
	Pariolo di tile III	ani oneile					



Site contents information	open/closed site: Closed	Site	condition:	Graffitti Damag
			Scarred	Trees
Features:	features feature(s) fea	idth of ature (s) (cm)	h Regrowth (cm)	Scar shape Tree Specie
1. Artefact	3 9.3	3		
Description:				
A small overhang is located immediately east of the	primary deposit and contains an artefact scatte	er.		
<u> </u>	primary deposit and contains an artefact scatte	er. 	Scarred	Trees
A small overhang is located immediately east of the	Number of Length of Wi		h Dogrowth	
A small overhang is located immediately east of the part of the pa	Number of Length of Wi	idth of Scar Dept (cm)	h Regrowth	Trees Scar shape Tree Specie
A small overhang is located immediately east of the particle. Features:	Number of Length of Wi feature(s) fea extent (m) ex	idth of Scar Dept (cm)	h Regrowth	

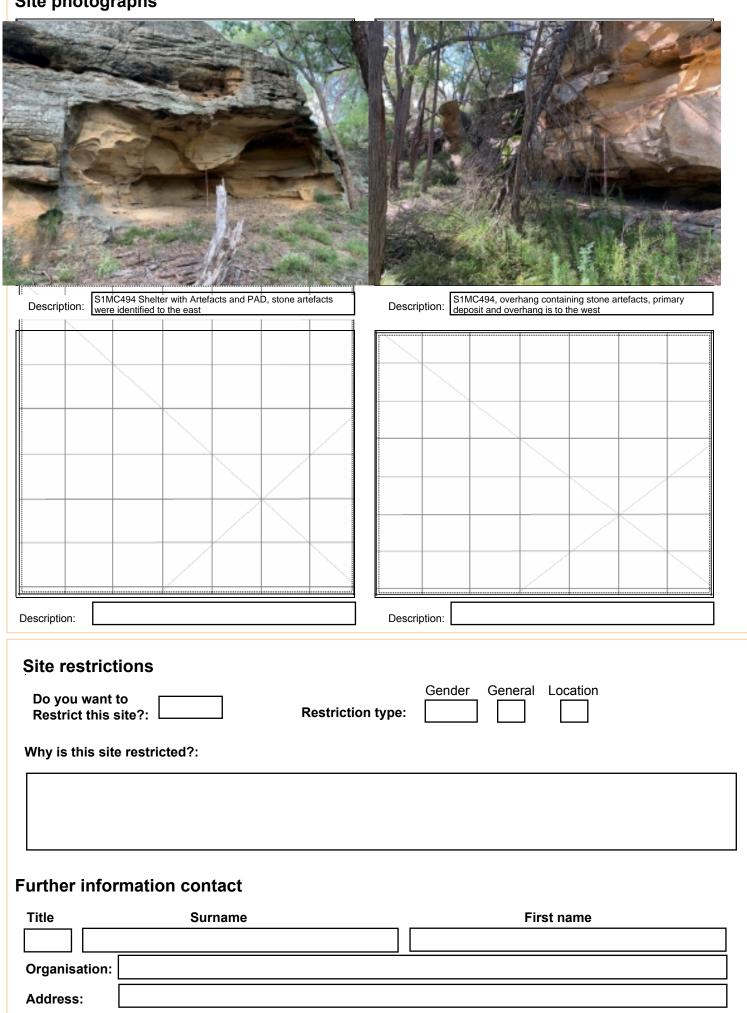
	Scarred Trees
Features:	Number of feature(s) feature (s) extent (m) extent (m) Scar Depth Regrowth (cm) Scar shape Tree Species
3.	
Description:	
	Scarred Trees
Features:	Number of feature(s) feature (s) extent (m) Expense Scar Depth Regrowth (cm) Scar Shape Tree Species
4.	
Description:	
	Scarred Trees
Features:	Number of feature(s) feature (s) extent (m) extent (m) Scar Depth Regrowth (cm) (cm) Scar shape Tree Species
5.	
Description:	
Other Site overhangs are located at b	ase of ridgeline with a creek to the north and active drainage line to the west. Graffiti
Info:	



Site photographs

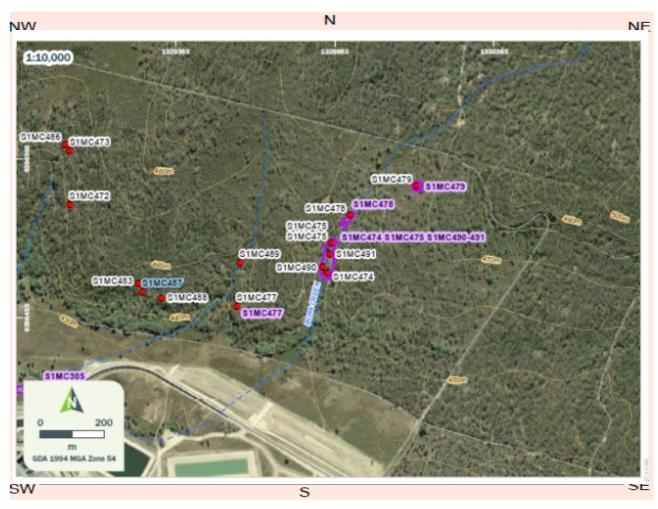
Phone:

E-mail:



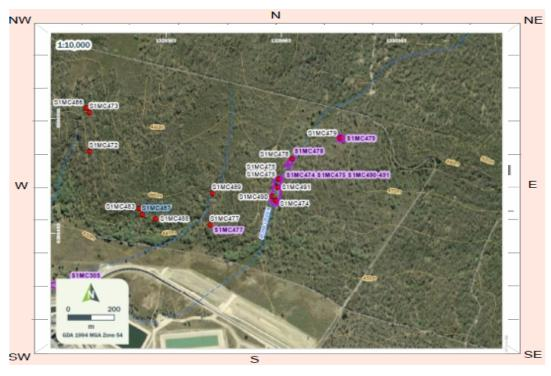


AHIMS site II	3 6-3-3794			Date recorded:	19-08-2021
Site Location	Information S1MC487				
Easting: 7	62776	Northing:	6427273	Coordinates must I	be in GDA (MGA)
Horizontal A	ccuracy (m): 5				
Zone: 55	Loca	tion method:	Non-Differentia	IGPS	
Recorder Info	Drmation le for the completion and sub	mission of this form	1)		
Title	Surname			First name	
Ms. Freen Organisation:	nan Niche environment and	heritage	Chelse	<u>a</u>	
Address:	4/460 church street pa	<u>-</u>	150		
Phone: 04887	774501 E-mai	cfreeman@	@niche-eh.com		
Site Context	Information				
Land Form Pattern:	Steep Hills		Land Use:	Mining	
Land Form Unit:	Slope		Vegetation:	Open Woodland	
Distance to Water (m):	100 Primary Report:	UG4 Additio	nal Survey Moolar	ben, ACHA.	
How to get to the site:	Site recorded within M more information.	oolarben Coal (Operations (MCO).	Contact MCO for	
Other site information:					



Site contents information	open/closed site: Close	ed	Site condition	1: Good
			Scarre	d Trees
Features:	Number of feature(s) extent (m)	Width of feature (s) extent (m)	Scar Depth Regrowth (cm) (cm)	Scar shape Tree Species
1. Habitation Structure	1 4	2		
Trabitation Structure				
			tural material was	
Description: Isolated overhang at the top of a section of ridge				d Trees
Description: Isolated overhang at the top of a section of ridgidentified. The shelter provides an alternative, p				
Description: Isolated overhang at the top of a section of ridgidentified. The shelter provides an alternative, p	Number of features	Width of feature (s)	Scarred Scar Depth Regrowth	
Description: Isolated overhang at the top of a section of ridgidentified. The shelter provides an alternative, p	Number of features	Width of feature (s)	Scarred Scar Depth Regrowth	d Trees Scar shape Tree Species

		Scarred Trees
Features:	Number of features Number of feature(s) feature (s) feature (s) extent (m)	Scar Depth Regrowth (cm) Scar shape Tree Species
3.		
Description:		
		Scarred Trees
Features:	Number of feature(s) feature (s) feature (m)	Scar Depth Regrowth (cm) (cm) Scar shape Tree Species
4.		
Description:		
		Scarred Trees
Features:	Number of feature(s) feature (s) feature (m)	Scar Depth Regrowth (cm) Scar shape Tree Species
5.		
Description:		
Other Site		
Info:		
_		



Site photographs General photo of site S1MC 487 facing east General photo of site S1MC 485 facing northeast Description: Description: Description: Description: Site restrictions Gender General Location Do you want to Restriction type: Restrict this site?: Why is this site restricted?: **Further information contact** Title Surname First name Organisation: Address: Phone: E-mail:



AHIMS site IE	36-3-3795				Date recorded:	19-08-2021
Site Location	Information	1				
Site name:	S1MC485					
Easting: 7	61982		Northing:	6428401	Coordinates must	be in GDA (MGA)
Horizontal Ad	ccuracy (m):	5				
Zone: 55		Locatio	on method:	Non-Differenti	al GPS	
Recorder Info		and submis	sion of this form	1)		
Title	Surn	ame			First name	
Ms. Freem				Chelse	ea	
Organisation:	Niche environme			150		
Address:	4/460 church str	еет рапа	imalia nsw z	130		
Phone: 04887	74501	E-mail:	cfreeman@	niche-eh.com		
Site Context	Information					
Land Form Pattern:	Steep Hills			Land Use:	Mining	
Land Form Unit:	Slope			Vegetation	: Open Woodland	
Distance to Water (m):		rimary eport:	UG4 Additio	nal Survey Moola	rben, ACHA.	
How to get to the site:	Site recorded wi		larben Coal (Operations (MCO). Contact MCO for	
Other site information:						

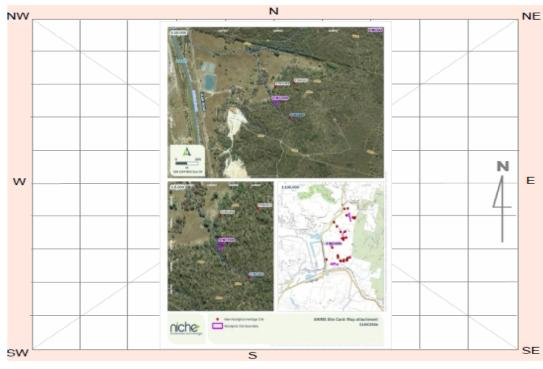
sw

Site contents information			Cito condition	
one contents information	open/closed site: C	osed	Site condition	1: Good
			Scarre	d Trees
Features:	Number of feature(extent (i	s) feature (s)	Scar Depth Regrowth (cm) (cm)	Scar shape Tree Species
Potential Archaeological Deposit	11	3		
Description:				
Continuous overhang with three conglomerate sandstr 2m in size. Shelters contain a sandy deposit. Recorde cm in some sections of the shelters.				
2m in size. Shelters contain a sandy deposit. Recorde			to be greater than 50	d Trees
2m in size. Shelters contain a sandy deposit. Recorde		osit which appears of Width of s) feature (s)	to be greater than 50	
2m in size. Shelters contain a sandy deposit. Recorde cm in some sections of the shelters.	d as PAD due to the depth of th	osit which appears of Width of s) feature (s)	Scarred Scar Depth Regrowth	
2m in size. Shelters contain a sandy deposit. Recorde cm in some sections of the shelters. Features:	d as PAD due to the depth of th	osit which appears of Width of s) feature (s)	Scarred Scar Depth Regrowth	d Trees Scar shape Tree Species
2m in size. Shelters contain a sandy deposit. Recorde cm in some sections of the shelters. Features:	d as PAD due to the depth of th	osit which appears of Width of s) feature (s)	Scarred Scar Depth Regrowth	
2m in size. Shelters contain a sandy deposit. Recorde cm in some sections of the shelters. Features:	d as PAD due to the depth of th	osit which appears of Width of s) feature (s)	Scarred Scar Depth Regrowth	

S

SE

		Scarred Trees
Features:	Number of feature(s) feature extent (m) extent ((s) (cm) (cm) Scar shape Tree Species
3.		
Description:		
		Scarred Trees
Features:	Number of Length of Width o feature(s) feature extent (m) extent ((s) (cm) (cm) Scar shape Tree Species
4.		
Description:		
		Scarred Trees
Features:	Number of Heature (s) Feature (extent (m) extent (n)	(s) (cm) (cm) Scar shape Tree Species
5.		
Description:		
Other Site Info:		
Site plan		
• •		



Site photographs General photo of site S1MC 485 facing east General photo of site S1MC 485, facing south Description: Description: General photo of site S1MC 485, facing north-east Description: Description: Site restrictions Gender General Location Do you want to Restriction type: Restrict this site?: Why is this site restricted?: **Further information contact** Title Surname First name Organisation: Address: Phone: E-mail:



AHIMS site II	36-3-3796			Date recorded:	19-08-2021	
Site Location Information Site name: S1MC478						
Easting: 7	63408	Northing:	6427548	Coordinates must b	pe in GDA (MGA)	
Horizontal A	ccuracy (m):	5				
Zone: 55	L	Location method:	Non-Differentia	I GPS		
Recorder Information (The person responsible for the completion and submission of this form)						
Title	Surnan	ne		First name		
Ms. Freen		nan Chelsea				
Organisation: [Niche environment and heritage				
Address:	4/460 church stree	et parramatta nsw 2	150			
Phone: 0488774501 E-mail: cfreeman@niche-eh.com						
Site Context Information						
Land Form Pattern:	Steep Hills		Land Use:	Mining		
Land Form Unit:	Stream Bank Vegetation: Open Woodland		Open Woodland			
Distance to Water (m):		Primary Report: UG4 Additional Survey Moolarben, ACHA.				
How to get to the site:	Site recorded within Moolarben Coal Operations (MCO). Contact MCO for more information.					
	more information.					
Other site information:						


sw

_			
Site contents information	open/closed site: Closed	Site condition: Good	
		Scarred Trees	
Features:	Number of features Number of feature(s) feature (sextent (m) feature (m)	, (OIII)	
1. Artefact	4 50 15		
Description:			
	Scarred Trees		
Features:	Number of feature(s) feature (s) extent (m) Width of feature (s) feature (s) extent (m)	, (OIII)	
2.			
Description:			

S

SE

_	
	Scarred Trees
Features:	Number of features Length of Width of feature (s) feature (s) extent (m) extent (m) Scar Depth Regrowth (cm) (cm) Scar shape Tree Species
3.	
Description:	
	Scarred Trees
Features:	Number of feature(s) feature(s) extent (m) feature(s) extent (m) feature(s) f
4.	
Description:	
	From
	Scarred Trees
Features:	Number of feature(s) Length of feature(s) feature(s) feature(m) Extent (m) Scar Depth Regrowth (cm) Scar shape Tree Species
5.	
Description:	
Cther Site	
Info:	
Site plan	



Site photographs S1MC478, facing south. The drainage line flows towards S1MC475. - sandstone chopper tool, tuff flake and quartz flakes. Description: Description: Description: Description: Site restrictions Gender General Location Do you want to Restriction type: Restrict this site?: Why is this site restricted?: **Further information contact** Title First name **Surname** Organisation: Address: Phone: E-mail:

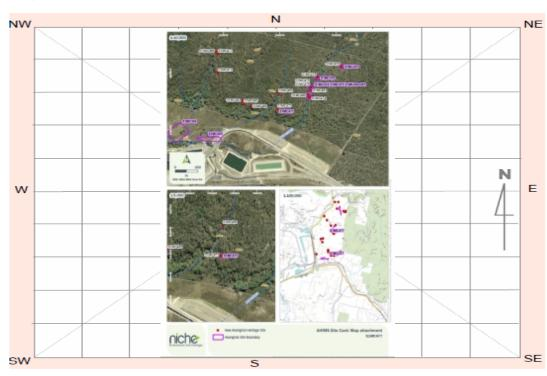


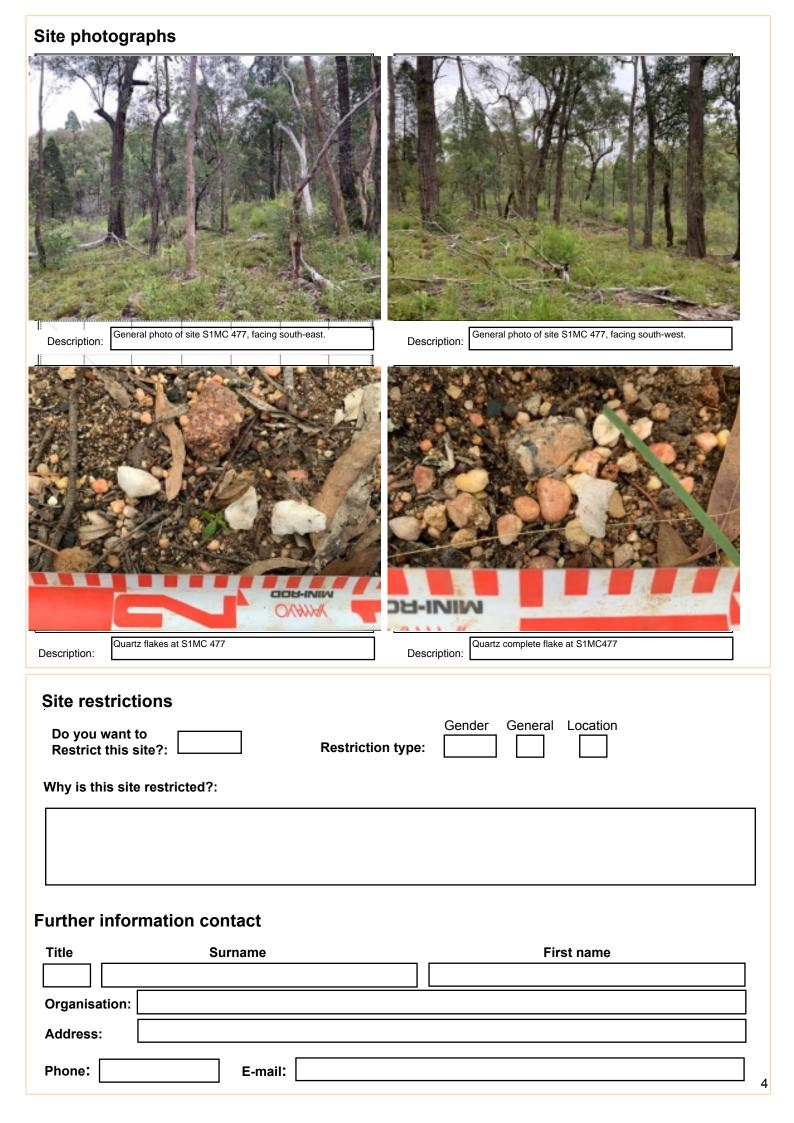
AHIMS site ID	36-3-3797					Date recorded	d: 19-08-2021
Site Location		1					
Site frame.	S1MC477	1				<u> </u>	
Easting: 70	62939		Northing:	642918	5	Coordinates mus	t be in GDA (MGA)
Horizontal Ad	ccuracy (m):	5					
Zone: 55		Location	on method:	Non-[Differential	GPS	
Recorder Info		and submis	ssion of this for	m)			
Title	Surna	ame				First name	
Ms. Freem		ant and h	o rito do		Chelsea		
Organisation: L	Niche environme		-	2150			
Phone: 04887	74501	E-mail:	cfreeman	@niche-e	h.com		
	_						
Site Context Land Form	Information						
Pattern:	Steep Hills			La	nd Use:	Mining	
Land Form Unit:	Slope			Ve	getation: [Open Woodland	
Distance to Water (m):		rimary eport:	UG4 Additi	onal Surve	ey Moolarb	en, ACHA.	
How to get to the site:	Site recorded wi		larben Coal	Operation	ns (MCO).	Contact MCO for	
Other site information:	Disturbed site du	ue to trac	ck.				

Site location map Ν NW NE Ν Е W New Aboriginal Heritage St Boundary SE sw

Site contents information	open/closed site: Clos	ed	Site condition	1: Disturbed
			Scarred	Trees
Features:	Number of feature(s) extent (m)	Width of feature (s) extent (m)	Scar Depth Regrowth (cm) (cm)	Scar shape Tree Species
1. Artefact	3 5	5		
Description:				
			Scarred	I Trees
Features:	Number of feature(s) extent (m)	Width of feature (s) extent (m)	Scar Depth Regrowth (cm) (cm)	Scar shape Tree Species
2.				
Description:				

	Scarred Trees
Features:	Number of feature(s) feature (s) extent (m) Feature (s) feature (s) extent (m) Feature (s)
3.	
Description:	
	Scarred Trees
Features:	Number of feature(s)
4.	
Description:	
	Scarred Trees
Features:	Number of feature(s) feature(s) extent (m) extent (m) Length of Width of feature (s) feature (s) extent (m) Scar Depth Regrowth (cm) Scar shape Tree Species
5.	
Description:	
Other Cite Districted site due to the	
Other Site Disturbed site due to track Info:	ς.

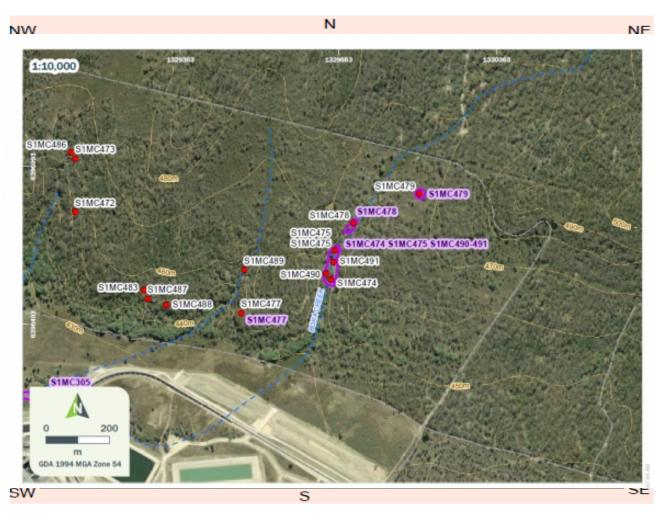






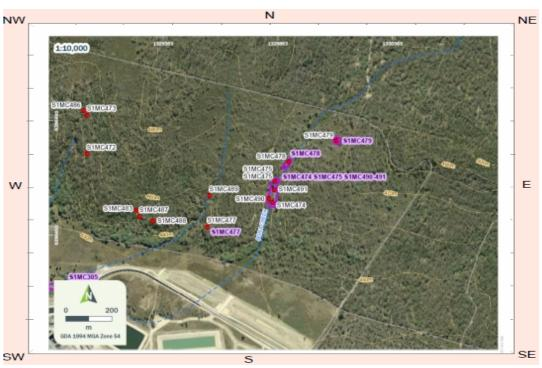
AHIMS site I	36-3-3798					Date recorded:	19-08-2021
Site Location	n Information S1MC473	1					
Easting: 7	62525		Northing:	6427700		Coordinates must be	e in GDA (MGA)
Horizontal A	ccuracy (m):	5					
Zone: 55		Location	on method:	Non-Diffe	erential GPS	3	
Recorder Info		and submis	ssion of this forr	n)			
Title	Surn	ame			21.1	First name	
Ms. Freen Organisation:	Niche environm	ent and h	neritage		Chelsea		
Address:	4/460 church str			2150			
Phone: 04887	774501	E-mail:	cfreeman	@niche-eh.c	om		
Site Context	Information						
Land Form Pattern:	Steep Hills			Land	Use: Mini	ng	
Land Form Unit:	Stream Channe			Veget	ation: Ope	n Woodland	
Distance to Water (m):		rimary eport:	UG4 Additio	onal Survey I	Moolarben, A	АСНА.	
How to get to the site:	Site recorded wi		olarben Coal	Operations (MCO). Con	tact MCO for	
Other site information:	Rockshelter app have formed a s and waterholes. pockets between	heltered Coarse	gully, centre to medium g	ed on a drain	age line with	n water	

Site location map



1. Potential Archaeological Deposit Description: Conglomerate sandstone outcrop with overhang and shelter, with red ironstone and yellow sandstone horizontal bedding. Substantial blockfall indicate there was originally a larger overhang and shelter. Rocky deposit with iron rich soils and quartz pebbles with a deposit approximal 20 cm. Scarred Trees Features: Length of Width of Sear Posth Pageworth	Site contents information	open/closed site: Clos	sed	Site condition	Good
Number of features feature(s) extent (m) feature(s) extent (m)				Scarred	Trees
Potential Archaeological Deposit Description: Conglomerate sandstone outcrop with overhang and shelter, with red ironstone and yellow sandstone horizontal bedding. Substantial blockfall indicate there was originally a larger overhang and shelter. Rocky deposit with iron rich soils and quartz pebbles with a deposit approximal 20 cm. Scarred Trees Number of feature(s) feature(s) feature(s) extent (m) (cm) Scar shape Tree Specie 2.	Features:	features feature(s)	feature (s)		Scar shape Tree Species
Conglomerate sandstone outcrop with overhang and shelter, with red ironstone and yellow sandstone horizontal bedding. Substantial blockfall indicate there was originally a larger overhang and shelter. Rocky deposit with iron rich soils and quartz pebbles with a deposit approximal 20 cm. Scarred Trees Number of features Number of feature(s) feature(s) feature(s) extent (m) extent (m) Scar Depth Regrowth (cm) (cm) Scar shape Tree Specie		10	2		
Features: Number of features Number of features Number of feature (m) 2. Length of with iron rich soils and quartz pebbles	Description:				
features feature(s) feature (s) extent (m) feature (s) (cm) (cm) Scar shape Tree Specie				Scarred	
					l Trees
Description:	Features:	features feature(s)	feature (s)	Scar Depth Regrowth	
	2.	features feature(s)	feature (s)	Scar Depth Regrowth	Trees Scar shape Tree Species

					Scarre	d Trees
Features:		Number of features	Length of feature(s) extent (m)	Width of feature (s) extent (m)	Scar Depth Regrowth (cm) (cm)	Scar shape Tree Species
3.						
Description:						
					Scarre	d Trees
Features:		Number of features	reature(s)	Width of feature (s) extent (m)	Scar Depth Regrowth (cm) (cm)	Scar shape Tree Species
4.						
Description:						
					Scarre	d Trees
Features:		Number of features	Length of feature(s) extent (m)	Width of feature (s) extent (m)	Scar Depth Regrowth (cm) (cm)	Scar shape Tree Species
5.						
Description:						
	helter approx. >20m(w) x 2.3m(d) x 5.6m th water and waterholes. Coarse to medi					



Site photographs



Description:

: General photo of S1MC473, facing east

General photo of S1MC473 , facing north-east



Description:

Source of yellow oxide from S1MC473



Description:

Yellow oxideeroding onto floor of shelter at S1MC473

Site restrictions

Do you want to Restrict this site?:	Restriction type:	Gender General	Location
Why is this site restricted?:			

urther	information contact	
Title	Surname	First name
Organisa	ation:	
Address	:	
Phone:	E-mail:	

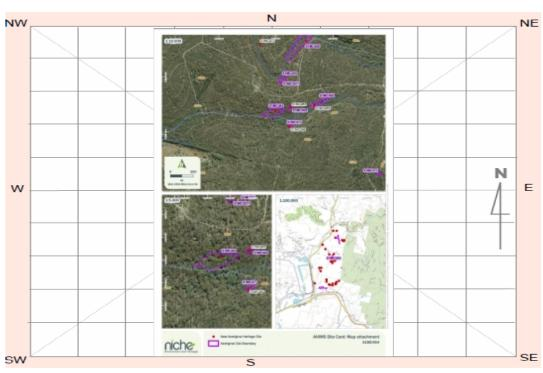


				_			
AHIMS site II) : 36-3-3799					Date recorded:	19-08-2021
							_
Site Location	n Information	า					
Site name:	S1MC464						
	200047		Northing:	0.400004		Coordinates must be	in GDA (MGA)
Easting: 7	62817		———	6429321			
Horizontal A	ccuracy (m):	5					
Zone: 55		Location	on method:	Non-D	ifferential GF	PS .	
Recorder Info (The person responsible)			ssion of this for	m)		First name	
Ms. Freer		unio			Chelsea	T HOL Hamo	
Organisation:	Niche environm	ent and h	neritage				
Address:	4/460 church str		-	2150			
Address.							
Phone: 0488	774501	E-mail:	cfreeman	@niche-eh	.com		
Site Context	Information						
Land Form				Lan	d Use:		
Pattern:	Steep Hills				Mir	ning	
Land Form Unit:	Flat			Veg	etation: Op	en Forest	
Distance to Water (m):		rimary eport:	UG4 Addition	onal Surve	y, Moolarben	NSW, ACHA	
. ,		_					
How to get to the site:	Site recorded w more informatio		olarben Coal	Operations	s (MCO). Co	ntact MCO for	
	more imorriado	11.					
Other site	Stone artefacts that have been			-			
information:	sheetwash.	aistaibet	aby verilole i	novement,	vegetation t	noaranoe anu	

Site location map Ν NW NE Ν Е W New Aboriginal Heritage Site Aboriginal Site Boundary SE sw S

1. Artefact	Site contents information	open/closed site: Open	Site condition: Disturbed
Number of features sextent (m) feature(s) extent (m) feature(s) feature(s) feature(s) extent (m) feature(s) fe			Scarred Trees
Artefact Description: Artefact assemblage contains range of raw material types common to Ulan and Moolarben region including quartz, tuff, chert and fossilised wood. Artefact types include cores, broken tools, complete and broken flakes. Assemblage includes example of bipolar, blade and microblade reduction techniques. Scarred Trees Number of feature(s) feature(s) feature(s) extent (m) (cm) (cm) Scar shape Tree Species 2. Scar Depth Regrowth (cm) (cm) (cm) Scar shape Tree Species	Features:	features feature(s) feat	ture (s) (cm) (cm) Scar shape Tree Species
Artefact assemblage contains range of raw material types common to Ulan and Moolarben region including quartz, tuff, chert and fossilised wood. Artefact types include cores, broken tools, complete and broken flakes. Assemblage includes example of bipolar, blade and microblade reduction techniques. Scarred Trees Number of features feature(s) feature(s) extent (m) extent (m) Scar Depth Regrowth (cm) (cm) Scar shape Tree Species extent (m)		28 145 40	
fossilised wood. Artefact types include cores, broken tools, complete and broken flakes. Assemblage includes example of bipolar, blade and microblade reduction techniques. Scarred Trees Features: Number of features feature(s) extent (m) extent (m) 2. Scar Depth Regrowth (cm) (cm) Scar shape Tree Species extent (m)	Description:		
2. Scar shape Tree Species extent (m) extent (m) Scar shape Tree Species	fossilised wood. Artefact types include cores, brok		
	fossilised wood. Artefact types include cores, brok		e includes example of bipolar,
Description:	fossilised wood. Artefact types include cores, brobblade and microblade reduction techniques.	ken tools, complete and broken flakes. Assemblage Number of Length of Wic features feature(s) feat	Scarred Trees dth of ture (s) (cm) (cm) Scar shape Tree Species
	fossilised wood. Artefact types include cores, brobblade and microblade reduction techniques. Features:	ken tools, complete and broken flakes. Assemblage Number of Length of Wic features feature(s) feat	Scarred Trees dth of ture (s) (cm) (cm) Scar shape Tree Species

	Scarred Trees
Features:	Number of feature(s) feature (s) extent (m) extent (m) Scar Depth Regrowth (cm) Scar shape Tree Species
3.	
Description:	
	Scarred Trees
Features:	Number of feature(s) feature (s) extent (m) extent (m) Scar Depth Regrowth (cm) Scar shape Tree Species
4.	
Description:	
	Scarred Trees
Features:	Number of feature(s) feature (s) extent (m) extent (m) Scar Depth Regrowth (cm) (cm) Scar shape Tree Species
5.	
Description:	
Other Cite Stone artefacts are visit	Ne over a 115 m by 40 m area in quartz sands that have been disturbed by vehicle movement
Other Site Info: Stone artefacts are visit vegetation clearance at	ole over a 145 m by 40 m area in quartz sands that have been disturbed by vehicle movement, and sheetwash.

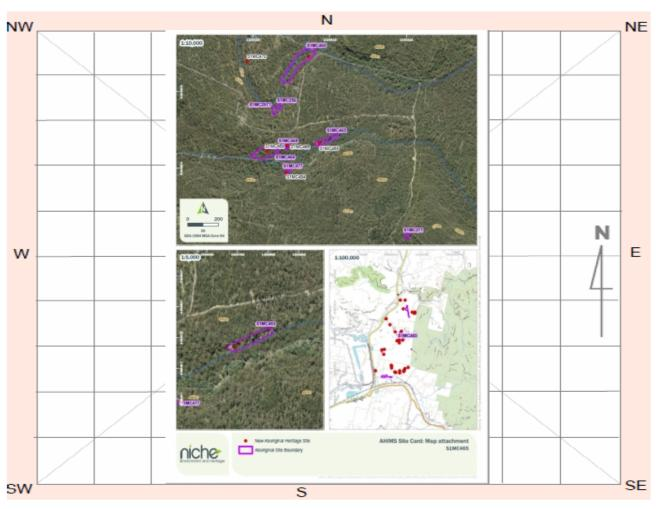


Site photographs General location of S1MC464 in Open Depression. Drainage into S1MC464. Description: Description: IFRAO 10 cm Stone artefacts identified in S1MC464. Stone artefacts identified in S1MC464. Description: Description: Site restrictions Gender General Location Do you want to Restriction type: Restrict this site?: Why is this site restricted?: **Further information contact** Title First name Surname Organisation: Address: Phone: E-mail:



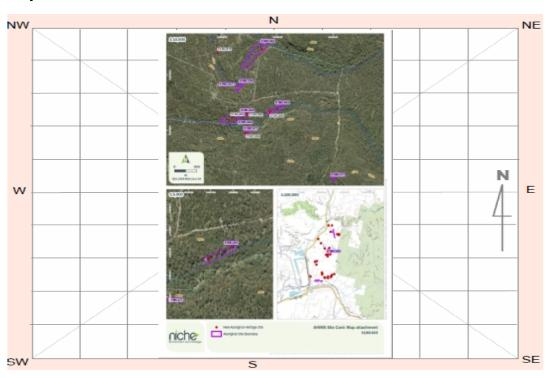
AHIMS site I	36-3-3800					Date recorded:	19-08-2021
Site Location	n Information S1MC465	1					
Easting: 7	63147		Northing:	6429384		Coordinates must be	e in GDA (MGA)
Horizontal A	ccuracy (m):	5					
Zone: 55		Locatio	on method:	Non-Diffe	ential GPS	6	
Recorder Info		and submis	ssion of this form	n)			
Title Ms. Freen	Surn	ame				First name	
Ms. Freen Organisation:	Niche environm	ent and h	neritage		nelsea		
Address:	4/460 church str			2150			
Phone: 04887	774501	E-mail:	cfreeman	@niche-eh.co	m		
Site Context	Information						
Land Form Pattern:	Steep Hills			Land U	Jse: Min	ing	
Land Form Unit:	Flat			Vegeta	tion: Ope	en Forest	
Distance to Water (m):		rimary eport:	UG4 Additio	onal Survey, M	loolarben	NSW, ACHA	
How to get to the site:							
Other site information:	Stone artefacts by vegetation cl 200 m east of si	earance a	and sheetwa				

Site location map



Number of feature(s) extent (m)	Width of feature (s) extent (m)	Scarred Scar Depth Regrowth (cm) (cm)	d Trees Scar shape Tree Species
Number of feature(s)	feature (s)		Scar shape Tree Species
11 130	80		
		Scarred	d Trees
Number of feature(s) extent (m)	Width of feature (s) extent (m)	Scar Depth Regrowth (cm) (cm)	Scar shape Tree Species
130	80		
		i	
	Number of feature(s) extent (m)	Number of feature(s) feature (s) extent (m)	features feature(s) feature (s) extent (m) extent (m)

	Scarred Trees
Features:	Number of features Length of width of feature(s) feature (s) extent (m) Extent (m) Scar Depth Regrowth (cm) Scar shape Tree Species
3.	
Description:	
	Scarred Trees
Features:	Number of features Length of width of feature(s) Scar Depth Regrowth (cm) Scar shape Tree Species Scar Shap
4.	
Description:	
	Scarred Trees
Features:	Number of features Scar Depth Regrowth (cm) Scar shape Tree Species extent (m) extent (m)
Features:	Scarred Trees Number of Length of Width of features feature(s) feature (s) Scar Depth Regrowth (cm) (cm) Scar shape Tree Species
Features:	Scarred Trees Number of Length of Width of features feature(s) feature (s) Scar Depth Regrowth (cm) (cm) Scar shape Tree Species
Features:	Scarred Trees Number of Length of Width of features feature(s) feature (s) Scar Depth Regrowth (cm) (cm) Scar shape Tree Species
Features: 5 Description:	Scarred Trees Number of Length of Width of features feature(s) feature (s) Scar Depth Regrowth (cm) (cm) Scar shape Tree Species

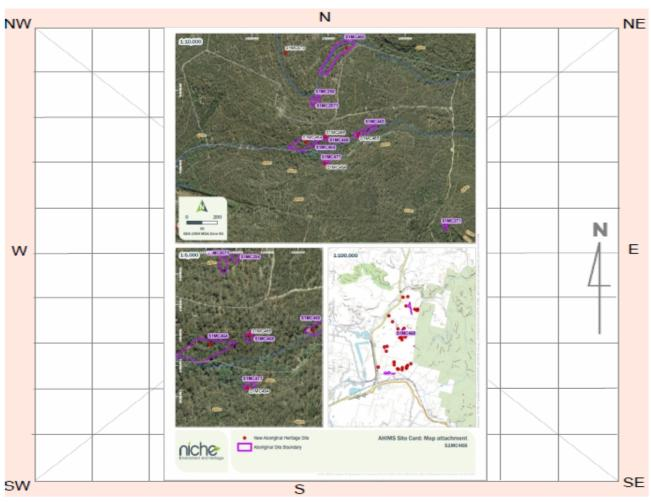


Site photographs FRAO 10 cm General location of S1MC465. Stone artefacts identified at S1MC465. Description: Description: Stone artefacts identified at S1MC465. Stone artefacts identified at S1MC465. Description: Description: Site restrictions Gender General Location Do you want to Restriction type: Restrict this site?: Why is this site restricted?: **Further information contact** Title First name Surname Organisation: Address: Phone: E-mail:



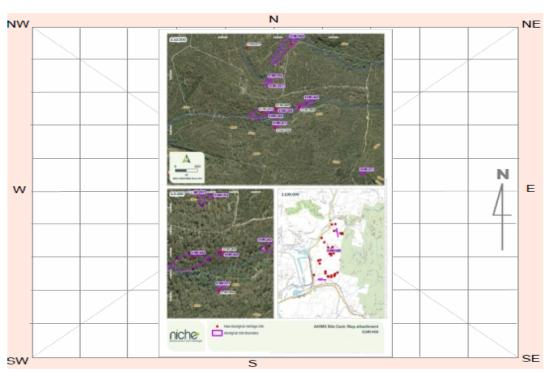
AHIMS site ID	36-3-3801					Date recorded:	19-08-2021
Site Location	Information	1					
Site name:	S1MC468						
Easting: 7	62942		Northing:	6429358		Coordinates must b	e in GDA (MGA)
Horizontal Ac	ccuracy (m):	5					
Zone: 55		Location	on method:	Non-Differenti	al GPS		
Recorder Info		and submis	ssion of this forn	n)			
Title	Surna	ame				First name	
Ms. Freem	nan			Chelse	ea		
Organisation:	Niche environme						
Address:	4/460 church str	eet parra	amatta nsw 2	2150			
Phone: 04887	74501	E-mail:	cfreeman	@niche-eh.com			
Site Context	Information						
Land Form Pattern:	Steep Hills			Land Use:	Minin	g	
Land Form Unit:	Stream Bank			Vegetation	Open	Woodland	
Distance to Water (m):	100	rimary eport:	UG4 Additio	onal Survey Moola	arben, A	CHA.	
How to get to the site:	Site recorded wi more information		olarben Coal	Operations (MCO). Conta	act MCO for	
Other site information:	open depressior drainage line rur	n, 60 m e ns west/e	east of S1MC east approxin	along the base of a 464 and 170 m w nately 80m to the te due to its proxir	vest of S south o	S1MC 465. A	

Site location map



ite contents information	open/closed site:	Closed	Site condition	1: Good
			Scarre	d Trees
Features:	Number of features feat	ngth of Width of ture(s) feature (s) ent (m) extent (m)	Scar Depth Regrowth (cm) (cm)	Scar shape Tree Species
1. Artefact	2 1	5 20		
Description: Two artefacts were identified in the PAD of shelter, and artefacts locate approximately 400 mm at the driplin with ironstone banding, 6m (w) x 1.5m (h).				
Artefacts locate approximately 400 mm at the driplin			ate sandstone overhang	d Trees
Two artefacts were identified in the PAD of shelter, a Artefacts locate approximately 400 mm at the driplin	ne, continuing downslope to the dra Number of features feat		ate sandstone overhang	
Two artefacts were identified in the PAD of shelter, a Artefacts locate approximately 400 mm at the driplin with ironstone banding, 6m (w) x 1.5m (h).	Number of features external parts.	ainage line. Conglomera ngth of Width of ture(s) feature (s)	Scarred Scar Depth Regrowth	d Trees Scar shape Tree Specie

	Scarred Trees
Features:	Number of feature(s) feature (s) extent (m) feature (s) feature (s) extent (m) feature (s)
3.	
Description:	
	Scarred Trees
Features:	Number of features Length of Width of feature (s) feature (s) extent (m) extent (m)
4.	
Description:	
	Scarred Trees
Features:	Number of feature(s) feature (s) feature (s) extent (m) extent (m) Scar Depth Regrowth (cm) Scar shape Tree Species
5.	
Description:	
	of sandstone, along the base of a ridgeline in an open depression, 60 m east of S1MC 464 and 170 m drainage line runs west/east approximately 80m to the south of the overhang. Likely a place utilised nity to other sites.



Site photographs



Description:

General shot of rock shelter S1MC468, facing north.

Description:

PAD within shelter S1MC468, facing north.



Description:

Stone artefacts identified within dripline of S1MC468.



Description:

View from site S1MC468 facing south.

Site restrictions

Do you want to Restrict this site?:	Restriction type:	Gender General	Location
Why is this site restricted?:			

F

urther	information contact	
Title	Surname	First name
Organisa	ation:	
Address		
Phone:	E-mail:	

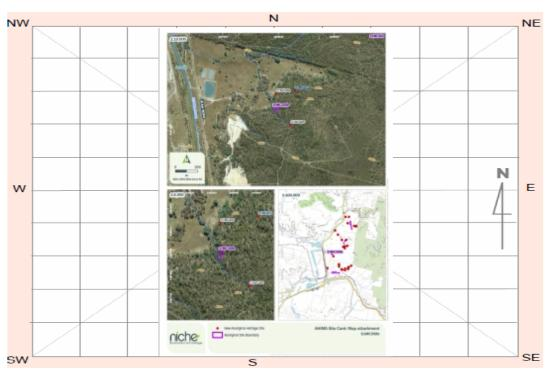


AHIMS site I	36-3-3802					Date recorded:	19-08-2021
Site Location	Information S1MC471	1					
Easting: 7	62003		Northing:	6428711		Coordinates must be	e in GDA (MGA)
Horizontal A	ccuracy (m):	5					
Zone: 55		Locatio	on method:	Non-Diffe	rential GPS	3	
Recorder Info		and submis	ssion of this form	n)			
Title Ms. Freen	Surn	ame			nelsea	First name	
Organisation:	Niche environme	ent and h	eritage		leisea		
Address:	4/460 church str			2150			
Phone: 04887	774501	E-mail:	cfreeman	@niche-eh.co	m		
Site Context	Information						
Land Form Pattern:	Steep Hills			Land l	Jse: Mini	ng	
Land Form Unit:	Slope			Vegeta	tion: Ope	n Woodland	
Distance to Water (m):		rimary eport:	UG4 Additio	onal Survey M	oolarben,	АСНА.	
How to get to the site:	Site recorded wi		larben Coal	Operations (N	ICO). Con	tact MCO for	
Other site information:	Animal burrowin Registered Abor sit in the shelter	riginal Pa					

Site location map Ν NW NE Ν Е W New Aboriginal Heritage Sit Exercises and haritages SE sw

Site contents information	open/closed site: Closed	Site condition: Good
		Scarred Trees
Features:	Number of feature(s) features extent (m) Width	e (s) (cm) (cm) Scar shape Tree Species
Potential Archaeological Deposit	1 1	
Description:		
Features:	Number of Length of Width features feature(s) feature	(cm) (cm) Scar shape Tree Species
Features:	Number of .	of Scar Depth Regrowth (cm) (cm) Scar shape Tree Species
Features: 2.	features feature(s) feature	of Scar Depth Regrowth (cm) (cm) Scar shape Tree Species
	features feature(s) feature	of Scar Depth Regrowth (cm) (cm) Scar shape Tree Species

Features: Number of features	_	
Features: Number of features of feature (s) extent (m) extent (m) extent (m) Scarred Trees Scar Depth Regrowth (cm) (cm) Scar Shape Tree Specifeature (s) extent (m) Length of feature (s) extent (m) Description: Features: Number of feature (s) feature (s) extent (m) Eature (s) extent (m) Scar Depth Regrowth (cm) (cm) Scar Depth Regrowth (cm) Scar Depth R		
Description: Scarred Trees	Features:	features rodial o(c) rodial o (c) (cm) (cm)
Features: Number of features Scarred Trees	3.	
Features: Number of features Features Scar Depth Regrowth (cm) Scar shape Tree Specifications	Description:	
Features: Number of features		
4		Scarred Trees
Description: Scarred Trees	Features:	Number of feature(s) feature (s) extent (m) extent (m) Scar Depth Regrowth (cm) (cm) Scar shape Tree Species
Features: Number of Length of feature(s) feature		
Features: Number of features Length of feature (s) feature (s) extent (m) Ex	Description:	
Features: Number of features Length of feature (s) feature (s) extent (m) Ex		
Scar shape Tree Specificatures features feature(s) fea		Scarred Trees
Description: Other Site Animal burrowing evident within shelter. The representative of the Registered Aboriginal Parties present stated that was	Features:	features feature(s) feature (s) (cm) (cm) Scar shape Tree Species
Other Site Animal burrowing evident within shelter. The representative of the Registered Aboriginal Parties present stated that was	5.	
Longuah angga ta git in the shelter	Description:	
Longuah angga ta git in the shelter		
Longuah angga ta git in the shelter		
Languah angga ta git in the chalter	Other Site Animal burrowing evide	nt within shelter. The representative of the Registered Aboriginal Parties present stated that was
IIIIO.	Info:	

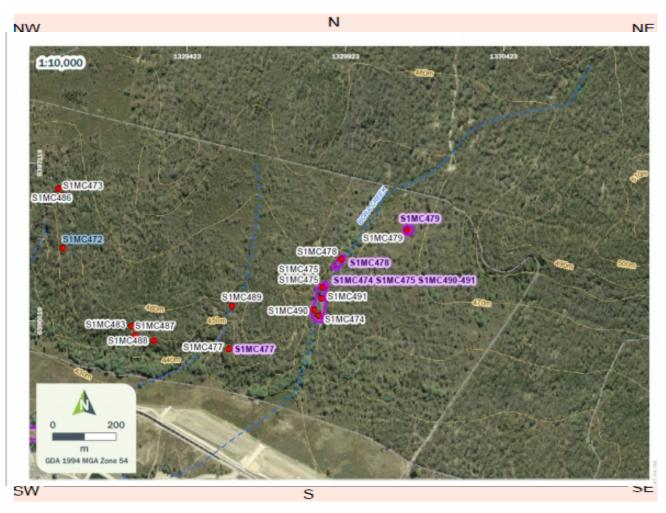


Site photographs General shot of S1MC471, facing north-west. Weathering along internal blockfall of S1MC471. Description: Description: Weathering along internal blockfall of S1MC471. Description: Description: Site restrictions Gender General Location Do you want to Restriction type: Restrict this site?: Why is this site restricted?: **Further information contact** Title **Surname** First name Organisation: Address: Phone: E-mail:



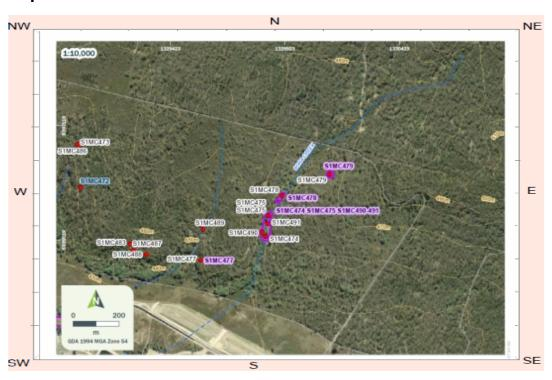
AHIMS site ID	36-3-3803					Date recorded:	19-08-2021
Site Location	Information S1MC472	1					
Easting: 7	62533	Northing	64275	32		Coordinates must b	pe in GDA (MGA)
Horizontal Ad	ccuracy (m):	5					
Zone: 55		Location method	d: Non	-Differential	I GPS		
Recorder Info		and submission of this fo	orm)				
Title	Surna	ame		7 [First name	
Ms. Freem		ant and haritage		Chelsea	a		
Organisation: Address:	Niche environme	eet parramatta nsw	v 2150				
			ın@niche-	eh.com			
Site Context	Information						
Land Form Pattern:	Steep Hills		L	and Use:	Minin	ng	
Land Form Unit:	Ridge		v	egetation:	Open	n Woodland	
Distance to Water (m):		eport: UG4 Addi	itional Sur	vey Moolart	ben, A	CHA.	
How to get to the site:	Site recorded wi more information	thin Moolarben Coa	al Operatio	ons (MCO).	Conta	act MCO for	
Other site information:	through caverno burrowing Fiss	rox. 6.5m(w) x 2.3r rus weathering, bloo suring running diagong. Veins of ironsto e wash.	ckfall and onally and	undermining vertically th	g due hrough	to wombat n	


Site location map



Site contents information	open/closed site:	Closed	Site condition	: Good
			Scarred	Trees
Features:	Number of features features extent	e(s) feature (s)	Scar Depth Regrowth (cm) (cm)	Scar shape Tree Species
1. Artefact	1 2	1		
Description: Conglomerate sandstone outcrop with shelter, w sloped floor that has been disturbed by wombat I				
Conglomerate sandstone outcrop with shelter, w				Trees
Conglomerate sandstone outcrop with shelter, w sloped floor that has been disturbed by wombat l		nination and flaked of Width of e(s) feature (s)	platform	
Conglomerate sandstone outcrop with shelter, w sloped floor that has been disturbed by wombat l	burrowing. 1 quartz flake with feather terr Number of features features	nination and flaked of Width of e(s) feature (s)	Scarred Scar Depth Regrowth	Trees Scar shape Tree Species
Features: 2.	burrowing. 1 quartz flake with feather terr Number of features features	nination and flaked of Width of e(s) feature (s)	Scarred Scar Depth Regrowth	

	Scarred Trees
Features:	Number of features Length of Width of feature (s) feature (s) extent (m) extent (m) Scar Depth Regrowth (cm) (cm) Scar shape Tree Species
3.	
Description:	
	Scarred Trees
Features:	Number of feature(s) feature (s) feature (s) extent (m) extent (m) Feature (m)
4.	
Description:	
	Scarred Trees
Features:	Number of features Length of feature (s) Scar Depth Regrowth (cm) Scar shape Tree Species Scar Shape T
5.	
Description:	
Other Site Info: Rockshelter approx. 6.5m(w) x 2.3m(c due to wombat burrowing. Fissuring and discolouration of sandstone through) x 2.4m(h) in size. Formed through cavernous weathering, blockfall and undermining unning diagonally and vertically through horizontal bedding. Veins of ironstone this ironstone wash.





Site	rag	etri	icti	Λn	9

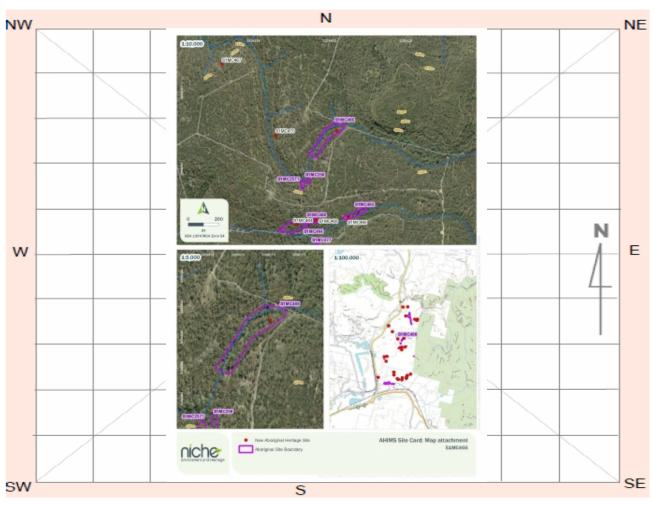
Do you want to Restrict this site?:	Restriction type:	Gender General	Location
Why is this site restricted?:			

urther	information contact	
Title	Surname	First name
Organisa	ation:	
Address	:	
Phone:	E-mail:	



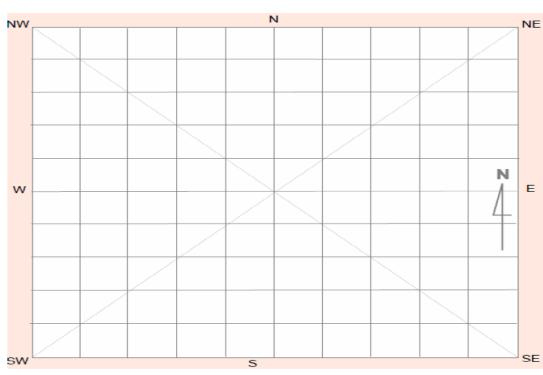
Site Location Information Site name: S1MC466 Easting: 763003 Northing: 6429918 Coordinates must be in GDA (MGA) Horizontal Accuracy (m): 5 Zone: 55 Location method: Non-Differential GPS Recorder Information (The person responsible for the completion and submission of this form) Title Surname First name Ms. Freeman Chelsea Organisation: Niche environment and heritage Address: 4/460 church street parramatta nsw 2150 Phone: 0488774501 E-mail: cfreeman@niche-eh.com Site Context Information Land Form Pattern: Steep Hills Land Use: Mining Unit: Use Hills Land Survey Moolarben, ACHA. How to get to the site: Site recorded with Moolarben Coal Operations (MCO). Contact MCO for more information Other site information: Artefact reduction techniques evident in the assemblage include blade and microblade, bipolar and non-determinate reduction.	AHIMS site II	36-3-3804]			Date recorded:	15-09-2021
Site name: Easting: 763003 Northing: 6429918 Coordinates must be in GDA (MGA) Horizontal Accuracy (m): 5 Zone: 55 Location method: Non-Differential GPS Recorder Information (The person responsible for the completion and submission of this form) Title Surname First name Ms. Freeman Chelsea Organisation: Niche environment and heritage Address: 4/460 church street parramatta nsw 2150 Phone: 0488774501 E-mail: cfreeman@niche-eh.com Site Context Information Land Form Pattern: Steep Hills Land Use: Mining Unit: Stream Channel Vegetation: Open Woodland Unit: Stream Channel Distance to Water (m): UG4 Additional Survey Moolarben, ACHA. How to get to the site: Site recorded with Moolarben Coal Operations (MCO). Contact MCO for more information Artefact reduction techniques evident in the assemblage include blade and microblade binder and non-determinate reduction.					_				
Easting: 763003 Northing: 6429918 Coordinates must be in GDA (MGA) Horizontal Accuracy (m): 5 Zone: 55 Location method: Non-Differential GPS Recorder Information (The person responsible for the completion and submission of this form) Title Surname First name Ms. Freeman Chelsea Organisation: Niche environment and heritage Address: 4/460 church street parramatta nsw 2150 Phone: 0488774501 E-mail: cfreeman@niche-eh.com Site Context Information Land Form Steep Hills Land Use: Mining Unit: Stream Channel Vegetation: Open Woodland Distance to Water (m): 30 Primary Report: UG4 Additional Survey Moolarben, ACHA. How to get to the site: Site recorded with Moolarben Coal Operations (MCO). Contact MCO for more information Artefact reduction techniques evident in the assemblage include blade and microblade binolar and non-determinate reduction.	Site Location	n Information	1						
Horizontal Accuracy (m): Zone: 55	Site name:	S1MC466							
Recorder Information (The person responsible for the completion and submission of this form) Title Surname First name Ms. Freeman Chelsea Organisation: Niche environment and heritage Address: 4/460 church street parramatta nsw 2150 Phone: 0488774501 E-mail: cfreeman@niche-eh.com Site Context Information Land Form Pattern: Steep Hills Land Use: Mining Land Form Unit: Stream Channel Vegetation: Open Woodland Distance to Water (m): How to get to the site: Site recorded with Moolarben Coal Operations (MCO). Contact MCO for more information Other site Artefact reduction techniques evident in the assemblage include blade and miscapliated, bijnelar and non-determinate reduction.	Easting: 7	63003		Northing:	6429918	3		Coordinates must b	oe in GDA (MGA)
Recorder Information (The person responsible for the completion and submission of this form) Title Surname First name Ms. Freeman Cheisea Organisation: Niche environment and heritage Address: 4/460 church street parramatta nsw 2150 Phone: 0488774501 E-mail: cfreeman@niche-eh.com Site Context Information Land Form Pattern: Steep Hills Land Use: Mining Unit: Stream Channel Vegetation: Open Woodland Distance to Water (m): 30 Primary Report: UG4 Additional Survey Moolarben, ACHA. How to get to the site: Site recorded with Moolarben Coal Operations (MCO). Contact MCO for more information Artefact reduction techniques evident in the assemblage include blade and microblade binglar and non-determinate reduction.	Horizontal A	ccuracy (m):	5						
Title Surname First name Ms. Freeman Chelsea Organisation: Niche environment and heritage Address: 4/460 church street parramatta nsw 2150 Phone: 0488774501 E-mail: cfreeman@niche-eh.com Site Context Information Land Form Pattern: Steep Hills Land Use: Mining Land Form Unit: Stream Channel Vegetation: Open Woodland Distance to Water (m): Site recorded with Moolarben Coal Operations (MCO). Contact MCO for more information Artefact reduction techniques evident in the assemblage include blade and microplade bipolar and pondeterminate reduction.	Zone: 55		Location	on method:	Non-E	ifferential	I GPS		
Organisation: Niche environment and heritage Address: 4/460 church street parramatta nsw 2150 Phone: 0488774501			and submis	ssion of this for	m)				
Organisation: Niche environment and heritage Address: 4/460 church street parramatta nsw 2150 Phone: 0488774501	Title	Surna	ame			_		First name	
Address: 4/460 church street parramatta nsw 2150 Phone: 0488774501	Ms. Freen	nan				Chelsea	a		
Phone: 0488774501 E-mail: cfreeman@niche-eh.com Site Context Information Land Form Pattern: Steep Hills	Organisation:	Niche environme	ent and h	neritage					
Site Context Information Land Form Pattern: Steep Hills	Address:	4/460 church str	eet parra	amatta nsw	2150				
Land Form Pattern: Steep Hills Land Use: Mining Vegetation: Open Woodland Distance to Water (m): How to get to the site: Site recorded with Moolarben Coal Operations (MCO). Contact MCO for more information Artefact reduction techniques evident in the assemblage include blade and microblade, binolar and non-determinate reduction.	Phone: 04887	774501	E-mail:	cfreeman	@niche-el	n.com			
Pattern: Steep Hills Mining Land Form Unit: Stream Channel Distance to Water (m): 30 Primary Report: UG4 Additional Survey Moolarben, ACHA. How to get to the site: Site recorded with Moolarben Coal Operations (MCO). Contact MCO for more informaiton Artefact reduction techniques evident in the assemblage include blade and microblade, bipolar and pooledeterminate reduction.	Site Context	Information							
Unit: Stream Channel Distance to Water (m): How to get to the site: Artefact reduction techniques evident in the assemblage include blade and microblade, bipolar and non-determinate reduction.		Steep Hills			Laı	nd Use:	Minin	ng	
Water (m): How to get to the site: Site recorded with Moolarben Coal Operations (MCO). Contact MCO for more information Artefact reduction techniques evident in the assemblage include blade and microblade, bipolar and non-determinate reduction		Stream Channel			Veg	getation:	Oper	n Woodland	
Artefact reduction techniques evident in the assemblage include blade Other site Artefact reduction techniques evident in the assemblage include blade and microblade, bipolar and pon-determinate reduction				UG4 Additi	onal Surve	y Moolart	ben, A	СНА.	
Other site and microblade, binolar and non-determinate reduction				arben Coal C	Operations	(MCO). C	Contac	et MCO for	
Other site and microblade, binolar and non-determinate reduction		Artefact reduction	n techni	aues eviden	t in the as	semblage	includ	de blade	
				•		_	5130		

Site location map




ite contents information	open/closed site:	Closed	Site condition	Erosion
			Scarred	Trees
Features:	Number of feat	ngth of Width of ture(s) feature (s) ent (m) extent (m)	Scar Depth Regrowth (cm) (cm)	Scar shape Tree Specie
1. Artefact	21 2	270 60		
21 stone artefacts observed from the sandstone of the creek banks, over a 270m x 60m area. Artefact tools. Artefact reduction techniques evident.				
the creek banks, over a 270m x 60m area. Artefac				I Trees
21 stone artefacts observed from the sandstone of the creek banks, over a 270m x 60m area. Artefacts	et types include quartz, chert and tuff Number of features feat		akes and broken	
21 stone artefacts observed from the sandstone of the creek banks, over a 270m x 60m area. Artefact tools. Artefact reduction techniques evident.	t types include quartz, chert and tuff Number of feat features exte	f complete and broken fl ngth of Width of ture(s) feature (s)	Scarred Scar Depth Regrowth	Trees Scar shape Tree Specie

	Scarred Trees
Features:	Number of feature(s) feature (s) extent (m) Feature (s) feature (s
3.	
Description:	
	Scarred Trees
Features:	Number of feature(s) feature (s) extent (m) feature (s) feature (s) extent (m) feature (s)
4.	
Description:	
Description:	
	Scarred Trees
Description: Features:	Scarred Trees Length of Width of Sear Don'th Regressith
	Scarred Trees Number of feature(s) feature (s) Scar Depth Regrowth Scar shape Tree Species
Features:	Scarred Trees Number of feature(s) feature (s) Scar Depth Regrowth Scar shape Tree Species
Features:	Scarred Trees Number of feature(s) feature (s) Scar Depth Regrowth Scar shape Tree Species
Features: 5. Cescription:	Scarred Trees Number of feature(s) feature (s) Scar Depth Regrowth Scar shape Tree Species



Site photographs





Description: Stone artefacts at S1MC466.



Description: General photo of site S1MC 466, facing north. PAD and shelter.



Description: chert flake with usewear at site S1MC466.

Site restrictions

Do you want to Restrict this site?:	Restriction type:	Gender General	Location
Why is this site restricted?:			

Further information contact

urtner inforn	nation contact	
Title	Surname	First name
Organisation:		
Address:		
Phone:	E-mail:	