Notice of Modification

Section 4.55(2) of the Environmental Planning and Assessment Act 1979

As delegate of the Minister for Planning and Public Spaces, I approve the modification of the development consent referred to in Schedule 1, subject to the conditions in Schedule 2.

mae

Mike Young Executive Director – Energy, Resources and Compliance Department of Planning, Industry and Environment

Sydney

19 June

SCHEDULE 1

2020

The development consent (05_0117) for the Moolarben Coal Project Stage 1, granted by the Minister for Planning on 6 September 2007.

SCHEDULE 2

1. In the list of DEFINITIONS, delete the following terms and their definitions: "DEC", "Dol Lands and Water", "DRG", "OEH", "P&I", "RMS" and insert the following in alphabetical order:

BCD	Biodiversity and Conservation Division, within the Department
DAWE	Commonwealth Department of Agriculture, Water and the
	Environment
DoE	Department of Education
DPIE Water	Water Group, within the Department
MEG	Regional NSW – Mining, Exploration and Geoscience
Resources Regulator TfNSW	Resources Regulator within the Department of Regional NSW Transport for NSW

- 2. In the definition for "Department", after "Planning", insert ", Industry".
- 3. In the definition for "EA":
 - a. in the third last dot point, delete "and" after "(MOD 12);";
 - b. in the second last dot point, delete the full stop after "November 2016" and replace with ";";
 - c. in the last dot point, after "(MOD 14)";
 - i. delete the full stop and replace with "; and"; and
 - ii. insert:
 - Modification Report Moolarben Coal Complex UG4 Ancillary Works Modification dated 1 October 2019, associated Submissions Report dated November 2019, Supplementary Submissions Report dated November 2019 and supplementary information dated 9 March 2020 (MOD 15).
- 4. In the definition for "Minister", after "Planning", insert "and Public Spaces".
- 5. Delete all references to "Dol Lands and Water" and replace with "DPIE Water".
- 6. Delete all references to "DEC" and replace with "DoE".

- 7. Delete all reference to "DRG" and replace with "Resources Regulator", except in condition 68(c) of Schedule 3.
- 8. Delete all references to "RMS" and replace with "TfNSW".
- 9. Delete all references to "OEH" and replace with "BCD", except in:
 - a. the note in condition 34A Schedule 3; and
 - b. the second paragraph of condition 35B of Schedule 3.
- 10. In the note in condition 5A of Schedule 2, delete all words after "Schedule 3".
- 11. In Tables 1, 2A and 3A of Schedule 3, delete the rows in relation to Land Number (or Receiver ID) '63'.
- 12. In condition 35B of Schedule 3:
 - a. delete the reference to "DoEE" and replace with "DAWE"; and
 - b. in the second note, delete "Figure 8.2 of".
- 13. After condition 35D of Schedule 3, insert:
 - 35E. Within two years of the determination of Modification 15, unless otherwise agreed by the Secretary, the Proponent must retire the biodiversity credits specified in Table 12B below, in accordance with the *Biodiversity Offsets Scheme* of the BC Act.

Table 12B: Summary of Supplementa	rv Biodiversitv Offse	t Strategy (MOD 15)
Tuble 128. Cuminary of Cupplemente	iny bloarverony ende	(MOD IO)

Biodiversity Credit Type			
Ecosystem Credits			
PCT 281 ¹			
Rough-Barked Apple - red gum - Yellow Box woodland on alluvial clay to loam soils on valley flats in the northern NSW South Western Slopes Bioregion and Brigalow Belt South Bioregion ¹	42		
PCT 479			
Narrow-leaved Ironbark- Black Cypress Pine - stringybark +/- Grey Gum +/- Narrow-leaved Wattle shrubby open forest on sandstone hills in the southern Brigalow Belt South Bioregion and Sydney Basin Bioregion	59		
PCT 1711			
<i>Tantoon - Lepyrodia leptocaulis</i> shrubland on sandstone drainage lines of the Sydney Basin	10		
Total	111		
Species Credits			
Gang-Gang Cockatoo	9		
Glossy-Black Cockatoo	9		
Large-eared Pied Bat	135		
Eastern Cave Bat	135		
Tylophora linearis	26		
1 Portions of this community are listed as or meets the criteria for White Box-Vellow Box-Blakely's Red	I Gum Woodland		

1. Portions of this community are listed as or meets the criteria for *White Box-Yellow Box-Blakely's Red Gum Woodland EEC* under the BC Act and *White Box-Yellow Box-Blakely's Red Gum Grassy Woodland and Derived Native Grassland CEEC* under the EPBC Act.

2. The credits listed in Table 12B have been calculated in accordance with the Biodiversity Assessment Method (as at 1 October 2019).

35F. Within two years of the determination of Modification 15, unless otherwise agreed by the Secretary, the Proponent must retire ecosystem credits equivalent to the 3.25 ha area of

surface disturbance activities approved under Modification 15 located within Offset Area 2 and include at least:

- (a) 0.75 hectares of PCT 281 Rough-Barked Apple red gum Yellow Box woodland on alluvial clay to loam soils on valley flats in the northern NSW South Western Slopes Bioregion and Brigalow Belt South Bioregion¹; and
- (b) 2.5 hectares of PCT 479 Narrow-leaved Ironbark- Black Cypress Pine stringybark +/- Grey Gum +/- Narrow-leaved Wattle shrubby open forest on sandstone hills in the southern Brigalow Belt South Bioregion and Sydney Basin Bioregion.

The retirement of ecosystem credits must be carried out in accordance with the *Biodiversity Offsets Scheme* of the BC Act.

14. After condition 55 of Schedule 3, insert:

55A. Prior to the commencement of construction works associated with the northern dewatering sites (described in MOD 15), the Proponent must upgrade the intersection of Ulan Road and Saddlers Creek Road to the satisfaction of the appropriate roads authority and in consultation with DPIE Crown Lands. The intersection upgrade is to be designed and constructed in accordance with the *Guide to Road Design* (Austroads) and any relevant TfNSW supplements.

55B. Prior to the commencement of the operation of the new downcast ventilation shaft compound (described in MOD 15), the Proponent must construct a new intersection on Ulan Road to the satisfaction of the appropriate roads authority. The intersection upgrade is to be designed and constructed in accordance with the *Guide to Road Design* (Austroads) and any relevant TfNSW supplements.

- 15. In condition 58 of Schedule 3:
 - a. delete "and" at the end of subparagraph (a);
 - b. delete the full stop at the end of subparagraph (b) and replace with "; and"; and
 - c. after subparagraph (b), insert:
 - (c) take all reasonable steps to minimise traffic safety issues and disruption to local road users during road upgrade works.
- 16. In condition 68(c) of Schedule 3, delete the reference to "DRG" and replace with "MEG".
- 17. In condition 78A of Schedule 3:
 - a. delete "each of the longwalls LW9 to LW14" and replace with "longwall LW12";
 - b. delete subparagraph (a) and replace with:
 - (a) prepare a report:
 - i. analysing the subsidence, surface water, and groundwater impacts of the cumulative progress of longwall mining for the project on the Goulburn River and the Drip, including consideration of data collected from the previously mined panels up to and including commencement in longwall LW11;
 - ii. updating the predicted impacts based on the available local data and current scientific understanding of these relevant fields (demonstrating compliance with the requirements of this approval);
 - c. delete all words after "the expert review;" in subparagraph (c), excluding the note, and insert:

to the satisfaction of the Secretary

Note 1: Portions of this community is listed as or meets the criteria for White Box-Yellow Box-Blakely's Red Gum Woodland EEC under the BC Act and White Box-Yellow Box-Blakely's Red Gum Grassy Woodland and Derived Native Grassland CEEC under the EPBC Act.

18. After Figure 2.1 in Appendix 2, insert:

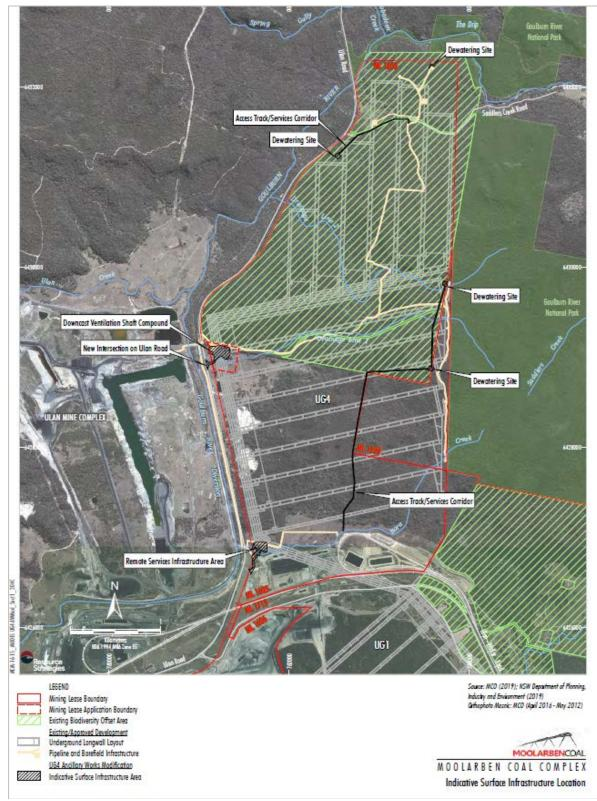
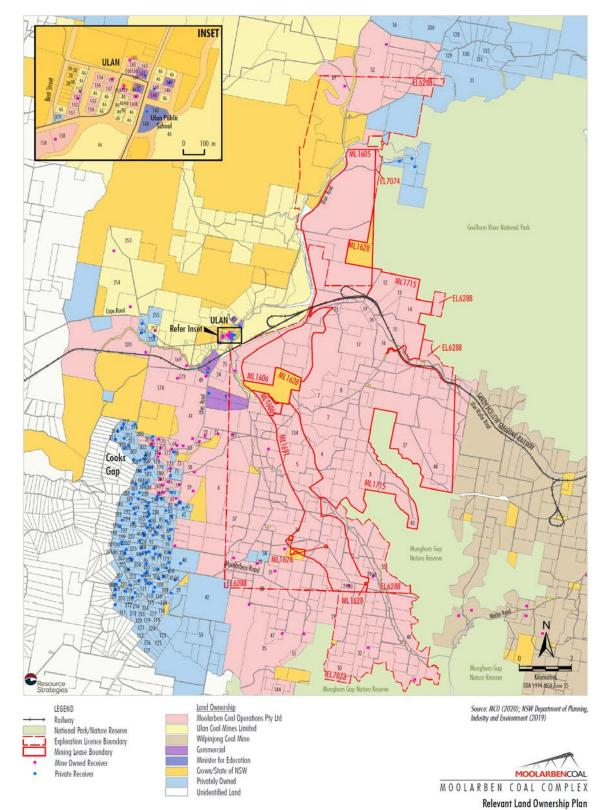


Figure 2.2 – Location of Surface Infrastructure associated with MOD 15

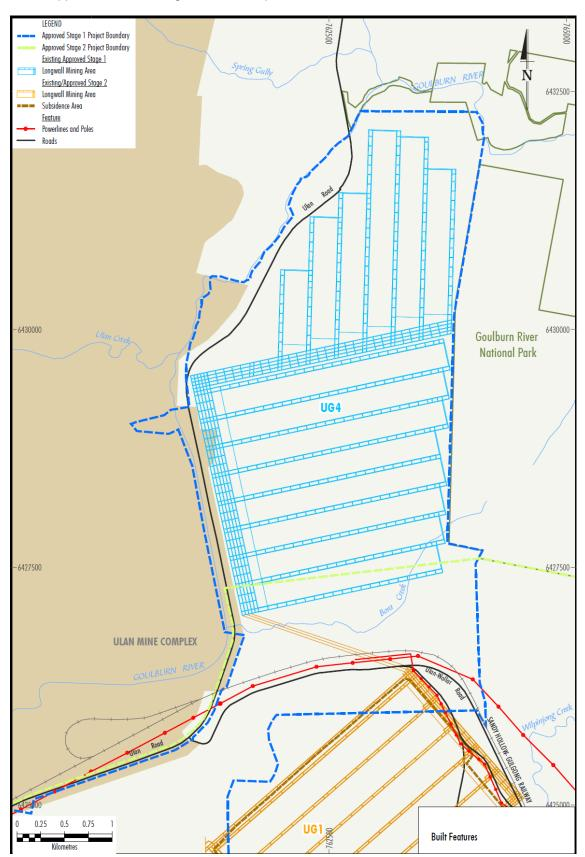
- 19. In Appendix 3, within the table, delete:
 - a. the first dot point under 'Biodiversity'; and
 - b. the last bullet point under 'Rehabilitation'.



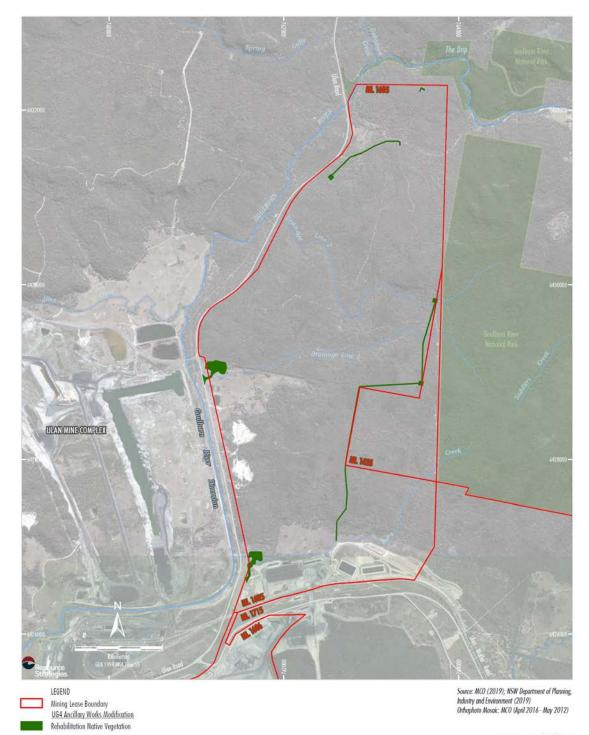
20. In Appendix 5, delete Figure 5.1 and the associated table and replace with:

Ref No	Landholder	Ref No	Landholder	Ref No	Landholder	Ref No	Landholder
	Moolarben Coal Operations Pty Ltd	101	RD & DMZ Hull	188	KR & T Fielding	304	G Balajan
	Orica Australia Pty Limited		PJ Keams	189	GA Foy	305	L Barisic & M Aul
	Moolarben Coal Operations Pty Ud		KA Roberts	190	T & LK Sahyoun	306	E Armstrong
1 J	IE Mullins & CD Imrie	103	SB Burnett & SL Grant	191	BW & TS Lasham	307	M Chant & NK Young
	Noolarben Coal Operations Pty Utd		RA & LA Deeben	192	D Williams	308	NA Dower
!6 F	Forty North Pty Limited	105	DJ & N Kotsikoris	193	DJ Moloney	309	GS Maher
7-33 N	Moolarben Coal Operations Pty Ltd	106	TB & JH Reid	194	PM & K Potts	310	KI Death
34 T	F Rheinberger	107	ZJ & M & AA Raso	195	R Cottam	311	BJ & LC Williamson
15-37 N	Moolarben Coal Operations Pty Ltd	108	R Varga	196	F Saxberg & M Weir	312	MS & JJ loannou
8 T	The State of New South Wales	109	DA Evons	197	PGG & I Neilsen	313	NJ & BDE Procy
9 R	RM & DJ Sprigg	110	SM & JH Papps	198	GR & ME Metcalfe	314	SL Ford
	IM Devenish		GJ & NJ McEwan	199	PGG & I Nielsen	315	WJ Richards & BJ Uzelac
	Moolarben Coal Operations Pty Ltd	112	NU & LM Croft	200	VK Grimshaw	316	CR Vassel & CM Williams
	PP Libertis		CPG Ratcliff	201	KR & GM Towerton	317	RJ Hore & V Bingham
	C & L Schmidt		TF & K Holland	202	H & VF Butler	320	Moolarben Coal Operations Pty
	Moolarben Coal Operations Pty Ltd		PR McLean	203	DJ Miller	329	G Tuck-Lee
	Advance Energy		DJ & SM Reid	204	RB & JE Donnan	330	Nwiran Pty Limited
	Moolarben Coal Operations Pty Ltd/		JM Dick	205	DW Sparrow & M Tallan	000	and any and and and a
	Ulan Coal Mines Limited		A Scott	205	CA Marshall & R Vella		
			PJ Keams	208	AA & DM Smith		
	North-Eastern Wiradjuri Wilpinjong Community Fund Limited		PS & DR Ord	207	SA & CR Hasoart		
	Noolarben Coal Operations Pty Ltd ND & MS Bryant		El Cullen	208	F Mawson		
	V Cundy		WF Wirth	210	JM & AM Tebutt		
	Moolarben Coal Operations Pty Ltd		G Tuck-Lee & Symons	211	SA McGregor & WJ Gray		
	CL Rayner & DM Mundey		WJ & HE Bailey	212	E & M Lepik		
	IJ O'Malley		DB McBride	213	D & J Parsonage		
5.4	R Menchin		MP Julian	214	RK & EG O'Neil		
	Moolarben Coal Operations Pty Ltd		BKT & SA Bracken	215	SG & PM Green		
	Moolarben Coal Operations Pty Ltd		AW Sims	216	G Holland & FA Handicott		
	Rostherne Pty Limited		M Yelds	217	CA Francis		
	Noolarben Coal Operations Pty Ltd		GP McEwen	219	T & S Riger		
	DJ & A Coventry		GR & RA King	220	SJ Rusten & NJ Smith		
1 1	Noolarben Coal Operations Pty Ltd	132	N Atkins	221	The State of New South Wales		
3-74 N	Moolarben Coal Operations Pty Ltd	134	Moolarben Coal Operations Pty Ltd	222	BJ Purtell		
'5 P	P Ban	144	Moolarben Coal Operations Pty Ltd	223	EW Palmer & JM Stewart		
6-78 M	Moolarben Coal Operations Pty Ltd	148	Moolarben Coal Operations Pty Ltd	224	RS & PCC Dupond		
19 P	PTJ & SE Nagle	149	Mid-Western Regional Council	225	G & RF Doualetas		
0 V	W & D Sebelic	151-152	Moolarben Coal Operations Pty Ltd	226	LAA & FC Muscot		
N 1	Noolarben Coal Operations Pty Ltd		Ulan Coal Mine Limited	227	WP & JA Hughes		
	SC Hungerford & MC Clemens		Moolarben Coal Operations Pty Ltd		JJ & BA Lowe		
	CF & CR Wall		Minister For Education And Training	230	DA Hoole & DT Rawlinson		
	DS Sebelic		Moolarben Coal Operations Pty Ltd	231	T Morrison & SM Benny		
	I & Z Nikolovski		Moolarben Coal Operations Pty Ltd	232	L & JA Haaring		
	NW Harris		Rowmint Pty Limited	233	K & D Boal		
	BJ & K Howe		Moolarben Coal Operations Pty Ltd	234	D & L Gow		
	BC Movers		PJL Constructions Pty Limited	235	LM & RS Wilson		
	WV & HM Glover & E & BJ Tomlinson		Moolarben Coal Operations Pty Ltd	236	RG & CA Donovan		
	SA Powell		AD & SA McGregor	238	B & S Stokes		
	HM Graham		Moolarben Coal Operations Pty Ltd	237	B Powell		
	VA Pullicino & J, S & G Bonnici 5.8.44 Faced		PR Stone		Moolarben Coal Operations Pty Ltd		
	F & M Fenech		Moolarben Coal Operations Pty Ltd	253-254	Ulan Coal Limited		
	LK Mittemayer		CD & LL Borrett	255	M Puckeridge		
	BJ Withington		SM Forster	256	RC Campbell		
	D Laziác		J Dutoitcook	257	Ulan Coal Limited		
	DJ & MD Smith		R & EA Steines	258	PM & CD Elios		
	WE & JJ Piper		(a&b) LA Stevenson	300	CM Collins & CY Marshall		
	IR Moles & AJ Newton		RW & U Adamson		Moolarben Coal Operations Pty Ltd		
00 V	W Ellem	187	BT & KM Feeney	303	HJ Ungaro		

21. In Appendix 7, delete Figure 7.2 and replace with:



22. In Appendix 8, after Figure 8.2, insert:



MOOLARBENCOAL MOOLARBEN COAL COMPLEX Indicative Areas of Final Rehabilitation

Figure 8.3: Indicative Rehabilitation Areas associated with MOD 15

- -TTOO Goulburn River OTVANI MINTE COMPLEX National Park UG4 Bora Creek Management Area ML 171 Red Hills Conservation Area ULAN UGI 001 0C4 8 ML 1715 8 ML 1606 Underground 2 Rockshelte Management Area 0C2 UG2 WILFINIONG COALMINE Powers Conservation Area Murragamba Creek Management Area 003 ML 1628 Munghorn Gap Nature Reserv GDA 1994 MGA Zone Source: MCO (2020); NSW Dept of Industry (2017); NSW Land & Property Information (2017); Office of Environment and Heritage NSW (2017) LEGEND Approved Stage 1 Project Boundary Approved Stage 2 Project Boundary NSW National Parks and Wildlife Service Other Mining Operations Mining Lease Boundary Aboriginal Heritage Sites Open Artefact Site with or without PAD Management/Conservation Area Existing/Approved Development Grinding Grooves with or without Artefact Scatter Open Cut Mining Area Out-of-pit Emplacement : PAD MOOLARBENCOAL Rock Shelter with or without Art, Grinding Grooves, Artefacts or PAD MOOLARBEN COAL COMPLEX Surface Infrastructure Area Moolarben Coal Complex **Clean Water Diversion Infrastructure** Underground Longwall Layout Aboriginal Archaeological Sites Haul Road Road Realignment (not yet constructed)
- 23. In Appendix 9, delete the figure and its heading and replace with:

Figure 9.1: Aboriginal Cultural Heritage sites

24. In Appendix 9, add the following rows to the bottom of the table:

36-3-3470	S1MC460	Isolated find
36-3-3471	S1MC461	Isolated find

25. In Appendix 10, delete the figure and replace with:

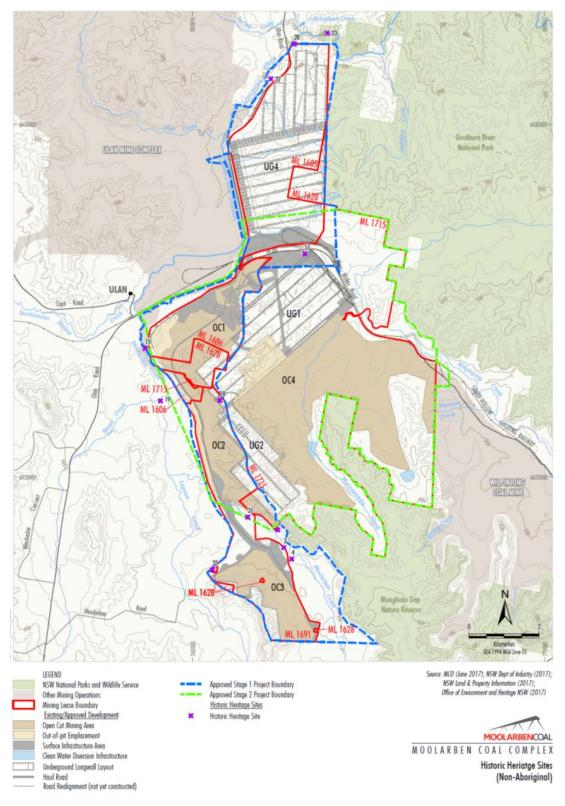


Figure 10.1: Historic Heritage sites

26. Update the Table of Contents to reflect the above changes.

End of modification

(05_0117 MOD 15)