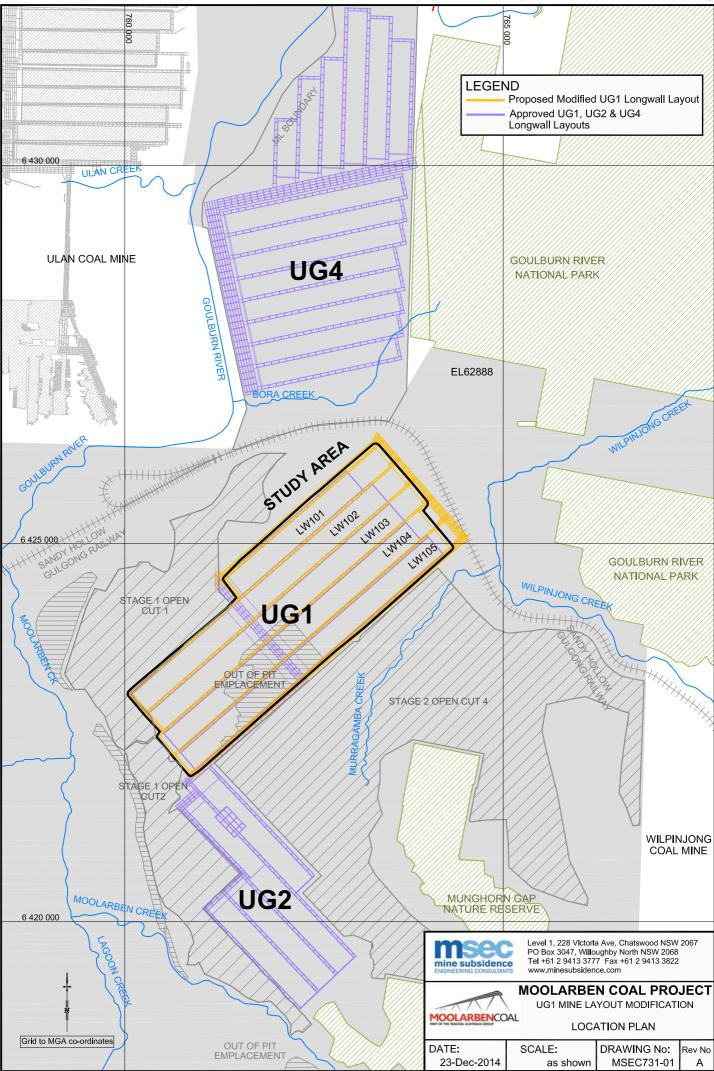
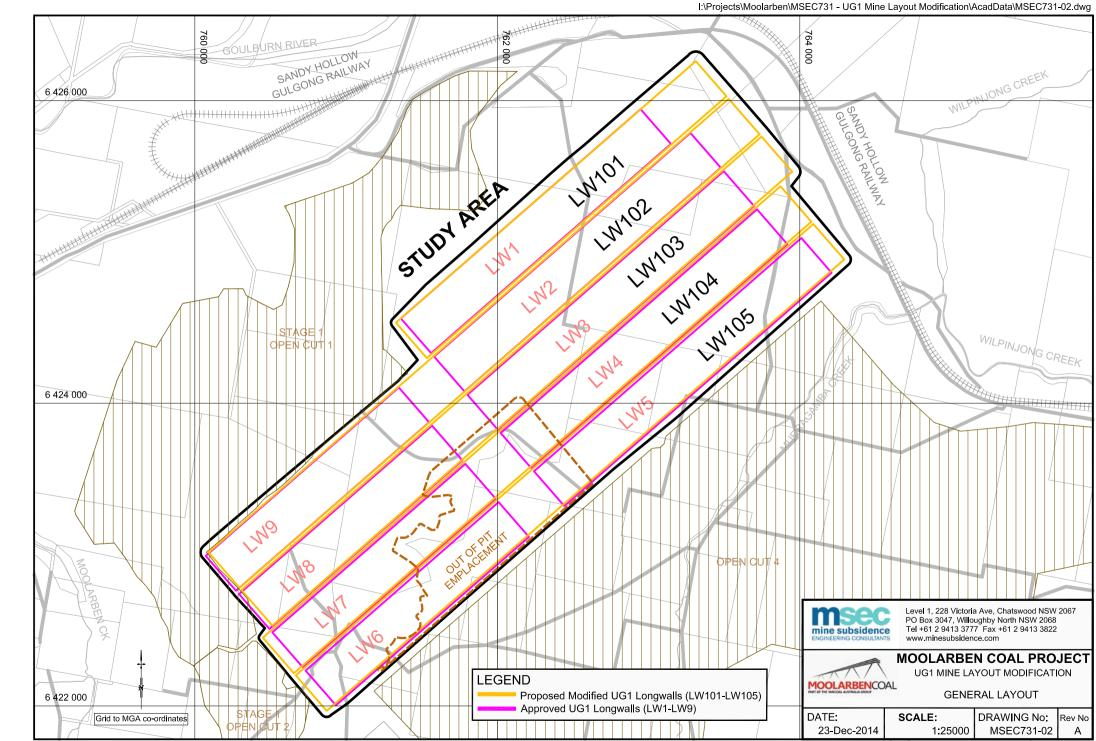
APPENDIX E. DRAWINGS



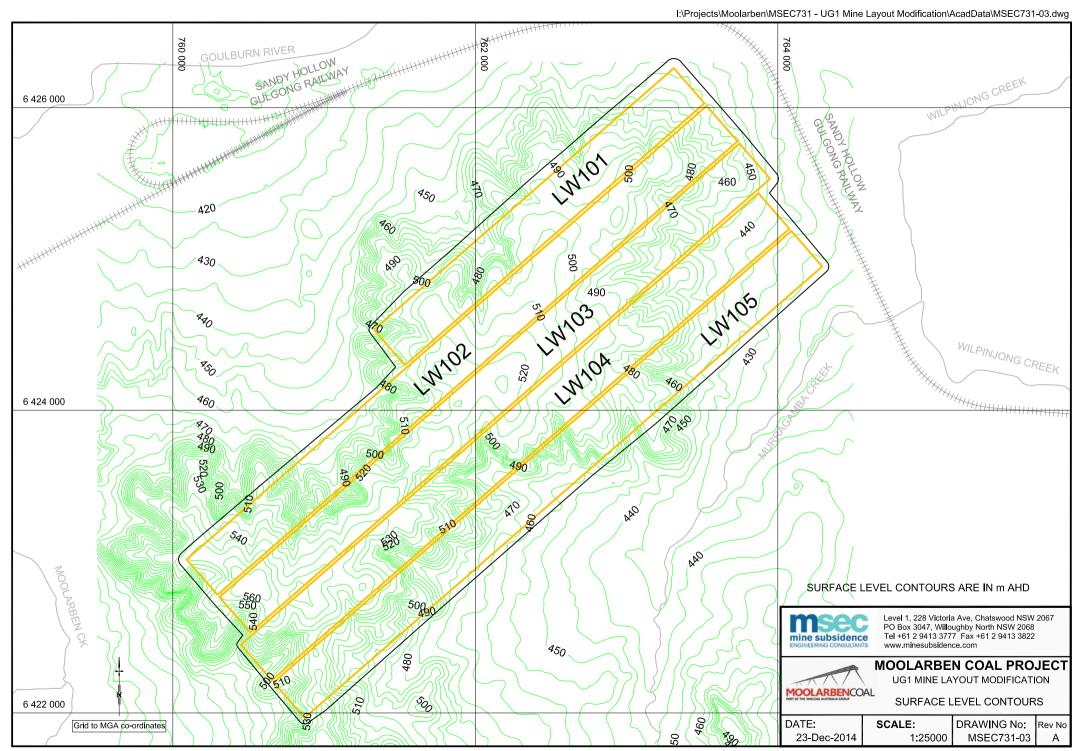
I:\Projects\Moolarben\MSEC731 - UG1 Mine Layout Modification\AcadData\MSEC731-01.dwg

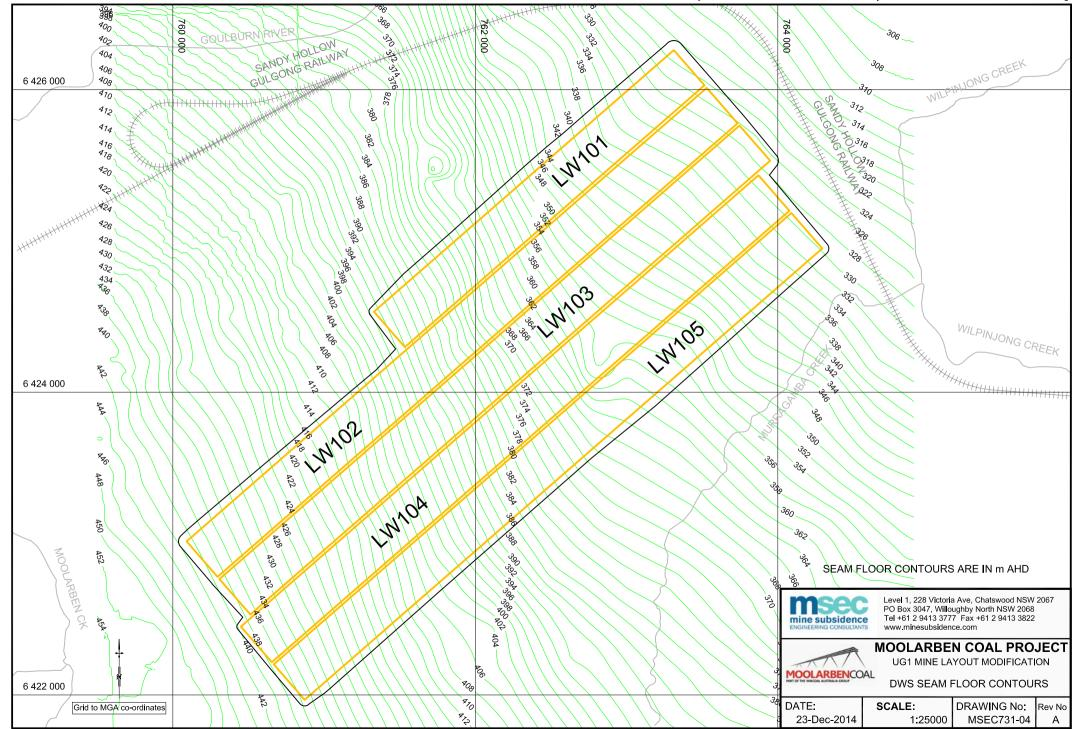


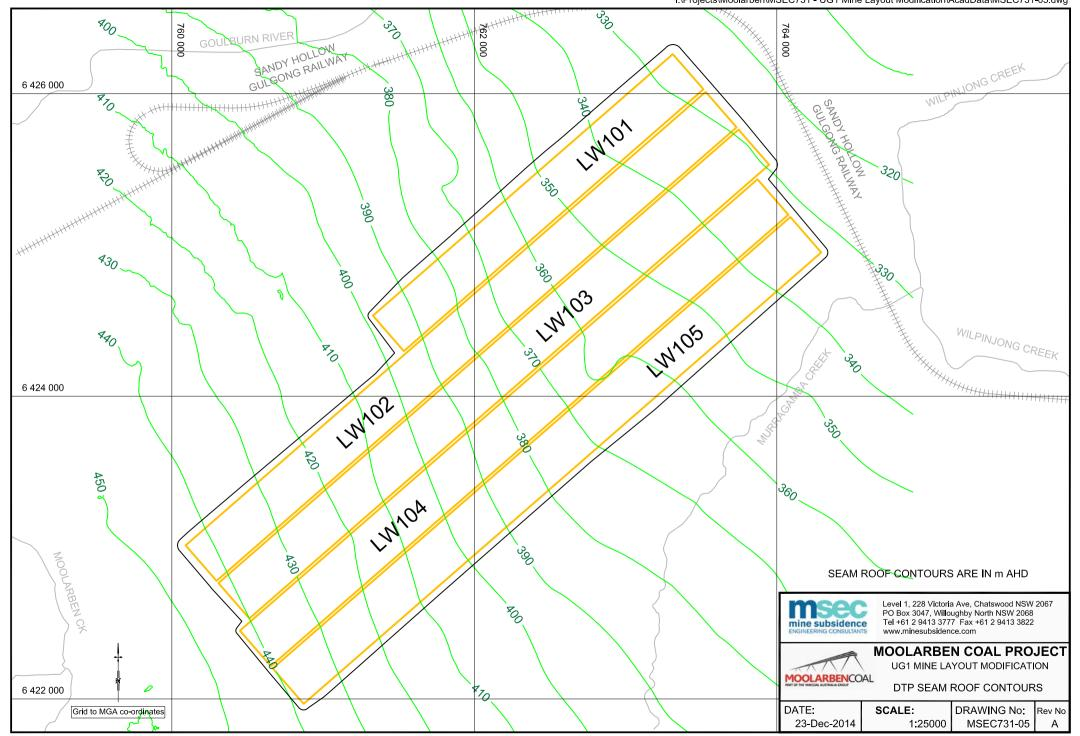
I:\Projects\Moolarben\MSEC731 - UG1 Mine Layout Modification\AcadData\MSEC731-02.dwg



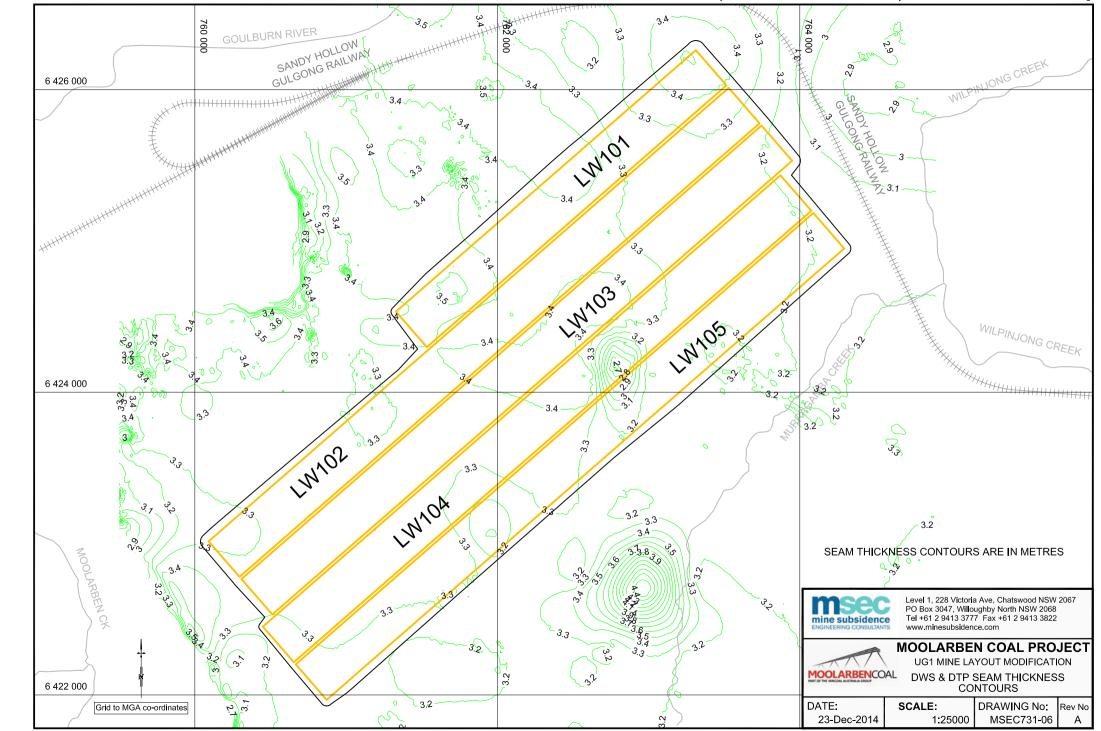
I:\Projects\Moolarben\MSEC731 - UG1 Mine Layout Modification\AcadData\MSEC731-03.dwg



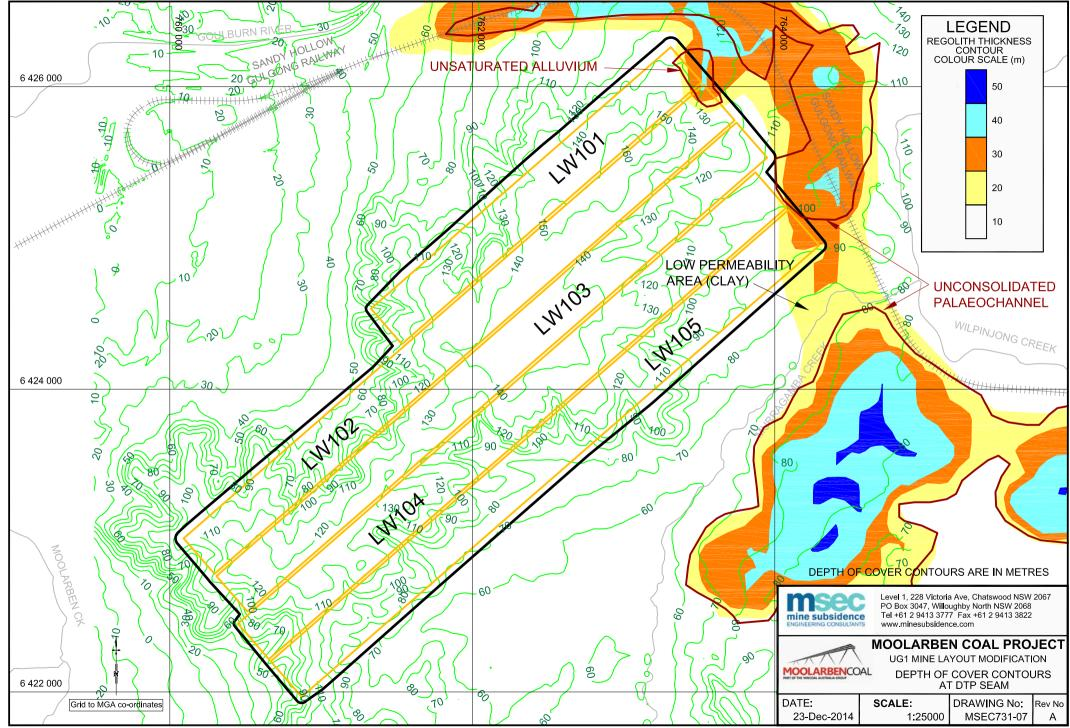




I:\Projects\Moolarben\MSEC731 - UG1 Mine Layout Modification\AcadData\MSEC731-06.dwg

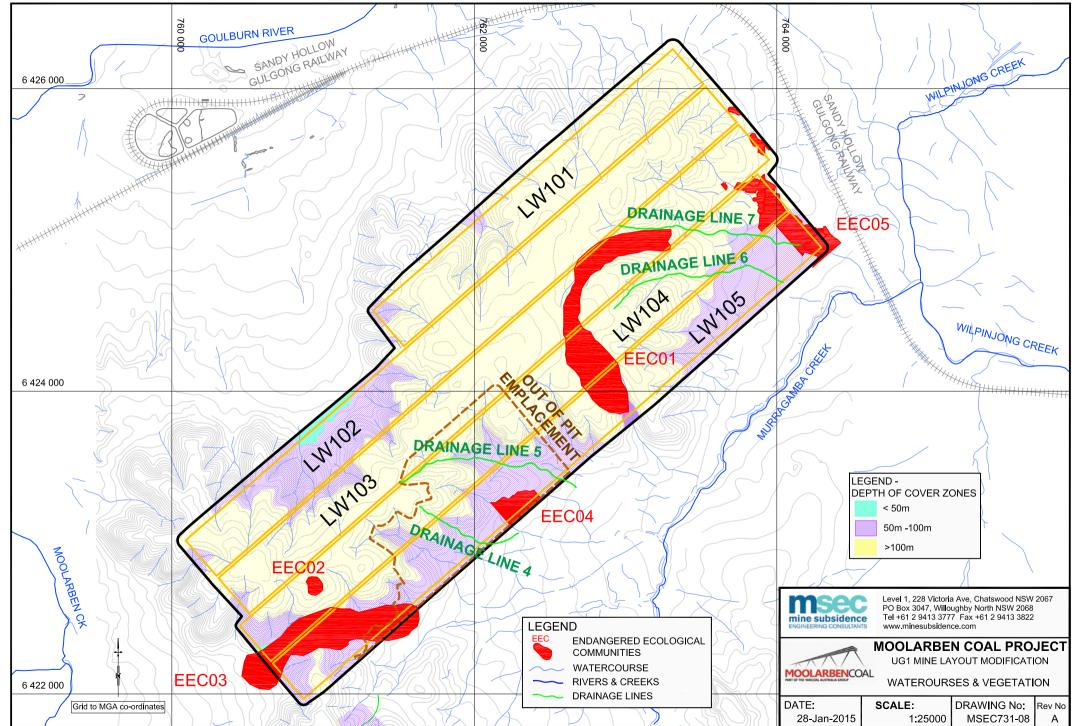


I:\Projects\Moolarben\MSEC731 - UG1 Mine Layout Modification\AcadData\MSEC731-07.dwg

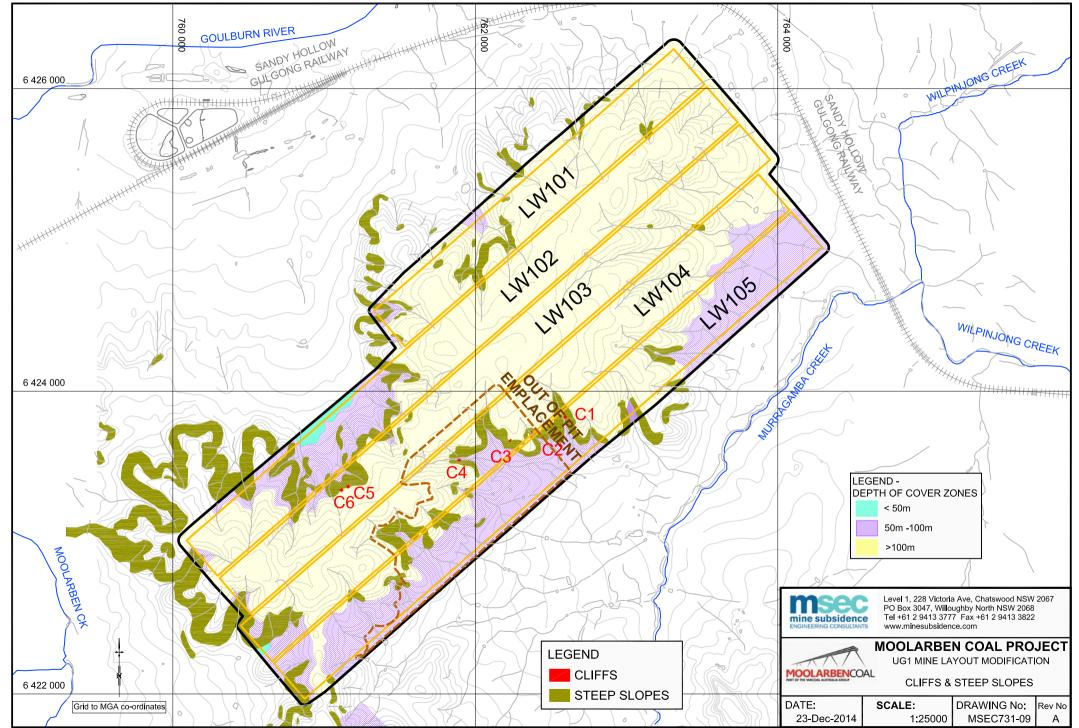


FOR DETAIL ON REGOLITH THICKNESS & PALAEOCHANNEL THICKNESS SEE REPORT BY MERRICK (2014)

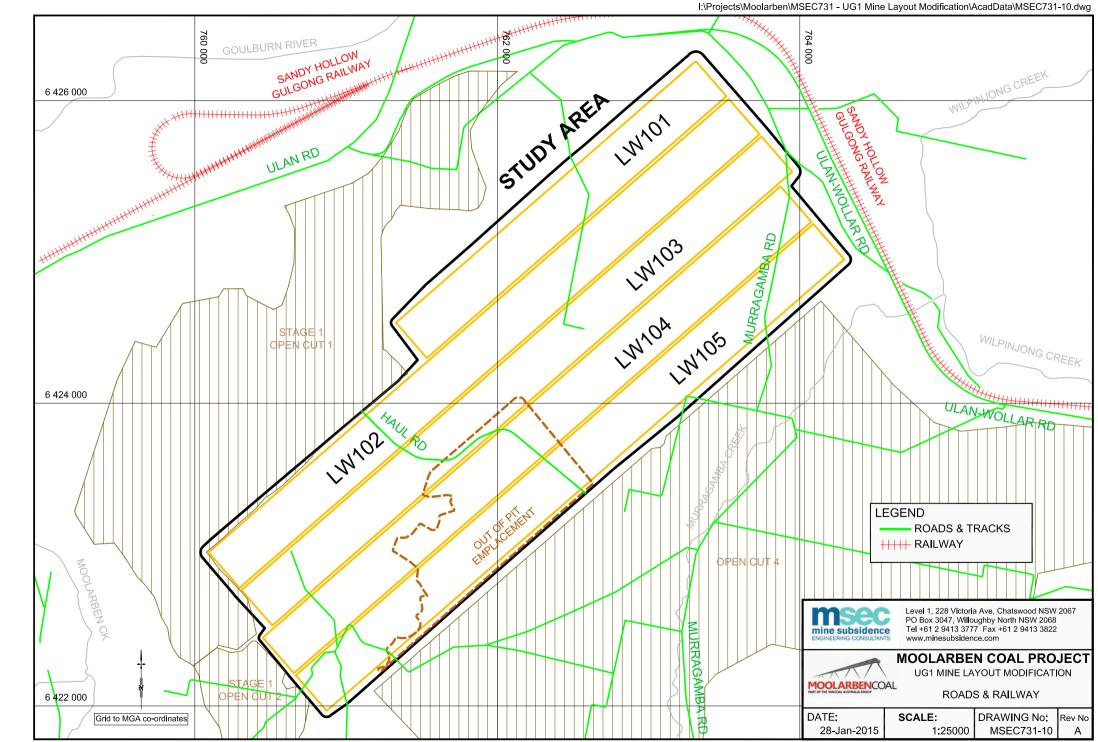
I:\Projects\Moolarben\MSEC731 - UG1 Mine Layout Modification\AcadData\MSEC731-08.dwg



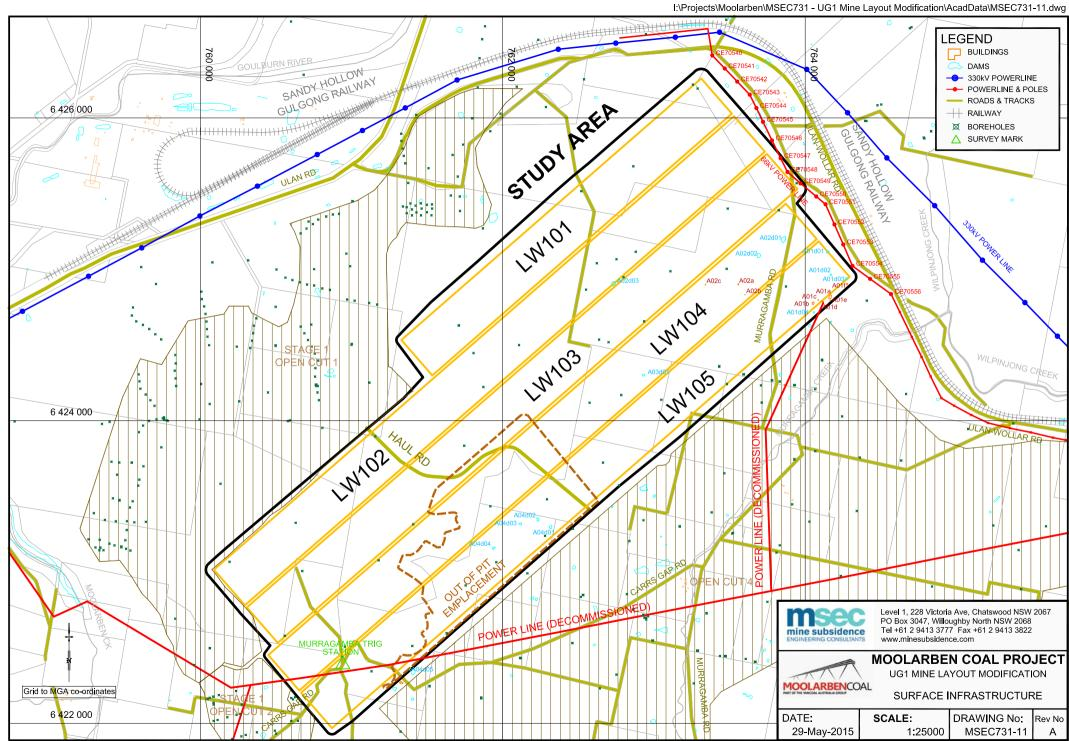
I:\Projects\Moolarben\MSEC731 - UG1 Mine Layout Modification\AcadData\MSEC731-09.dwg



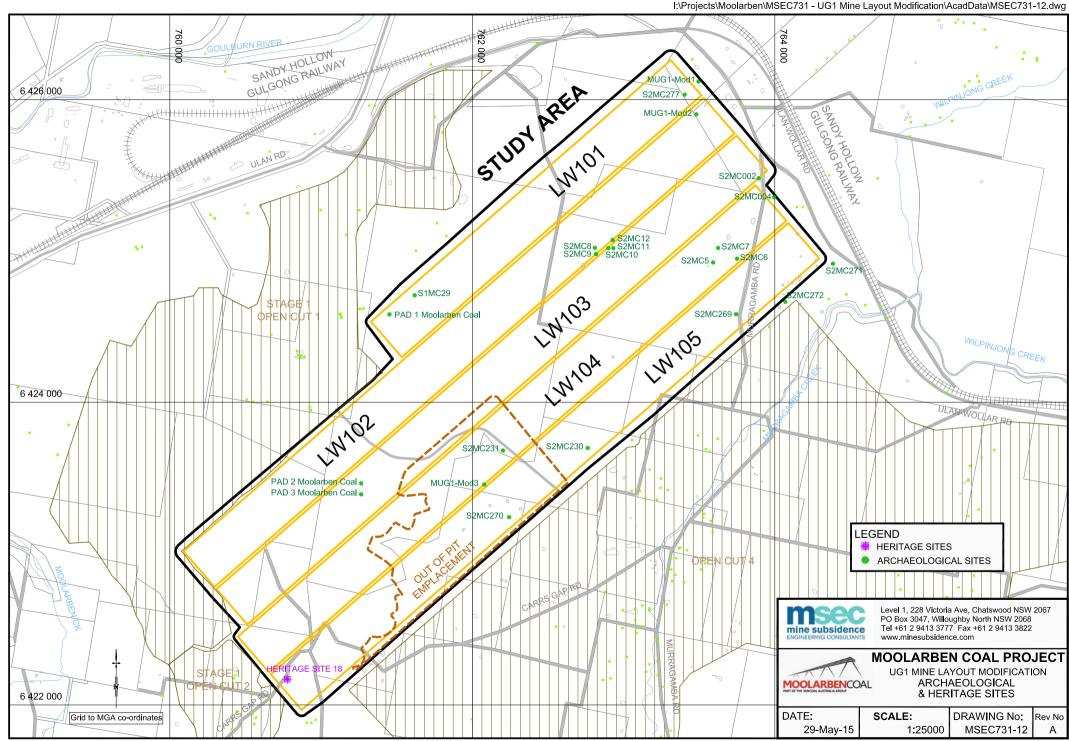
I:\Projects\Moolarben\MSEC731 - UG1 Mine Layout Modification\AcadData\MSEC731-10.dwg



I:\Projects\Moolarben\MSEC731 - UG1 Mine Layout Modification\AcadData\MSEC731-11.dwg



I:\Projects\Moolarben\MSEC731 - UG1 Mine Layout Modification\AcadData\MSEC731-12.dwg



I:\Projects\Moolarben\MSEC731 - UG1 Mine Layout Modification\AcadData\MSEC731-13.dwg

