



**Environmental Assessment** 

# **ATTACHMENT 2**

Stage I Project Approval (05\_0117)





## **Project Approval**

## Section 75J of the Environmental Planning and Assessment Act 1979

I approve the project application referred to in schedule 1, subject to the conditions in schedules 2 to 5.

These conditions are required to:

- prevent, minimise, and/or offset adverse environmental impacts;
- set standards and performance measures for acceptable environmental performance;
- · require regular monitoring and reporting; and
- provide for the ongoing environmental management of the project.

Red type represents the November 2008 modification (MOD 1)
Blue type represents the December 2008 modification (MOD 2)
Green type represents the June 2009 modification (MOD 4)
Purple type represents the October 2009 modification (MOD 5)
Orange type represents the January 2010 modification (MOD 6)
Pink type represents the May 2010 modification (MOD 8)
Violet text represents the January 2011 modification (MOD 7)
Aqua text represents the June 2014 modification (MOD 9)
Maroon text represents the January 2015 modification (MOD 10)
Brown type represents the July 2015 modification (MOD 11)
Light green type represents the February 2016 modification (MOD 12)
Gold type represents the December 2016 Modification (MOD 13)

Frank Sartor MP **Minister for Planning** 

Sydney 2007

**SCHEDULE 1** 

**Application Number:** 05\_0117

**Proponent:** Moolarben Coal Mines Pty Limited

Approval Authority: Minister for Planning

Land: See Appendix 1

Project: Moolarben Coal Project Stage 1

## **TABLE OF CONTENTS**

DEFINITIONS	3
ADMINISTRATIVE CONDITIONS	5
Obligation to Minimise Harm to the Environment	5
Terms of Approval	5
Limits on Approval	
Structural Adequacy	
Demolition	
Protection of Public Infrastructure	
Staged Submission of Strategies, Plans or Programs	6
Voluntary Planning Agreement	
ENVIRONMENTAL CONDITIONS - GENERAL	8
Nieto-	
NoiseBlasting	
Air Quality	
Meteorological Monitoring	
Ulan Public School	14
Water	
BIODIVERSITY Heritage	
Transport	
Traffic Management	
Visual	20
Bushfire Management	
Waste	
Greenhouse Gas	
Subsidence	
ADDITIONAL PROCEDURES	26
ADDITIONAL I NOCEDONEO	
Notification Of Landowners/Tenants	
Independent Review	
Land Acquisition	26
ENVIRONMENTAL MANAGEMENT, AUDITING AND REPORTING	28
Environmental Management	28
Reporting	29
Reporting Auditing	29
Access To Information	30
APPENDIX 1: SCHEDULE OF LAND	31
APPENDIX 2: GENERAL LAYOUT OF PROJECT	35
APPENDIX 3: STATEMENT OF COMMITMENTS	38
APPENDIX 4: VOLUNTARY PLANNING AGREEMENT	44
APPENDIX 5: PROPERTY NUMBERS AND LAND OWNERSHIP	45
APPENDIX 6: NOISE COMPLIANCE ASSESSMENT	50
APPENDIX 7: UNDERGROUND MINE LAYOUT AND LOCATION OF SENSITIVE FEATURES	51
APPENDIX 8: REHABILITATION AND BIODIVERSITY OFFSET STRATEGY	53
APPENDIX 9: ABORIGINAL HERITAGE	54
APPENDIX 10: NON-ABORIGINAL HERITAGE	62
APPENDIX 11: INDEPENDENT DISPUTE RESOLUTION PROCESS	64

#### **DEFINITIONS**

Annual review The review required by condition 4 of Schedule 5

ARTC Australian Rail Track Corporation Ltd

BCA Building Code of Australia

Blast misfires The failure of one or more holes in a blast pattern to initiate

**Built features** Includes any building or work erected or constructed on land, and includes dwellings and infrastructure such as any formed road, street, path, walk, or driveway; any pipeline, water, sewer, telephone, gas or other service main

Community Consultative Committee

Conditions contained in Schedules 2 to 5 inclusive

Mid-Western Regional Council

Australian Bureau of Statistics Consumer Price Index

The period from 7am to 6pm on Monday to Saturday, and 8am to 6pm on

Sundays and Public Holidays

NSW Department of Education and Communities

Department of Planning and Environment

Department of Primary Industries

Department of Primary Industries Water

Division of Resources and Energy (within Department of Industry)

The Moolarben Coal Project Environmental Assessment, Volumes 1-5, dated September 2006, as modified by the:

- Preferred Project Report dated December 2006 and associated response to submissions:
- Application to Make Modifications to the Project Approval for the Moolarben Coal Project, dated August 2008 (MOD 1);
- Environmental Assessment Section 75W Modification Application, dated December 2008 (MOD 2);
- Relevant aspects of the Environmental Assessment for Stage 2 of the Moolarben Coal Project, dated March 2009, and associated environmental assessment (MOD 3);
- Documentation in Support of the Balloon Loop Modification, dated April 2009 (MOD 4):
- Environmental Assessment Section 75W Modification Application, dated July 2009, associated response to submissions dated August 2009, and supplementary information dated September 2009 (MOD 5);
- Environmental Assessment Section 75W Modification Application, prepared by Coffey Natural Systems and dated December 2009 (MOD 6);
- Environmental Assessment Section 75W Modification Application, dated March 2010, and associated response to submissions dated June 2010, and supplementary information dated 2 November 2010 and 6 December 2010 (MOD 7):
- Environmental Assessment Section 75W Modification Application, dated April 2010 (MOD 8):
- Environmental Assessment for the Moolarben Coal Project Stage 1 Optimisation Modification, dated May 2013, associated response to submissions dated September 2013, and supplementary information dated 2 October 2013, 14 October 2013 and 15 October 2013 (MOD 9);
- Modification Application 05\_0117 MOD 10 and accompanying letters dated 24 February 2015 and 17 March 2015 (MOD 10):
- OC4 South West Modification Environmental Assessment, dated April 2015 and associated response to submission dated June 2015 (MOD 11);
- UG1 Optimisation Modification Environmental Assessment, dated June 2015 and associated response to submissions dated September 2015 (MOD 12);
- Modification Application 05\_0117 MOD 13 and accompanying letter dated 24 November 2016.

Endangered ecological community, as defined under the TSC Act

**Environment Protection Authority** 

Environmental Planning and Assessment Act 1979 Environmental Planning and Assessment Regulation 2000

Commonwealth Environment Protection and Biodiversity Conservation Act 1999

Environment Protection Licence under the POEO Act Evening is defined as the period from 6pm to 10pm

Feasible Feasible relates to the engineering coordinates and what is practical to build or implement

An item as defined under the Heritage Act 1977 and/or an Aboriginal Object or

Aboriginal Place as defined under the National Parks and Wildlife Act 1974

A set of circumstances that:

CCC

Conditions of this approval

Council Day

DEC

Department

DPI **DPI** Water

DRE EΑ

**NSW Government** Department of Planning and Environment

**EEC** 

**EPA** 

EP&A Act

**EPBC** Act **EPL** 

Heritage Item

Evening

Incident

**EP&A Regulation** 

causes, or threatens to cause, material harm to the environment; and/or

breaches or exceeds the limits or performance measures/criteria in this approval

As defined in the EP&A Act, except for where the term is used in the noise and air

quality conditions in Schedules 3 and 5 of this approval where it is defined to mean the whole of a lot, or contiguous lots owned by the same landowner, in a current plan registered at the Land Titles Office at the date of this approval Material harm to the Actual or potential harm to the health or safety of human beings or to ecosystems

environment that is not trivial

Land

Mine water Water that accumulates within, or drains from active mining and infrastructure

areas (synonymous with dirty water)

Mining operations Includes the removal and emplacement of overburden, and extraction,

processing, handling, storage and transport of coal on site

Minister Minister for Planning, or delegate Minor Not very large, important or serious

Mitigation Activities associated with reducing the impacts of the project

Moolarben mine complex The combined operations of the Moolarben Stage 1 and Stage 2 mines Moolarben Stage 1 mine

The approved mining operations and associated development enclosed within the blue dashed line on the figure in Appendix 2.

Moolarben Stage 1 mine The approved surface infrastructure area, including the coal handling and preparation plant and the rail loop, as shown on the figures in Appendix 2 surface infrastructure area Moolarben Stage 2 mine The approved mining operations and associated development enclosed within the

yellow dashed line on the figure in Appendix 2. Million tonnes per annum Mtpa

Negligible Small and unimportant, such as to be not worth considering

Night The period from 10pm to 7am on Monday to Saturday, and 10pm to 8am on

Sundays and Public Holidays

NP&W Act National Parks & Wildlife Act 1974 OEH Office of Environment and Heritage P&I NSW Planning & Infrastructure

POEO Act Protection of the Environment Operations Act 1997

Privately-owned land Land that is not owned by a public agency, or a mining company (or its subsidiary) **Project** The development as described in the EA, and adequately modified by other EAs Proponent Moolarben Coal Mines Pty Limited, or any other person or persons who rely on

this approval to carry out the development that is subject to this approval

Public Infrastructure Linear and related infrastructure that provides services to the general public, such

as roads, railways, water supply, drainage, sewerage, gas supply, electricity,

telephone, telecommunications, etc.

Reasonable Reasonable relates to the application of judgement in arriving at a decision, taking

into account: mitigation benefits, cost of mitigation versus benefits provided,

community views and the nature and extent of potential improvements

Rehabilitation The restoration of land disturbed by the project to a good condition, and ensure it

is safe, stable and non-polluting

Rural Fire Service **RFS** 

**RMS** Roads and Maritime Services

**ROM** Run-of-mine

Secretary Secretary of the Department, or nominee

Secretary Industry Secretary of NSW Department of Industry, or equivalent position

The land referred to in Appendix 1 Site

The Proponent's commitments in Appendix 3 Statement of commitments Threatened Species Conservation Act 1995 TSC Act

**Ulan Road Strategy** The strategy prepared by the Arrb Group Limited, dated December 2011 as

amended by the Director-General's letter dated 25 May 2013

**VPA** Voluntary planning agreement under the EP&A Act

**NSW Government** Department of Planning and Environment

## SCHEDULE 2 ADMINISTRATIVE CONDITIONS

#### **OBLIGATION TO MINIMISE HARM TO THE ENVIRONMENT**

1. In addition to meeting the specific performance criteria established under this approval, the Proponent shall implement all reasonable and feasible measures to prevent and/or minimise any material harm to the environment that may result from the construction, operation, or rehabilitation of the project.

#### **TERMS OF APPROVAL**

- 2. The Proponent shall carry out the project:
  - (a) generally in accordance with the EA; and
  - (b) in accordance with the statement of commitments and the conditions of this approval.

#### Notes:

- The general layout of the project is shown in Appendix 2; and
- The statement of commitments is shown in Appendix 3.
- 3. If there is any inconsistency between the above documents, the most recent document shall prevail to the extent of the inconsistency. However, the conditions of this approval shall prevail to the extent of any inconsistency.
- 4. The proponent shall comply with any reasonable requirement/s of the Secretary arising from the Department's assessment of:
  - any reports, plans, programs, strategies, reviews, audits or correspondence that are submitted in accordance with this approval;
  - (b) any reports, reviews or audits commissioned by the Department regarding compliance with this approval:
  - (c) the implementation of any actions or measures contained in these documents

#### **LIMITS ON APPROVAL**

#### **Mining Operations**

5. The Proponent may carry out mining operations on the site until 31 December 2038.

Note: Under this approval, the Proponent is required to rehabilitate the site and perform additional undertakings to the satisfaction of both the Secretary and the Secretary Industry. Consequently, this approval will continue to apply in all other respects other than the right to conduct mining operations until the rehabilitation of the site and these additional undertakings have been carried out satisfactorily.

#### **Longwall Sequencing**

- 5A. The Proponent shall ensure longwall mining of panels LW9 to LW14 (as marked in figure 7.1 of Appendix 7):
  - (a) does not commence until LW1-LW8 have been completed; and
  - (b) progresses in the sequence numbered, i.e. panel LW9 is to be completed first and panel LW14 is to be completed last.

Note: The Proponent is also required to satisfy the requirements of condition 78A of Schedule 3, prior to the commencement of mining in each longwall panel LW9-LW14.

## **Coal Extraction**

- 6. The Proponent shall not extract more than:
  - (a) 8 million tonnes of ROM coal from the open-cut mining operations of the project in any calendar year except 2015 and 2016;
  - (b) 9 million tonnes of ROM coal from the open-cut mining operations of the project in the calendar years 2015 and 2016; and
  - (c) 8 million tonnes total of ROM coal from the underground mining operations of the project in any calendar year.

## **Coal Handling and Processing**

- 7. The Proponent shall not:
  - wash more than 13 million tonnes of coal at the coal handling and preparation plant on site in any calendar year, except in the year 2017;
  - (b) handle a total of more than 13 million tonnes of ROM coal on site that have been extracted from the open cut mining operations at the Moolarben Coal Complex in any calendar year; and

- (c) handle a total of more than 8 million tonnes of ROM coal on site that have been extracted from the underground mining operations at the Moolarben mine complex in any calendar year.
- 7A. In the 2017 calendar year, the Proponent may wash up to 13.5 million tonnes of coal at the coal handling and preparation plant.

## **Coal Transport**

- 8. The Proponent shall ensure that:
  - (a) all product coal is transported from the site by rail; and
  - (b) no more than 7 laden trains leave the site each day on average when calculated over any calendar year;
  - (c) no more than 9 laden trains leave the site each day; and
  - (d) no more than 18 million tonnes are transported from the site in any calendar year

#### STRUCTURAL ADEQUACY

 The Proponent shall ensure that all new buildings and structures, and any alterations or additions to existing buildings and structures, are constructed in accordance with the relevant requirements of the BCA.

#### Notes:

- Under Part 4A of the EP&A Act, the Proponent is required to obtain construction and occupation certificates for the proposed building works.
- Part 8 of the EP&A Regulation sets out the requirements for the certification of the project.

#### **DEMOLITION**

10. The Proponent shall ensure that all demolition work is carried out in accordance with *Australian Standard AS 2601-2001: The Demolition of Structures*, or its latest version.

#### PROTECTION OF PUBLIC INFRASTRUCTURE

- 11. Unless the Proponent and the applicable authority agree otherwise, the Proponent shall:
  - (a) repair, or pay the full costs associated with repairing, any public infrastructure that is damaged by the project; and
  - (b) relocate, or pay the full costs associated with relocating, any public infrastructure that needs to be relocated as a result of the project.

Note: This condition does not apply to any damage to public infrastructure subject to compensation payable under the Mine Subsidence Compensation Act 1961, or to damage to roads caused as a result of general road usage.

#### **OPERATION OF PLANT AND EQUIPMENT**

- 12. The Proponent shall ensure that all plant and equipment used at the site, or in connection with the project, is:
  - (a) maintained in a proper and efficient condition; and
  - (b) operated in a proper and efficient manner.

## STAGED SUBMISSION OF STRATEGIES, PLANS OR PROGRAMS

- 13. With the approval of the Secretary, the Proponent may:
  - (a) submit any strategy, plan or program required by this approval on a progressive basis; and
  - (b) combine any strategy, plan, program, review, audit or report required by this approval with any similar strategy, plan, program, review, audit or report required under Project Approval 08\_0135 for the Moolarben Coal Project Stage 2.

#### Notes:

- While any strategy, plan or program may be submitted on a progressive basis, the Proponent will need to ensure that the existing operations on site are covered by suitable strategies, plans or programs at all times; and
- If the submission of any strategy, plan or program is to be staged, then the relevant strategy, plan or program must clearly describe the specific stage to which the strategy, plan or program applies, the relationship of this stage to any future stages, and the trigger for updating the strategy, plan or program.
- 13A. With the agreement of the Secretary, the Proponent may prepare a revision of or a stage of a strategy, plan or program without undertaking consultation with all parties nominated under the applicable condition in this consent.

#### **VOLUNTARY PLANNING AGREEMENT**

14. Within 12 months of this approval, the Proponent shall enter into a planning agreement with Council in accordance with:

- Division 6 of Part 4 of the EP&A Act; and the terms of the Proponent's offer to the Minister on 4 September 2007, which includes the matters set out in Appendix 4. (a) (b)

#### SCHEDULE 3

#### **ENVIRONMENTAL CONDITIONS - GENERAL**

#### NOISE

#### **Noise Criteria**

#### **Acquisition Upon Request**

1A. Upon receiving a written request for acquisition from an owner of the land listed in Table 1A, the Proponent shall acquire the land in accordance with the procedures in conditions 10 and 11 of Schedule 4.

Table 1A: Land subject to acquisition upon request

Receiver ID
32

Note: To interpret the land referred to in Table 1, see the applicable figures in Appendix 5.

## **Transitional Acquisition and Mitigation Arrangements**

#### 1B. (deleted)

1. The Proponent shall ensure that the noise generated by the Moolarben mine complex does not exceed the noise criteria in Table 1 at any residence on privately-owned land or the other specified locations.

Table 1: Noise criteria dB(A)

Land Number	Day	Evening	N	ight
Land Number	LAeq(15min)	LAeq(15min)	L <sub>Aeq(15min)</sub>	L <sub>A1(1min)</sub>
30, 63	39	39	39	45
70	37	37	37	45
75	36	36	36	45
31	36	35	35	45
All other privately owned residences	35	35	35	45
Ulan Primary School	35 (internal) - when in use			-
Ulan Anglican Church	35 (internal) - when in use			-
Goulburn River National Park Munghorn Gap Nature Reserve	50 when in use			-

Note: To interpret the land referred to in Table 1 see the applicable figures in Appendix 5.

Noise generated by the Moolarben mine complex is to be measured in accordance with the relevant requirements of the NSW Industrial Noise Policy. Appendix 6 sets out the meteorological conditions under which these criteria apply, and the requirements for evaluating compliance with these criteria.

However, these noise criteria do not apply if the Proponent has an agreement with the owner/s of the relevant residence or land to generate higher noise levels, and the Proponent has advised the Department in writing of the terms of this agreement.

#### **Land Acquisition Criteria**

2. If the noise generated by the Moolarben mine complex exceeds the criteria in Table 2A, , then upon receiving a written request for acquisition from an owner of the land listed in Table 2A, the Proponent shall acquire the land in accordance with the procedures in conditions 10 and 11 of Schedule 4.

Table 2A: Acquisition criteria dB(A) LAeq (15min)

Receiver ID	Day (L <sub>Aeq (15min)</sub> )	Evening (L <sub>Aeq (15min)</sub> )	Night (L <sub>Aeq (15min)</sub> )
63	43	43	42
All other privately-owned residences	40	40	40

Note: To interpret the land referred to Table 2A, see the applicable figures in Appendix 5.

3. If the noise generated by the Moolarben mine complex contributes to exceedances of the relevant criteria in Table 2 on more than 25% of any privately-owned land (and a dwelling could be built on that land under existing planning controls), the Proponent shall, upon receiving a written request for acquisition from the landowner, acquire the land in accordance with the procedures in conditions 10-11 of Schedule 4.

Table 2: Land acquisition criteria

Day/Evening/Night	Receiver
<b>L</b> Aeq(period)	
55/50/45	All privately-owned land

Note: Noise generated by the complex is to be measured in accordance with the relevant requirements of the NSW Industrial Noise Policy. Appendix 6 sets out the meteorological conditions under which these criteria apply, and the requirements for evaluating compliance with these criteria.

However, these noise criteria do not apply if the Proponent has an agreement with the owner/s of the relevant residence or land to generate higher noise levels, and the Proponent has advised the Department in writing of the terms of this agreement.

## **Noise Mitigation Criteria**

4. If the noise generated by the Moolarben mine complex exceeds the criteria in Table 3A, then upon receiving a written request the Proponent shall implement additional noise mitigation measures (such as double-glazing, insulation and/or air conditioning) at the residence in consultation with the landowner. These measures must be reasonable and feasible, and directed towards reducing the noise impacts of the project on the residence.

If within 3 months of receiving this request from the owner, the Proponent and the owner cannot agree on the measures to be implemented, or there is a dispute about the implementation of these measures, then either party may refer the matter to the Secretary for resolution.

Table 3A: Mitigation criteria dB(A) LAeq (15min)

Receiver ID	Day (LAeq (period))	Evening (L <sub>Aeq (15min)</sub> )	Night (LAeq (15min))
63	40	40	39
All privately owned residences other than those in Table 3	37	37	37

Note: To interpret the land referred to Table 3A, see the applicable figures in Appendix 5.

## **Mitigation Upon Request**

5. Upon receiving a written request from the owner of the residence on the land listed in Table 3, the Proponent shall implement additional noise mitigation measures (such as double-glazing, insulation and/or air conditioning) at the residence in consultation with the landowner. These measures must be reasonable and feasible, and directed towards reducing the noise impacts of the Moolarben mine complex on the residence.

If within 3 months of receiving this request from the owner, the Proponent and the owner cannot agree on the measures to be implemented, or there is a dispute about the implementation of these measures, then either party may refer the matter to the Secretary for resolution.

Table 3: Land subject to additional noise mitigation upon request

Receiver	D
30	

Note: To interpret the land referred to in Table 3 see the applicable figures in Appendix 5. However, these noise criteria do not apply if the Proponent has an agreement with the owner/s of the relevant residence or land to generate higher noise levels, and the Proponent has advised the Department in writing of the terms of this agreement.

#### **Operating Conditions**

- 6. The Proponent shall:
  - (a) implement best management practice to minimise the operational, road and rail noise of the project;
  - (b) operate a comprehensive noise management system on site that uses a combination of predictive meteorological forecasting and real-time noise monitoring data to guide the day to day planning of

- mining operations, and the implementation of both proactive and reactive noise mitigation measures to ensure compliance with the relevant conditions of this approval:
- (c) minimise the noise impacts of the project during meteorological conditions when the noise limits in this approval do not apply (see Appendix 6);
- (d) only use locomotives and rolling stock that are approved to operate on the NSW rail network in accordance with the noise limits in ARTC's EPL;
- (e) co-ordinate noise management with the noise management at Ulan and Wilpinjong mines to minimise cumulative noise impacts; and
- (f) carry out regular monitoring to determine whether the project is complying with the relevant conditions of this approval,

to the satisfaction of the Secretary.

#### **Noise Management Plan**

- 7. The Proponent shall prepare and implement a Noise Management Plan for the project to the satisfaction of the Secretary. This plan must:
  - (a) be prepared in consultation with the EPA and be submitted to the Secretary for approval by 31 March 2015;
  - (b) describe the measures that would be implemented to ensure compliance with the noise criteria and operating conditions in this approval;
  - (c) describe the proposed noise management system in detail;
  - (d) include a monitoring program that:
    - uses attended noise monitoring to evaluate compliance of the project against the noise criteria in this approval;
    - includes a program to calibrate and validate the real-time noise monitoring results with the
      attended monitoring results over time (so the real-time noise monitoring program can be
      used as a better indicator of compliance with the noise criteria in this approval and trigger for
      further attended monitoring);
    - evaluates and reports on:
      - the effectiveness of the noise management system; and
      - compliance against the noise operating conditions; and
    - defines what constitutes a noise incident, and includes a protocol for identifying and notifying the Department and relevant stakeholders of any noise incidents.

#### **BLASTING**

## **Blasting Criteria**

8. The Proponent shall ensure that the blasting on the Moolarben mine complex does not cause exceedances of the criteria in Table 4.

Table 4: Blasting criteria

Location	Airblast overpressure (dB(Lin Peak))	Ground vibration (mm/s)	Allowable exceedance
Residence on privately owned	120	10	0%
land, churches and schools	115	5	5% of the total number of blasts over a period of 12 months
All public infrastructure	-	(or a limit determined by the structural design methodology in AS 2187.2-2006, or its latest version, or other alternative limit for public infrastructure, to the satisfaction of the Secretary)	0%

However, these criteria do not apply if the Proponent has a written agreement with the relevant owner, and has advised the Department in writing of the terms of this agreement.

## **Blasting Hours**

9. The Proponent shall only carry out blasting on the site between 9am and 5pm Monday to Saturday inclusive. No blasting is allowed on Sundays, public holidays, or at any other time without the written approval of the Secretary.

#### **Blasting Frequency**

- 10. The Proponent may carry out a maximum of:
  - (a) 2 blasts a day; and
  - (b) 9 blasts a week, averaged over a calendar year,

at the Moolarben mine complex.

This condition does not apply to blasts that generate ground vibration of 0.5 mm/s or less at any residence on privately-owned land, blasts misfires or blasts required to ensure the safety of the mine or its workers.

Note: For the purposes of this condition, a blast refers to a single blast event, which may involve a number of individual blasts fired in quick succession in a discrete area of the mine.

## **Property Inspections**

- 11. If the Proponent receives a written request from the owner of any privately-owned land within 2 kilometres of any approved open cut mining pit on site for a property inspection to establish the baseline condition of any buildings and/or structures on his/her land, or to have a previous property inspection updated, then within 2 months of receiving this request the Proponent shall:
  - (a) commission a suitably qualified, experienced and independent person, whose appointment is acceptable to both parties to:
    - establish the baseline condition of any buildings and other structures on the land, or update the previous property inspection report; and
    - identify measures that should be implemented to minimise the potential blasting impacts of the project on these buildings and/or structures; and
  - (b) give the landowner a copy of the new or updated property inspection report.

If there is a dispute over the selection of the suitably qualified, experienced and independent person, or the Proponent or the landowner disagrees with the findings of the property inspection report, either party may refer the matter to the Secretary for resolution.

## **Property Investigations**

- 12. If the owner of any privately-owned land claims that buildings and/or structures on his/her land have been damaged as a result of blasting on the site, then within 2 months of receiving this claim the Proponent shall:
  - (a) commission a suitably qualified, experienced and independent person, whose appointment is acceptable to both parties to investigate the claim; and
  - (b) give the landowner a copy of the property investigation report.

If this independent property investigation confirms the landowner's claim, and both parties agree with these findings, then the Proponent shall repair the damage to the satisfaction of the Secretary.

If there is a dispute over the selection of the suitably qualified, experienced and independent person, or the Proponent or the landowner disagrees with the findings of the independent property investigation, then either party may refer the matter to the Secretary for resolution.

### **Operating Conditions**

- 13. The Proponent shall:
  - (a) implement best practice blasting management to:
    - protect the safety of people and livestock in the surrounding area;
    - protect public or private infrastructure/property in the surrounding area from any damage;
       and
    - minimise the dust and fume emissions of any blasting;
  - (b) operate a suitable system to enable the public to get up-to-date information on the proposed blasting Schedule on site; and
  - co-ordinate the timing of blasting on site with the timing of blasting at the Ulan and Wilpinjong mines to minimise cumulative blasting impacts,

to the satisfaction of the Secretary.

- 14. The Proponent shall not undertake blasting on site within 500 metres of:
  - (a) any public road:
  - (b) the Gulgong to Sandy Hollow Railway Line;
  - (c) the Wollar-Wellington 330kV Transmission Line; or
  - (d) any land outside the site not owned by the Proponent,

unless the Proponent has:

demonstrated to the satisfaction of the Secretary that the blasting can be carried out closer
to the infrastructure or land without compromising the safety of people or livestock or
damaging the infrastructure and/or other buildings and structures; and

- updated the Blast Management Plan to include the specific measures that would be implemented while blasting is being carried out within 500 metres of the infrastructure or land; or
- a written agreement with the relevant infrastructure owner or landowner to allow blasting to be carried out closer to the infrastructure or land, and the Proponent has advised the Department in writing of the terms of this agreement.

## **Blast Management Plan**

- 15. The Proponent shall prepare and implement a Blast Management Plan for the project prior to undertaking any blasting on site to the satisfaction of the Secretary. This plan must:
  - (a) be prepared in consultation with the EPA and be submitted to the Secretary for approval by 31 March 2015;
  - (b) describe the measures that would be implemented to ensure compliance with the blast criteria and operating conditions of this approval;
  - (c) propose and justify any alternative ground vibration limits for public infrastructure in the vicinity of the site (if relevant); and
  - (d) include a monitoring program for evaluating compliance with the blasting criteria and operating conditions of this approval.

#### **AIR QUALITY**

#### Odour

16. The Proponent shall ensure that no offensive odours, as defined under the POEO Act, are emitted from the site.

#### **Air Quality Criteria**

17. The Proponent shall ensure that all reasonable and feasible avoidance and mitigation measures are employed so that particulate matter emissions generated by the Moolarben mine complex do not cause exceedances of the criteria listed in Tables 5, 6 and 7 at any residence on privately owned land.

Table 5: Long term impact assessment criteria for particulate matter

Pollutant	Averaging period	<sup>d</sup> Criterion
Total suspended particulate (TSP) matter	Annual	<sup>a</sup> 90 μg/m³
Particulate matter < 10 µm (PM <sub>10</sub> )	Annual	<sup>a</sup> 30 μg/m <sup>3</sup>

Table 6: Short term impact assessment criterion for particulate matter

Pollutant	Averaging period	<sup>d</sup> Criterion
Particulate matter < 10 µm (PM <sub>10</sub> )	24 hour	<sup>a</sup> 50 μg/m <sup>3</sup>

Table 7: Long term impact assessment criteria for deposited dust

Pollutant	Averaging period	Maximum increase in deposited dust level	Maximum total deposited dust level
<sup>c</sup> Deposited dust	Annual	<sup>b</sup> 2 g/m <sup>2</sup> /month	<sup>a</sup> 4 g/m <sup>2</sup> /month

Notes to Tables 5-7:

## **Mine-owned Land**

18. The Proponent shall ensure that all reasonable and feasible avoidance and mitigation measures are employed so that particulate matter emissions generated by the Moolarben mine complex do not cause exceedances of the criteria listed in Tables 8, 9 and 10 at any occupied residence on mine-owned land (including land owned by another mine) unless:

<sup>&</sup>lt;sup>a</sup> Cumulative (i.e. incremental increase in concentrations due to the Moolarben mine complex plus background concentrations due to all other sources);

b Incremental impact (i.e. incremental increase in concentrations due to the Moolarben mine complex on its own);

<sup>&</sup>lt;sup>C</sup> Deposited dust is to be assessed as insoluble solids as defined by Standards Australia, AS/NZS 3580.10.1:2003: Methods for Sampling and Analysis of Ambient Air - Determination of Particulate Matter - Deposited Matter - Gravimetric Method; and

<sup>&</sup>lt;sup>d</sup> Excludes extraordinary events such as bushfires, prescribed burning, dust storms, fire incidents, **illegal activities** or any other activity agreed by the Secretary.

- (a) the tenant and landowner has been notified of any health risks associated with such exceedances in accordance with the notification requirements under Schedule 4 of this approval;
- (b) the tenant of any land owned by the Proponent can terminate their tenancy agreement without penalty at any time, subject to giving reasonable notice, and the Proponent uses its best endeavours to provide assistance with relocation and sourcing of alternative accommodation;
- (c) air mitigation measures such as air filters, a first flush roof water drainage system and/or air conditioning) are installed at the residence, if requested by the tenant and landowner (if the residences is owned by another mine);
- (d) particulate matter air quality monitoring is regularly undertaken to inform the tenant and landowner of the actual particulate emissions; and
- data from this monitoring is presented to the tenant in an appropriate format, for a medical practitioner to assist the tenant in making informed decisions on the health risks associated with occupying the property,

to the satisfaction of the Secretary.

#### **Air Quality Acquisition Criteria**

19. If particulate matter emissions generated by the Moolarben mine complex exceed the incremental criteria, or contribute to an exceedance of the relevant cumulative criteria, in Tables 8, 9 and 10 at any residence on privately-owned land or on more than 25% of any privately-owned land (and a dwelling could be built on that land under existing planning controls), then upon receiving a written request for acquisition from the landowner, the Proponent shall acquire the land in accordance with the procedures in conditions 10-11 of Schedule 4.

Table 8: Long term land acquisition criteria for particulate matter

Pollutant	Averaging period	<sup>d</sup> Criterion
Total suspended particulate (TSP) matter	Annual	<sup>a</sup> 90 μg/m <sup>3</sup>
Particulate matter < 10 μm (PM <sub>10</sub> )	Annual	<sup>a</sup> 30 μg/m <sup>3</sup>

Table 9: Short term land acquisition criteria for particulate matter

Pollutant	Averaging period	<sup>d</sup> Criterion	Basis
Particulate matter < 10 μm (PM10)	24 hour	<sup>b</sup> 50 μg/m <sup>3</sup>	Increment <sup>b</sup>

Table 10: Long term land acquisition criteria for deposited dust

Pollutant	Averaging period	Maximum increase in deposited dust level	Maximum total deposited dust level
<sup>c</sup> Deposited dust	Annual	<sup>b</sup> 2 g/m <sup>2</sup> /month	<sup>a</sup> 4 g/m <sup>2</sup> /month

Notes to Tables 8-10:

#### **Operating Conditions**

- 20. The Proponent shall:
  - (a) implement best management practice to minimise the off-site odour, fume and dust emissions of the project;
  - (b) implement all reasonable and feasible measures to minimise the release of greenhouse gas emissions from the site:
  - (c) minimise any visible off-site air pollution generated by the project;
  - (d) minimise the surface disturbance of the site;
  - (e) operate a comprehensive air quality management system that uses a combination of predictive meteorological forecasting and real-time air quality monitoring data to guide the day to day planning of mining operations and the implementation of both proactive and reactive air quality mitigation measures to ensure compliance with the relevant conditions of this approval;
  - (f) minimise the air quality impacts of the project during adverse meteorological conditions and extraordinary events (see Note d under Table 9); and
  - (g) co-ordinate the air quality management on site with the air quality management at the Ulan and Wilpinjong mines to minimise cumulative air quality impacts,

<sup>&</sup>lt;sup>a</sup> Cumulative (i.e. incremental increase in concentrations due to the Moolarben mine complex plus background concentrations due to all other sources);

<sup>&</sup>lt;sup>b</sup> Incremental impact (i.e. incremental increase in concentrations due to the Moolarben mine complex on its own);

<sup>&</sup>lt;sup>C</sup> Deposited dust is to be assessed as insoluble solids as defined by Standards Australia, AS/NZS 3580.10.1:2003: Methods for Sampling and Analysis of Ambient Air - Determination of Particulate Matter - Deposited Matter - Gravimetric Method; and

<sup>&</sup>lt;sup>d</sup> Excludes extraordinary events such as bushfires, prescribed burning, dust storms, fire incidents, **illegal activities** or any other activity agreed by the Secretary.

#### **Air Quality Management Plan**

- 20A. The Proponent shall prepare and implement an Air Quality Management Plan for the project to the satisfaction of the Secretary. This plan must:
  - (a) be prepared in consultation with the EPA and be submitted to the Secretary for approval by 31 March 2015;
  - (b) describe the measures that would be implemented to ensure compliance with the relevant air quality criteria and operating conditions of this approval:
  - (c) describe the air quality management system;
  - (d) include an air quality monitoring program that:
    - uses a combination of real-time and supplementary monitors to evaluate the performance of the project against the air quality criteria in this approval;
    - adequately supports the air quality management system;
    - evaluates and reports on the:
      - the effectiveness of the air quality management system; and
      - compliance against the air quality operating conditions;
    - defines what constitutes an air quality incident, and includes a protocol for identifying and notifying the Department and relevant stakeholders of any air quality incidents.

#### **METEOROLOGICAL MONITORING**

- 20B. For the life of the project, the Proponent shall ensure that there is a meteorological station in the vicinity of the site that:
  - (a) complies with the requirements in the Approved Methods for Sampling of Air Pollutants in New South Wales guideline; and
  - (b) is capable of continuous real-time measurement of temperature lapse rate in accordance with the NSW Industrial Noise Policy, unless a suitable alternative is approved by the Secretary following consultation with the EPA.

#### **ULAN PUBLIC SCHOOL**

- 20C. The Proponent shall consult with DEC and, if requested:
  - (a) implement agreed reasonable and feasible measures to ameliorate potential noise and/or dust impacts to Ulan Public School; or
  - (b) on a reasonable basis relating to the adverse effect of noise and/or dust from the project, contribute to or meet reasonable costs toward relocating the school.

21-25. (deleted)

26-28. (deleted)

## WATER

#### **Water Supply**

- 29. The Proponent shall ensure that:
  - (a) it has sufficient water for all stages of the project, and if necessary, adjust the scale of operations on site to match its available water supply; and
  - (b) any water supply constraints do not compromise any aspect of the environmental performance of the mine.

Note: Under the Water Act 1912 and/or the Water Management Act 2000, the Proponent is required to obtain the necessary water licences for the project.

#### **Compensatory Water Supply**

30. The Proponent shall provide a compensatory water supply to any landowner of privately owned land whose water supply is adversely and directly impacted (other than an impact that is negligible) as a result of the project, in consultation with DPI Water, and to the satisfaction of the Secretary.

The compensatory water supply measures must provide an alternative long-term supply of water that is equivalent to the loss attributed to the project. Equivalent water supply should be provided (at least on an interim basis) within 24 hours of the loss being identified.

If the Proponent and the landowner cannot agree on the measures to be implemented, or there is a dispute about the implementation of these measures, then either party may refer the matter to the Secretary for resolution.

If the Proponent is unable to provide an alternative long-term supply of water, then the Proponent shall provide alternative compensation to the satisfaction of the Secretary.

### **Water Pollution**

Unless an EPL authorises otherwise, the Proponent shall comply with section 120 of the POEO Act.

## **Water Management Performance Measures**

The Proponent shall comply with the performance measures in Table 11 to the satisfaction of the Secretary.

Table 11: Water Management Performance Measur	
Feature	Performance Measure
Water Management - General	<ul> <li>Minimise cumulative water impacts with the other mines in the region</li> <li>Maximise water sharing with the other mines in the region</li> <li>Minimise the use of clean water on site</li> </ul>
The Drip	• Nil
Construction and operation of linear infrastructure	Design, install and maintain erosion and sediment controls generally in accordance with the series Managing Urban Stormwater: Soils and Construction including Volume 1, Volume 2A – Installation of Services and Volume 2C – Unsealed Roads
	Design, install and maintain the infrastructure within 40 m of watercourses generally in accordance with the Guidelines for Controlled Activities on Waterfront Land (DPI 2007), or its latest version
	Design, installation and maintenance of creek crossings generally in accordance with the Policy and Guidelines for Fish Friendly Waterway Crossings (NSW Fisheries, 2003) and Why Do Fish Need To Cross The Road? Fish Passage Requirements for Waterway Crossings (NSW Fisheries 2003), or their latest versions
Mine Sediment Dams	Design, install and maintain the dams generally in accordance with the series Managing Urban Stormwater: Soils and Construction – Volume 1 and Volume 2E Mines and Quarries
Clean water diversion & storage infrastructure	<ul> <li>Use best endeavours to upgrade the existing clean water systems to capture and convey the 100 year ARI flood</li> <li>Maximise as far as reasonable and feasible the diversion of clean water around disturbed areas on site</li> </ul>
Mine water storages	<ul> <li>Mine water storage infrastructure is designed to store a 50 year ARI 72 hour storm event</li> <li>On-site storages (including tailings dams, mine infrastructure dams, groundwater storage and treatment dams) are suitably lined to comply with a permeability standard of &lt; 1 x 10<sup>-9</sup> m/s</li> </ul>
Tailings, acid forming and potentially acid forming materials	In-pit emplacement, encapsulation or capping to prevent the migration of pollutants beyond the pit shell
In-pit emplacement of tailings, acid forming and potentially acid forming materials	<ul> <li>Emplacement, encapsulation and capping to prevent or minimise the migration of pollutants beyond the pit shell of seepage from out of pit emplacement areas</li> <li>Adequate freeboard within the pit void to minimise the risk of discharge to surface waters</li> </ul>
Chemical and hydrocarbon storage	Chemical and hydrocarbon products to be stored in bunded areas in accordance with the relevant Australian Standard
Aquatic and riparian ecosystem, including the relevant sections of Moolarben Creek, Bora Creek and the Goulburn River	<ul> <li>Maintain or improve baseline channel stability</li> <li>Develop site-specific in-stream water quality objectives in accordance with ANZECC 2000 and Using the ANZECC Guidelines and Water Quality Objectives in NSW procedures (DECC 2006), or its latest version</li> </ul>

## **Water Management Plan**

33. The Proponent shall prepare and implement a Water Management Plan for the project to the satisfaction of the Secretary. This plan must:

- (a) be prepared in consultation with DPI Water and the EPA, by suitably qualified and experienced persons whose appointment has been approved by the Secretary and be revised and submitted to the Secretary for approval by 31 October 2016;
- (a1) include reference to the National Water Quality Management Strategy;
- (a2) include detailed performance criteria and describe measures to ensure that the Proponent complies with the Water Management Performance Measures (see Table 11);
- (b) in addition to the standard requirements for management plans (see Condition 3 of Schedule 5), this plan must include a:
  - (i) <u>Site Water Balance</u> that:
    - includes details of:
      - sources and security of water supply, including contingency planning for future reporting periods;
      - water use and management on site, including details of water sharing between neighbouring mining operations;
      - reporting procedures, including the preparation of a site water balance for each calendar year;
    - describes the measures that would be implemented to:
      - minimise clean water use on site;
      - maximise water sharing with the other mines in the region;
  - (ii) Surface Water Management Plan, that includes:
    - detailed baseline data on water flows and quality in the water bodies that could be affected by the project;
    - a detailed description of the water management system on site;
    - detailed plans, including design objectives and performance criteria, for the:
      - in-pit emplacement areas for tailings, acid forming and potentially acid forming materials:
      - final voids (see the Rehabilitation Objectives in Table 13);
    - detailed performance criteria for the following, including trigger levels for investigating any potentially adverse impacts associated with the project:
      - the water management system;
      - downstream surface water quality;
      - downstream flooding impacts and
      - stream and riparian vegetation health for Moolarben Creek, Bora Creek, and the Goulburn River;
    - a program to monitor and report on:
      - the effectiveness of the water management system; and
      - surface water flows and quality, stream and riparian vegetation health in the watercourses that could be affected by the project; and
      - downstream flooding impacts;
    - reporting procedures for the results of the monitoring program; and
    - a plan to respond to any exceedances of the performance criteria, and mitigate any adverse surface water impacts of the project;
  - (iii) Groundwater Management Plan, that includes:
    - detailed baseline data on groundwater levels, yield and quality in the region and privately-owned groundwater bores that could be affected by the project;
    - groundwater assessment criteria, including trigger levels for investigating any potentially adverse groundwater impacts and detailed justification for those trigger levels;
    - a program to monitor and report on:
      - groundwater inflows to the underground and open cut mining operations;
      - the seepage/leachate from water storages, emplacements, backfilled voids and final voids:
      - background changes in groundwater yield/quality against mine-induced changes;
      - impacts of the project on:
        - regional and local (including alluvial) aquifers;
        - groundwater supply of potentially affected landowners; and
        - groundwater dependent ecosystems (including the Drip) and riparian vegetation;
      - a program to validate the groundwater model for the project, and compare the monitoring results with modelled predictions; and
    - a plan to respond to any exceedances of the groundwater assessment criteria.
  - (iv) a protocol that has been prepared in consultation with the owners of the Ulan and Wilpinjong mines to:
    - minimise cumulative water quality impacts;
    - review opportunities of increased water sharing between these projects;
    - co-ordinate water quality monitoring programs as far as practicable;

- undertake joint investigations/studies in relation to complaints/exceedences of trigger levels where cumulative impacts are considered likely; and
- co-ordinate modelling programs for validation, re-calibration and re-running of groundwater models.

#### **BIODIVERSITY**

## **Biodiversity Offset Strategy**

34. The Proponent shall implement the biodiversity offset strategy for the project summarised in Table 12, and shown conceptually in Appendix 8, to the satisfaction of the Secretary.

Table 12: Summary of Biodiversity Offset Strategy

Area	Offset Type	Minimum Size Hectares
Area 3 Property 6	Conserve:  • 6 ha of existing EEC Enhance and conserve:  • 2.6 ha of regenerating EEC	8.6
Areas 1, 2 and 3 Properties 6, 10, 12, 13, 14 and 15	<ul> <li>Enhance existing vegetation:</li> <li>1282 ha of native vegetation</li> <li>Revegetate:</li> <li>48 ha of existing disturbed land to EEC</li> </ul>	1330
Area 1 Properties 12, 13, 14 and 15	Revegetate:  153 ha of cleared land to native vegetation	153
Clark	<ul><li>Enhance existing vegetation:</li><li>300 ha of existing native vegetation</li><li>32 ha of EEC</li></ul>	332
Clifford	<ul><li>Enhance existing vegetation:</li><li>19 ha of native vegetation</li><li>62 ha of EEC</li></ul>	81
Elward	<ul><li>Enhance existing vegetation:</li><li>146 ha of native vegetation</li><li>24 ha of EEC</li></ul>	170
Property 5	<ul><li>Enhance existing vegetation:</li><li>40 ha of native vegetation</li><li>25 ha of EEC</li></ul>	65
Properties 24 and 25	<ul><li>Enhance existing vegetation:</li><li>59 ha of native vegetation</li><li>4 ha of EEC</li></ul>	63
Bobadeen	<ul><li>Enhance existing vegetation:</li><li>8 ha of native vegetation</li><li>159 ha of EEC</li></ul>	167
Moolarmoo	<ul><li>Enhance existing vegetation:</li><li>25 ha of native vegetation</li><li>19 ha of EEC</li></ul>	44

Note: The EEC referred to in this table is the White Box Yellow Box Blakely's Red Gum Woodland as defined under the TSC Act and White Box Yellow Box Blakely's Red Gum Grassy Woodland as defined under the EPBC Act.

## **Long Term Security of Offset**

35. By the end of June 2015, unless otherwise agreed by the Secretary, the Proponent shall make suitable arrangements to provide appropriate long-term security for the offset areas in Table 12 in perpetuity, in consultation with OEH and to the satisfaction of the Secretary.

Note: The preferred mechanisms for the provision of long-term conservation security are via Biobanking Arrangements and additions to the OEH Estate.

## **Biodiversity Management Plan**

- 36. The Proponent shall prepare and implement a Biodiversity Management Plan for the project to the satisfaction of the Secretary. This plan must:
  - (a) be prepared in consultation with OEH and be submitted to the Secretary for approval by 31 March 2015:
  - (b) describe the short, medium, and long term measures that would be implemented to:
    - manage the remnant vegetation and habitat on the site and in the offset areas;
    - minimise biodiversity impacts of the project; and

- implement the biodiversity offset strategy, including detailed performance and completion criteria;
- (c) include detailed performance and completion criteria for evaluating the performance of the biodiversity offset strategy, and triggering remedial action (if necessary);
- (d) include a detailed description of the measures that would be implemented for:
  - enhancing the quality of existing vegetation and fauna habitat;
  - restoring native vegetation and fauna habitat on the biodiversity offset areas through focusing on assisted natural regeneration, targeted vegetation establishment and the introduction of naturally scarce fauna habitat features (where necessary);
  - maximising the salvage of resources within the approved disturbance area including vegetative, soil and cultural heritage resources – for beneficial reuse in the enhancement of the biodiversity areas or rehabilitation area;
  - rehabilitating the environmental bunds on site as soon as practicable and maintaining the landscaping on the bunds once it has been established;
  - collecting and propagating seed;
  - minimising the impacts on fauna on site, including undertaking pre-clearance surveys;
  - managing any potential conflicts between the proposed restoration works in the biodiversity areas and any Aboriginal heritage values (both cultural and archaeological);
  - managing salinity;
  - controlling weeds and feral pests;
  - controlling erosion;
  - managing grazing and agriculture on site;
  - controlling access; and
  - bushfire management;
- (e) include a seasonally-based program to monitor and report on the effectiveness of these measures, and progress against the detailed performance and completion criteria;
- (f) identify the potential risks to the successful implementation of the biodiversity offset strategy, and include a description of the contingency measures that would be implemented to mitigate against these risks; and
- (g) include details of who would be responsible for monitoring, reviewing, and implementing the plan.

## **Conservation Bond**

- 37. By 30 June 2015, unless otherwise agreed by the Secretary, the Proponent shall lodge a Conservation Bond with the Department to ensure that the biodiversity offset strategy is implemented in accordance with the performance and completion criteria of the Biodiversity Management Plan. The sum of the bond shall be determined by:
  - (a) calculating the full cost of implementing the biodiversity offset strategy (other than land acquisition costs); and
  - (b) employing a suitably qualified quantity surveyor to verify the calculated costs, to the satisfaction of the Secretary.

If the offset strategy is completed generally in accordance with the completion criteria in the Biodiversity Management Plan to the satisfaction of the Secretary, the Secretary will release the bond.

If the offset strategy is not completed generally in accordance with the completion criteria in the Biodiversity Management Plan, the Secretary will call in all, or part of, the conservation bond, and arrange for the satisfactory completion of the relevant works.

## Notes:

- Existing bonds which have been paid for the Redhills, Area 1, Area 2 and Area 3 biodiversity offset areas remain current and are satisfactory to fulfill the requirements of this condition for those areas;
- Alternative funding arrangements for long-term management of the Biodiversity Offset Strategy, such as provision of
  capital and management funding as agreed by OEH as part of a Biobanking Agreement or transfer to conservation
  reserve estate can be used to reduce the liability of the conservation and biodiversity bond, and
- The sum of the bond may be reviewed in conjunction with any revision to the biodiversity offset strategy.

#### **HERITAGE**

#### **Protection of Aboriginal Heritage Items**

38. Unless otherwise authorised under the NP&W Act, the Proponent shall ensure that the project does not cause any direct or indirect impact on the identified Aboriginal heritage items located outside the approved disturbance area of the project.

Note: Identified Aboriginal heritage items are listed in Appendix 9.

#### **Heritage Management Plan**

39. The Proponent shall prepare and implement a Heritage Management Plan for the project to the satisfaction of the Secretary within six (6) months from the date of approval for MOD 9. This plan must:

- (a) be prepared by suitably qualified and experienced persons whose appointment has been endorsed by the Secretary;
- (b) be prepared in consultation with OEH and the Aboriginal stakeholders (in relation to the management of Aboriginal heritage values);
- (c) include results of further archaeological survey of the 10 hectares of land (as identified on Figure 10 of Appendix F of the EA) that has not been surveyed, and any land adjacent to the open cut mines that has not been surveyed and may be subject to blasting impacts;
- (d) include the following for the management of Aboriginal Heritage:
  - a detailed archaeological test excavation and potential salvage program for site S1MC331;
  - a detailed archaeological test excavation and potential salvage program for sites S1MC343 and S1MC344, if it is determined by a qualified archaeologist that these sites may be subject to impacts associated with blasting;
  - a description of the measures that would be implemented for:
    - protecting, monitoring and/or managing the heritage sites/items identified in Appendix 9 and any sites identified during the surveys required in (c) above;
    - conserving the sites outside the surface disturbance area, including measures that would be implemented to secure, analyse and record the sites at risk of subsidence and/or blasting;
    - managing the discovery of any human remains or previously unidentified Aboriginal objects on site;
    - maintaining and managing reasonable access for Aboriginal stakeholders to heritage items on site:
    - ongoing consultation with the Aboriginal stakeholders in the conservation and management of Aboriginal cultural heritage both on site and within any Aboriginal heritage conservation areas; and
    - ensuring any workers on site receive suitable heritage inductions prior to carrying out any development on site, and that suitable records are kept of these inductions;
  - a strategy for the storage of any heritage items salvaged on site, both during the project and in the long term;
- (e) include a detailed plan for the implementation of the mitigation and management measures outlined for the specified heritage items in Appendix 10, including archival recording, historical research and archaeological assessment prior to any disturbance.

40-53. (deleted)

#### **TRANSPORT**

#### **Road Works**

- 54. Prior to the commencement of mining operations in open cut 2, the Proponent shall divert or close Carrs Gap Road to the satisfaction of Council.
- 55. Prior to the commencement of mining operations in open cut 3, the Proponent shall divert or close Moolarben Road to the satisfaction of Council.

Note: These road works must be constructed in accordance with the relevant RMS or Austroads standards, and signposted and lit in accordance AS 1742 – Manual of Uniform Traffic Control Devices and AS/NZS 1158: 2005 – Lighting for Roads and Public Spaces.

#### **Ulan Road Strategy**

- 56. The Proponent shall:
  - work with Council and the owners of the Ulan and Wilpinjong mines to agree to develop a detailed plan for the implementation of the Ulan Road Strategy; and
  - (b) make financial contributions towards the implementation of this detailed plan, in accordance with the requirements in the plan, with its share of the mining companies' contribution for the implementation of the strategy to be proportionate to its share of mining-related traffic to be generated on the road during the life of the strategy.

If there is any dispute between the various parties involved in either the development of the detailed plan for the implementation of the strategy, or the implementation of the strategy, then any of the parties may refer the matter to the Secretary for resolution.

### 57. (deleted)

#### TRAFFIC MANAGEMENT

- 58. The Proponent shall:
  - (a) schedule the shift changes on site to occur outside of school bus hours; and

(b) co-ordinate the shift changes on site with the shift changes of the adjoining Ulan and Wilpinjong mines to minimise the potential cumulative traffic impacts of the shift changes at the three mines.

## Rail Transport - West

- 59. The Proponent shall not transport any coal west of the site through Gulgong and Mudgee without the written approval of the Secretary. In seeking this approval, the Proponent shall submit a report to the Secretary that:
  - (a) has been prepared in consultation with Council;
  - (b) demonstrates that the railway line has been suitably upgraded to accommodate the proposed coal train traffic:
  - (c) describes:
    - the expected tonnages, train size, number, and rail scheduling of the proposed coal train movements (both laden and unladen);
    - the measures that would be implemented to minimise, mitigate and/or manage the ongoing environmental effects of these coal train movements; and
    - how the performance of these measures would be monitored.

#### **Monitoring of Coal Transport**

- 60. The Proponent shall monitor the:
  - (a) amount of coal transported from the site each year; and
  - (b) date and time of each train movement generated by the project.

#### **VISUAL**

## **Additional Visual Impact Mitigation**

Upon receiving a written request from the owner of any residence on privately-owned land which has, or would have, significant direct views of the mining operations and infrastructure on site during the project, the Proponent shall implement additional visual impact mitigation measures (such as landscaping treatments or vegetation screens) to reduce the visibility of these mining operations and infrastructure from the residences on their properties.

These mitigation measures must be reasonable and feasible, and must be implemented within a reasonable timeframe.

If the Proponent and the owner cannot agree on the measures to be implemented, or there is a dispute about the implementation of these measures, then either party may refer the matter to the Secretary for resolution.

#### Notes:

- The additional visual impact mitigation measures must be aimed at reducing the visibility of the mining operations on site from significantly affected residences, and do not require measures to reduce the visibility of the mining operations from other locations on the affected properties.
- The additional visual impact mitigation measures do not necessarily have to include the implementation of measures on the affected property itself (i.e. the additional measures could involve the implementation of measures outside the affected property boundary that provide an effective reduction in visual impacts).

## **Operating Conditions**

- 62. The Proponent shall:
  - (a) implement best management practice to minimise the visual and off-site lighting impacts of the project;
  - (b) ensure no fixed outdoor lights shine above the horizontal;
  - (c) ensure no in-pit mobile lighting rigs shine above the pit wall and other mobile lighting rigs do not shine above the horizontal;
  - (d) ensure that all external lighting associated with the project complies with Australian Standard AS4282 (INT) 1997 Control of Obtrusive Effects of Outdoor Lighting or its latest version;
  - (e) provide for the establishment of trees and shrubs and/or the construction of mounding or bunding to minimise visual and lighting impacts on the Proponent's land adjoining public roads with views of the site;
  - (f) ensure that the visual appearance of all buildings, structures, facilities or works (including paint colours and specifications) is aimed at blending as far as possible with the surrounding landscape, to the satisfaction of the Secretary.

#### **BUSHFIRE MANAGEMENT**

- 63. The Proponent shall:
  - (a) ensure that the project is suitably equipped to respond to any fires on site; and

(b) assist the RFS and emergency services as much as practicable if there is a fire in the vicinity of the site.

#### **WASTE**

- 64. The Proponent shall:
  - (a) implement all reasonable and feasible measures to minimise the waste (including coal reject) generated by the project;
  - (b) ensure that the waste generated by the project is appropriately stored, handled and disposed of;
  - (c) monitor and report on effectiveness of the waste minimisation and management measures in the Annual Review.

#### **REHABILITATION**

## **Rehabilitation Objectives**

65. The Proponent shall rehabilitate the site to the satisfaction of the Secretary Industry. This rehabilitation must be generally consistent with the proposed rehabilitation described in the EA (and depicted conceptually in the figure in Appendix 8), and comply with the objectives in Table 13.

Table 13: Rehabilitation Objectives

Feature	<b>Objective</b>
Mine site (as a whole)	<ul> <li>Safe, stable and non-polluting;</li> <li>Constructed landforms are to drain to the natural environment (excluding the final voids);</li> <li>Final landforms are to be consistent with the surrounding topography of the area, taking into account relief patterns and principles; and</li> <li>Minimise visual impact of final landforms as far as is reasonable and feasible.</li> </ul>
Final Voids	<ul> <li>Minimise the size and depth of final voids so far as is reasonable and feasible, subject to meeting the objectives below;</li> <li>Minimise the drainage catchment of the final void so far as is reasonable and feasible;</li> <li>Negligible high wall instability risk;</li> <li>The size and depth of the final voids must be designed having regard to their function as long-term groundwater sinks, to ensure that groundwater flows across the back-filled pit towards the final void; and</li> <li>Minimise risk of flood interaction for all flood events up to and including the Probable Maximum Flood level.</li> </ul>
Water quality	<ul> <li>Water retained on site is fit for the intended land use (s) for the postmining domain(s).</li> <li>The potential ecological, hydrological and geomorphic impacts from post-mining water discharges on receiving creeks are assessed and appropriate mitigation measures are effectively implemented as part of the closure plan.</li> </ul>
Surface infrastructure	To be decommissioned and removed, unless the Executive Director, Mineral Resources agrees otherwise.
Agricultural land	• Establish agricultural land in areas indicated in the figure in Appendix 8 to a similar agricultural suitability to that existing prior to mining.
Other Land	<ul> <li>Restore ecosystem function, including maintaining or establishing self-sustaining ecosystems comprised of:</li> <li>native forests and woodland, including EECs;</li> <li>habitat for threatened fauna species; and</li> <li>wildlife corridors (as indicated in the figure in Appendix 8).</li> </ul>
Community	<ul> <li>Ensure public safety; and</li> <li>Minimise the adverse socio-economic effects associated with mine closure.</li> </ul>

## **Progressive Rehabilitation**

66. The Proponent shall rehabilitate the site progressively. That is, as soon as reasonably practicable following disturbance. All reasonable and feasible measures must be taken to minimise the total area exposed for dust generation at any time. Interim rehabilitation strategies shall be employed when areas prone to dust generation cannot yet be permanently rehabilitated.

Note: It is accepted that some parts of the site that are progressively rehabilitated may be subject to further disturbance at some later stage of the project.

67. The Proponent shall progressively landscape the environmental bunds on site.

#### **Rehabilitation Management Plan**

- 68. The Proponent shall prepare and implement a Rehabilitation Management Plan for the project to the satisfaction of the Executive Director, Mineral Resources. This plan must:
  - (a) be prepared in consultation with the Department, DPI Water, OEH, Council and the CCC;
  - (b) be submitted to the Executive Director, Mineral Resources for approval by 31 March 2015;
  - (c) be prepared in accordance with any relevant DRE guideline;
  - (c1) provide for the periodic review and updating of the rehabilitation plans and management strategies to ensure best practice landform design and establishment strategies are employed
  - (d) describe how the rehabilitation of the site would be integrated with the implementation the biodiversity offset strategy;
  - (e) include detailed performance and completion criteria for evaluating the performance of the rehabilitation of the site, and triggering remedial action (if necessary);
  - (f) describe the measures that would be implemented to ensure compliance with the relevant conditions of this approval, and address all aspects of rehabilitation including mine closure, final landform, and final land use;
  - (g) include interim rehabilitation where necessary to minimise the area exposed for dust generation;
  - (h) include a program to monitor, independently audit and report on the effectiveness of the measures, and progress against the detailed performance and completion criteria; and
  - (i) build to the maximum extent practicable on the other management plans required under this approval.

#### **The Drip**

69. Notwithstanding the approval of Modification 9, there is to be no extraction of the additional coal resource approved under Modification 9 until the land tenure and surrounds associated with the natural feature known as 'the Drip' is resolved to ensure its conservation to the satisfaction of the Secretary and the Office of Environment and Heritage.

This does not prohibit the implementation of the components for Modification 9 including construction and operation the approved water management infrastructure upgrade works.

#### **GREENHOUSE GAS**

#### **Energy Savings Action Plan**

- 70. The Proponent shall prepare and implement an updated Energy Savings Action Plan for the project to the satisfaction of the Secretary. This plan must:
  - (a) be prepared in consultation with DRE;
  - (b) be prepared in accordance with the Guidelines for Energy Savings Action Plans (DEUS 2005, or its latest version);
  - (c) be submitted to the Secretary for approval; and
  - (d) include an updated program to monitor the effectiveness of measures to reduce energy use on site.

#### **Gas Drainage**

- 71. The Proponent shall implement all reasonable and feasible measures to minimise the greenhouse gas emissions from the underground mining operations to the satisfaction of the Secretary.
- 72. Prior to carrying out underground mining operations, the Proponent shall submit an updated Greenhouse Gas Minimisation Plan to the Secretary. This plan must:
  - (a) identify options for minimising greenhouse gas emissions from underground mining operations, with a particular focus on capturing and/or using these emissions:
  - (b) investigate the feasibility of implementing each option;
  - (c) propose the measures that would be implemented in the short to medium term on site; and
  - (d) include a research program to inform the continuous improvement of the greenhouse gas minimisation measures on site.

#### SUBSIDENCE

## **Performance Measures – Natural and Heritage Features**

73. The Proponent shall ensure that the project does not cause any exceedances of the performance measures in Table 14, to the satisfaction of the Secretary.

Table 14: Subsidence Impact Performance Measures

Table 14. Subsiderice impact Ferformance ineasur	63
Special Feature	
The Drip and Goulburn River Gorge (see Appendix 7)	Nil impact or environmental consequences
Water Resources	
Goulburn River and the bed of the Goulburn River (see Appendix 7)	Negligible impact or environmental consequences. Remain outside the zone of recorded subsidence damage for longwall mining.
Land	
Cliff Line 3	Minimise subsidence damage
Heritage Sites	
Aboriginal heritage sites 264, 282, 283, 286 and 287 (see Appendix 7)	Reduce the likelihood of subsidence damage to low.
Aboriginal heritage site 280 (see Appendix 7)	Reduce the likelihood of subsidence damage to moderate.
Historic heritage sites	No greater subsidence impact or environmental consequences than predicted in the EA
Mine workings	
First workings under an approved Extraction Plan beneath any feature where performance measures in this table require negligible impact, negligible consequence or negligible loss	To remain long-term stable and non-subsiding.
Second workings	To be carried out only within the longwall mining domains, in accordance with an approved Extraction Plan.

#### Notes:

- The locations of the features referred to in Table 14 are shown in Appendix 7.
- The Proponent will be required to define more detailed performance indicators (including impact assessment criteria) for each of these performance measures in the various management plans that are required under this approval.
- Measurement and/or monitoring of compliance with performance measures and performance indicators is to be
  undertaken using generally accepted methods that are appropriate to the environment and circumstances in which
  the feature or characteristic is located. These methods are to be fully described in the relevant management plans.
  In the event of a dispute over the appropriateness of proposed methods, the Secretary will be the final arbiter.
  - The requirements of this condition only apply to the impacts and consequences of mining operations, construction or demolition undertaken following the date of this approval.

#### Offsets

- 74. If the Proponent exceeds the performance measures in Table 14 and the Secretary determines that:
  - (a) it is not reasonable or feasible to remediate the impact or environmental consequence; or
  - (b) remediation measures implemented by the Proponent have failed to satisfactorily remediate the impact or environmental consequence;

then the Proponent shall provide a suitable offset to compensate for the impact or environmental consequence, to the satisfaction of the Secretary.

Note: Any offset required under this condition must be proportionate with the significance of the impact or environmental consequence.

Impacts to the Drip cannot be offset and consequently the proponent shall ensure that the project has no impact on the Drip or the water supply to the Drip.

## **Performance Measures – Built Features**

75. The Proponent shall ensure that the project does not cause any exceedances of the performance measures in Table 15, to the satisfaction of the Secretary.

Table 15: Subsidence Impact Performance Measures – Built Features

Key public infrastructure:	
Gulgong-Sandy Hollow Railway Line Wollar-	Always safe and serviceable.
Wellington 330kV Transmission Line	
	Damage that does not affect safety or serviceability must be fully repairable, and must be fully repaired.
Other infrastructure:	
Roads	Safe, serviceable and repairable unless the owner agrees
	otherwise in writing.
	Serviceability should be maintained wherever practicable.
including fences	Loss of serviceability must be fully compensated.
	Damage must be fully repairable, and must be fully
	repaired or else replaced or fully compensated.
Public Safety	
Public safety	Negligible additional risk

#### Notes:

- The locations of the features referred to in Table 15 are shown in Appendix 7.
- The Proponent will be required to define more detailed performance indicators for each of these performance measures in Built Features Management Plans or Public Safety Management Plan (see condition 74 below).
- Measurement and/or monitoring of compliance with performance measures and performance indicators is to be
  undertaken using generally accepted methods that are appropriate to the environment and circumstances in which
  the feature or characteristic is located. These methods are to be fully described in the relevant management plans.
  In the event of a dispute over the appropriateness of proposed methods, the Secretary will be the final arbiter.
- The requirements of this condition only apply to the impacts and consequences of mining operations undertaken following the date of this approval.
- Requirements under this condition may be met by measures undertaken in accordance with the Mine Subsidence Compensation Act 1961.
- Requirements regarding safety or serviceability do not prevent preventative or mitigatory actions being taken prior to or during mining in order to achieve or maintain these outcomes.
- 76. Any dispute between the Proponent and the owner of any built feature over the interpretation, application or implementation of the performance measures in Table 15 is to be settled by the Secretary, following consultation with the Secretary Industry. Any decision by the Secretary shall be final and not subject to further dispute resolution under this approval.

#### **Extraction Plan**

- 77. The Proponent shall prepare and implement an Extraction Plan for all second workings on site to the satisfaction of the Secretary. Each extraction plan must:
  - (a) be prepared by suitably qualified and experienced persons whose appointment has been endorsed by the Secretary;
  - (b) be approved by the Secretary before the Proponent carries out any of the second workings covered by the plan;
  - (c) include detailed plans of existing and proposed first and second workings and any associated surface development;
  - (d) include detailed performance indicators for each of the performance measures in Tables 14 and 15;
  - (e) provide revised predictions of the potential subsidence effects, subsidence impacts and environmental consequences of the proposed second workings, incorporating any relevant information obtained since this approval;
  - describe the measures that would be implemented to ensure compliance with the performance measures in Tables 14 and 15, and manage or remediate any impacts and/or environmental consequences;
  - (g) include a Built Features Management Plan, which has been prepared in consultation with DRE and the owners of affected public infrastructure, to manage the potential subsidence impacts and/or environmental consequences of the proposed second workings, and which:
    - i. addresses in appropriate detail all items of key public infrastructure and other public infrastructure and all classes of other built features;
    - ii. has been prepared following appropriate consultation with the owner/s of potentially affected feature/s:
    - iii. recommends appropriate remedial measures and includes commitments to mitigate, repair, replace or compensate all predicted impacts on potentially affected built features in a timely manner; and
    - iv. in the case of all key public infrastructure, and other public infrastructure except roads, trails and associated structures, reports external auditing for compliance with ISO 31000 (or alternative standard agreed with the infrastructure owner) and provides for annual auditing of compliance and effectiveness during extraction of longwalls which may impact the infrastructure:
  - (h) include a Water Management Plan, which has been prepared in consultation with EPA and DPI Water, which provides for the management of the potential impacts and/or environmental consequences of the proposed second workings on watercourses and aquifers, including:
    - surface and groundwater impact assessment criteria, including trigger levels for investigating any potentially adverse impacts on water resources or water quality;
    - ii. a program to monitor and report stream flows, assess any changes resulting from subsidence impacts and remediate and improve stream stability;
    - iii. a program to monitor and report groundwater inflows to underground workings;
    - a program to predict, manage and monitor impacts on groundwater bores on privatelyowned land; and
  - (i) include a Biodiversity Management Plan, which has been prepared in consultation with OEH, which provides for the management of the potential impacts and/or environmental consequences of the proposed second workings on aquatic and terrestrial flora and fauna, with a specific focus on threatened species, populations and their habitats; endangered ecological communities; and water dependent ecosystems:
  - include a Land Management Plan, which has been prepared in consultation with any affected public authorities, to manage the potential impacts and/or environmental consequences of the proposed second workings on land in general;

- (k) include a Heritage Management Plan, which has been prepared in consultation with OEH and relevant stakeholders for both Aboriginal and historic heritage, to manage the potential environmental consequences of the proposed second workings on both Aboriginal and non-Aboriginal heritage items, and reflects all requirements under conditions 38-39 of schedule 3;
- (I) include a Public Safety Management Plan, which has been prepared in consultation with DRE, to ensure public safety in the mining area;
- (m) include a Subsidence Monitoring Program, which has been prepared in consultation with DRE, to:
  - i. describe the on-going subsidence monitoring program;
  - ii. provide data to assist with the management of the risks associated with subsidence;
  - iii. validate the subsidence predictions;
  - iv. analyse the relationship between the predicted and resulting subsidence effects and predicted and resulting impacts under the plan and any ensuing environmental consequences; and
  - v. inform the contingency plan and adaptive management process.
  - vi. (deleted)
- include a contingency plan that expressly provides for adaptive management where monitoring indicates that there has been an exceedance of any performance measure in Tables 14 and 15, or where any such exceedance appears likely;
- (o) proposes appropriate revisions to the Rehabilitation Management Plan required under condition 68 of Schedule 3; and
- (p) include a program to collect sufficient baseline data for future Extraction Plans.

Note: To identify the longwall mining domains referred to in this condition, see Appendix 2.

- 78A. Prior to the commencement of second workings in each of the longwall panels LW9 to LW14, the Proponent shall:
  - (a) prepare a report analysing the subsidence, surface water, and groundwater impacts of the previous panel, the data produced from the progress of first workings, the cumulative impacts of the progress of longwall mining; and updating the predicted impacts based on the available local data and current scientific understanding of these relevant fields (demonstrating compliance with the requirements of this approval);
  - (b) commission suitably qualified subsidence and groundwater experts whose appointment has been approved by the Secretary to review the report, and if necessary recommend changes to the monitoring programs and/or mine plan for subsequent panels; and
  - (c) submit a copy of the report and expert review to the Department, DRE, OEH and DPI Water, including a response to any recommendations contained in the expert review; and
  - (d) ensure:
    - i. the report and any proposed adjustments to the mine plan is approved by the Secretary; and
    - ii. that any requirements of the Secretary have been complied with.

Note: The locations of LW9-LW14 are marked in Appendix 7, figure 7.1.

- 78. The Proponent shall ensure that the management plans required under conditions 77(g)-(l) above include:
  - (a) an assessment of the potential environmental consequences of the Extraction Plan, incorporating any relevant information that has been obtained since this approval; and
  - (b) a detailed description of the measures that would be implemented to remediate predicted impacts.

## **First Workings**

79. The Proponent may carry out first workings on site other than in accordance with an approved Extraction Plan, provided that DRE is satisfied that the first workings are designed to remain long-term stable and non-subsiding, except insofar as they may be impacted by approved second workings.

#### **Payment of Reasonable Costs**

80. The Proponent shall pay all reasonable costs incurred by the department to engage suitably qualified, experienced and independent experts to review the adequacy of any aspect of an Extraction Plan.

NSW Government
Department of Planning and Environment

## SCHEDULE 4 ADDITIONAL PROCEDURES

#### **NOTIFICATION OF LANDOWNERS/TENANTS**

- 1. By the end of March 2015, the Proponent shall:
  - (a) notify in writing the owners of:
    - (a) any land in Table 1A and any land or residence exceeding the criteria in Tables 2A and 2 (respectively) of Schedule 3 that they have the right to require the Proponent to acquire their land at any stage during the project;
    - (b) any residence on the land listed in Table 3 and any residence exceeding the criteria in Table 3A of Schedule 3 that they have the right to request the Proponent for additional noise mitigation measures to be installed at their residence at any stage during the project; and
    - any privately-owned land within 2 kilometres of the approved open cut mining pit/s that they
      are entitled to ask for an inspection to establish the baseline condition of any buildings or
      structures on their land, or to have a previous property inspection report updated;
  - (b) notify the tenants of any mine-owned land of their rights under this approval; and
  - (c) send a copy of the NSW Health fact sheet entitled "Mine Dust and You" (as may be updated from time to time) to the owners and/or existing tenants of any land (including mine-owned land) where the predictions in the EA identify that dust emissions generated by the project are likely to be greater than the relevant air quality criteria in Schedule 3 at any time during the life of the project.
- 2. Prior to entering into any tenancy agreement for any land owned by the Proponent that is predicted to experience exceedances of the recommended dust and/or noise criteria, or for any of the land listed in Table 3 that is subsequently purchased by the Proponent, the Proponent shall:
  - (a) advise the prospective tenants of the potential health and amenity impacts associated with living on the land, and give them a copy of the NSW Health fact sheet entitled "Mine Dust and You" (as may be updated from time to time); and
  - (b) advise the prospective tenants of the rights they would have under this approval, to the satisfaction of the Secretary.
- 3. As soon as practicable after obtaining monitoring results showing:
  - (a) (a) an exceedance of any relevant criteria in Schedule 3, the Proponent shall notify affected landowners in writing of the exceedance, and provide regular monitoring results to each affected landowner until the project is again complying with the relevant criteria; and
  - (b) an exceedance of the relevant air quality criteria in Schedule 3, the Proponent shall send a copy of the NSW Health fact sheet entitled "Mine Dust and You" (as may be updated from time to time) to the affected landowners and/or existing tenants of the land (including the tenants of any mine-owned land).

## **INDEPENDENT REVIEW**

4. If an owner of privately-owned land considers the project to be exceeding the criteria in Schedule 3, then he/she may ask the Secretary in writing for an independent review of the impacts of the project on his/her land.

If the Secretary is satisfied that an independent review is warranted, then within 2 months of the Secretary's decision, the Proponent shall:

- (a) commission a suitably qualified, experienced and independent expert, whose appointment has been approved by the Secretary, to:
  - consult with the landowner to determine his/her concerns;
  - conduct monitoring to determine whether the project is complying with the relevant impact assessment criteria in Schedule 3; and
  - if the project is not complying with these criteria then:
    - o determine if more than one mine is responsible for the exceedance, and if so the relative share of each mine regarding the impact on the land;
    - o identify the measures that could be implemented to ensure compliance with the relevant criteria; and
- (b) give the Secretary and landowner a copy of the independent review.

## 5-9. (deleted)

#### LAND ACQUISITION

- 10. Within 3 months of receiving a written request from a landowner with acquisition rights, the Proponent shall make a binding written offer to the landowner based on:
  - (a) the current market value of the landowner's interest in the land at the date of this written request, as if the land was unaffected by the project, having regard to the:
    - existing and permissible use of the land, in accordance with the applicable planning instruments at the date of the written request; and

- presence of improvements on the land and/or any approved building or structure which has been physically commenced at the date of the landowner's written request, and is due to be completed subsequent to that date, but excluding any improvements that have resulted from the implementation of the additional noise and/or air quality mitigation measures in conditions 4 and 5 of Schedule 3;
- (b) the reasonable costs associated with:
  - relocating within the Mid-western Regional local government area, or to any other local government area determined by the Secretary; and
  - obtaining legal advice and expert advice for determining the acquisition price of the land, and the terms upon which it is to be acquired; and
- (c) reasonable compensation for any disturbance caused by the land acquisition process.

However, if at the end of this period, the Proponent and landowner cannot agree on the acquisition price of the land and/or the terms upon which the land is to be acquired, then either party may refer the matter to the Secretary for resolution.

Upon receiving such a request, the Secretary will request the President of the NSW Division of the Australian Property Institute to appoint a qualified independent valuer to:

- consider submissions from both parties;
- determine a fair and reasonable acquisition price for the land and/or the terms upon which the land is to be acquired, having regard to the matters referred to in paragraphs (a)-(c) above;
- prepare a detailed report setting out the reasons for any determination; and
- provide a copy of the report to both parties.

Within 14 days of receiving the independent valuer's report, the Proponent shall make a binding written offer to the landowner to purchase the land at a price not less than the independent valuer's determination.

However, if either party disputes the independent valuer's determination, then within 14 days of receiving the independent valuer's report, they may refer the matter to the Secretary for review. Any request for a review must be accompanied by a detailed report setting out the reasons why the party disputes the independent valuer's determination. Following consultation with the independent valuer and both parties, the Secretary will determine a fair and reasonable acquisition price for the land, having regard to the matters referred to in paragraphs (a)-(c) above, the independent valuer's report, the detailed report of the party that disputes the independent valuer's determination and any other relevant submissions.

Within 14 days of this determination, the Proponent shall make a binding written offer to the landowner to purchase the land at a price not less than the Secretary's determination.

If the landowner refuses to accept the Proponent's binding written offer under this condition within 6 months of the offer being made, then the Proponent's obligations to acquire the land shall cease, unless the Secretary determines otherwise.

11. The Proponent shall pay all reasonable costs associated with the land acquisition process described in condition 10 above, including the costs associated with obtaining Council approval for any plan of subdivision (where permissible), and registration of this plan at the Office of the Registrar-General.

## SCHEDULE 5 ENVIRONMENTAL MANAGEMENT, AUDITING AND REPORTING

#### **ENVIRONMENTAL MANAGEMENT**

#### **Environmental Management Strategy**

- 1. The Proponent shall prepare and implement an Environmental Management Strategy for the project to the satisfaction of the Secretary. This strategy must:
  - (a) be submitted to the Secretary for approval within 6 months of the date of this approval;
  - (b) provide the strategic framework for environmental management of the project;
  - identify the statutory approvals that apply to the project;
  - (d) describe the role, responsibility, authority and accountability of all key personnel involved in the environmental management of the project;
  - (e) describe the procedures that would be implemented to:
    - keep the local community and relevant agencies informed about the operation and environmental performance of the project;
    - receive, handle, respond to, and record complaints;
    - resolve any disputes that may arise;
    - respond to any non-compliance;
    - respond to emergencies; and
  - (f) include:
    - copies of any strategies, plans and programs approved under the conditions of this approval; and
    - a clear plan depicting all the monitoring to be carried out in relation to the project.

#### **Adaptive Management**

2. The Proponent must assess and manage project-related risks to ensure that there are no exceedances of the criteria and/or performance measures in Schedule 3. Any exceedance of these criteria and/or performance measures constitutes a breach of this approval and may be subject to penalty or offence provisions under the EP&A Act or EP&A Regulation.

Where any exceedance of these criteria and/or performance measures has occurred, the Proponent must, at the earliest opportunity:

- (a) take all reasonable and feasible steps to ensure that the exceedance ceases and does not recur;
- (b) considerall reasonable and feasible options for remediation (where relevant) and submit a report to the Department describing those options and any preferred remediation measures or other course of action; and
- (c) implement remediation measures as directed by the Secretary,
- to the satisfaction of the Secretary.

## **Management Plan Requirements**

- 3. The Proponent shall ensure that the management plans required under this approval are prepared in accordance with any relevant guidelines, and include:
  - (a) detailed baseline data;
  - (b) a description of:
    - the relevant statutory requirements (including any relevant approval, licence or lease conditions);
    - any relevant limits or performance measures/criteria;
    - the specific performance indicators that are proposed to be used to judge the performance of, or guide the implementation of, the project or any management measures;
  - (c) a description of the measures that would be implemented to comply with the relevant statutory requirements, limits, or performance measures/criteria;
  - (d) a program to monitor and report on the:
    - impacts and environmental performance of the project;
    - effectiveness of any management measures (see c above);
  - (e) a contingency plan to manage any unpredicted impacts and their consequences;
  - (f) a program to investigate and implement ways to improve the environmental performance of the project over time;
  - (g) a protocol for managing and reporting any:
    - incidents;
    - complaints;
    - non-compliances with statutory requirements; and
    - exceedances of the impact assessment criteria and/or performance criteria; and
  - (h) a protocol for periodic review of the plan.

#### **Annual Review**

- 4. By the end of March each year, or other timing as may be agreed by the Secretary, the Proponent shall review the environmental performance of the project to the satisfaction of the Secretary. This review must:
  - (a) describe the development that was carried out in the previous calendar year, and the development that is proposed to be carried out over the next year;
  - (b) include a comprehensive review of the monitoring results and complaints records of the project over the previous calendar year, which includes a comparison of these results against the
    - the relevant statutory requirements, limits or performance measures/criteria;
    - the monitoring results of previous years; and
    - the relevant predictions in the EA:
  - (c) identify any non-compliance over the last year, and describe what actions were (or are being) taken to ensure compliance;
  - (d) identify any trends in the monitoring data over the life of the project;
  - (e) identify any discrepancies between the predicted and actual impacts of the project, and analyse the potential cause of any significant discrepancies; and
  - (f) describe what measures will be implemented over the next year to improve the environmental performance of the project.

## **Revision of Strategies, Plans and Programs**

- 5. Within 3 months of the submission of:
  - (a) the submission for annual review under condition 4 above;
  - (b) the submission for incident report under condition 7 below;
  - (c) the submission for audit under condition 9 below; or
  - (d) any modification of this approval,

the Proponent shall review, and if necessary revise, the strategies, plans, and programs required under this approval to the satisfaction of the Secretary. Where this review leads to revisions in any such document, then within four weeks of the review the revised document must be submitted to the Secretary for approval.

Note: This is to ensure the strategies, plans and programs are updated on a regular basis, and incorporate any recommended measures to improve the environmental performance of the project.

## **Community Consultative Committee**

6. The Proponent shall operate a Community Consultative Committee (CCC) for the Moolarben mine complex to the satisfaction of the Secretary. This CCC must be operated in general accordance with the Guidelines for Establishing and Operating Community Consultative Committees for Mining Projects (Department of Planning, 2007, or its latest version).

#### Notes.

- The CCC is an advisory committee. The Department and other relevant agencies are responsible for ensuring that the Proponent complies with this approval; and
- The CCC should be comprised of an independent chair and appropriate representation from the Proponent, Council, recognised environmental groups and the local community.

#### **REPORTING**

#### **Incident Reporting**

7. The Proponent shall immediately notify the Secretary and any other relevant agencies of any incident that has caused, or threatens to cause, material harm to the environment. For any other incident associated with the project, the Proponent shall notify the Secretary and any other relevant agencies as soon as practicable after the Proponent becomes aware of the incident. Within 7 days of the date of the incident, the Proponent shall provide the Secretary and any relevant agencies with a detailed report on the incident, and such further reports as may be requested.

## **Regular Reporting**

8. The Proponent shall provide regular reporting on the environmental performance of the project on its website, in accordance with the reporting arrangements in any plans or programs approved under the conditions of this approval.

#### **AUDITING**

- 9. By 31 December 2015, and every 3 years thereafter, unless the Secretary directs otherwise, the Proponent shall commission and pay the full cost of an Independent Environmental Audit of the project. This audit must:
  - (a) be conducted by a suitably qualified, experienced and independent team of experts whose appointment has been endorsed by the Secretary;
  - (b) include consultation with the relevant agencies;

- (c) assess the environmental performance of the project and assess whether it is complying with the requirements in this approval, and any other relevant approvals, relevant EPL/s and/or Mining Lease (including any assessment, plan or program required under these approvals);
- (d) review the adequacy of any approved strategy, plan or program required under the abovementioned approvals; and
- (e) recommend measures or actions to improve the environmental performance of the Moolarben mine complex, and/or any strategy, plan or program required under these approvals.

#### Note:

- Notwithstanding the timing referred to above, audits must be carried out prior to the completion of longwall panels 4
  and 8. The Proponent must liaise with the Department to determine the precise date of these audits.
- This audit team should be led by a suitably qualified auditor, and include experts in the field of subsidence, surface water and groundwater management, noise, ecology and mine rehabilitation.
- 10. Within 6 weeks of completing this audit, or as otherwise agreed by the Secretary, the Proponent shall submit a copy of the audit report to the Secretary with a response to any recommendations contained in the audit report.

#### **ACCESS TO INFORMATION**

- 11. The Proponent shall:
  - (a) make the following information publicly available on its website:
    - the EA:
    - current statutory approvals for the project;
    - approved strategies, plans or programs required under the conditions of this approval;
    - a comprehensive summary of the monitoring results of the project, which have been reported in accordance with the various plans and programs approved under the conditions of this approval;
    - a complaints register, which is to be updated on a monthly basis;
    - minutes of CCC meetings;
    - the last five annual reviews;
    - any independent environmental audit, and the Proponent's response to the recommendations in any audit;
    - any other matter required by the Secretary; and
  - (b) keep this information up to date,
  - (c) investigate and report on reasonable and feasible measures to make predictive meteorological data and real time monitoring data publicly available on its website

to the satisfaction of the Secretary.

## APPENDIX 1: SCHEDULE OF LAND

Owner	Description		Parish	County	EA ID
Moolarben Coal Operations Pty Ltd	Lot 1	DP 817487	Lennox	Phillip	-
Moolarben Coal Operations Pty Ltd	Pt. Lot 102	DP 755442	Moolarben	Phillip	50
Moolarben Coal Operations Pty Ltd	Pt. Lot 157	DP 755442	Moolarben	Phillip	50
Moolarben Coal Operations Pty Ltd	Pt. Lot 6	DP 115031	Moolarben	Phillip	50
DJ & JG Stokes	Pt. Lot 208	DP 755442	Moolarben	Phillip	32
DJ & JG Stokes	Pt. Lot 4	DP 575167	Moolarben	Phillip	32
DJ & JG Stokes	Pt. Lot 65	DP 755442	Moolarben	Phillip	32
DJ & JG Stokes	Pt. Lot 88	DP 755442	Moolarben	Phillip	32
Moolarben Coal Operations Pty Ltd	Lot 1	DP 115031	Moolarben	Phillip	36
Moolarben Coal Operations Pty Ltd	Lot 2	DP 115031	Moolarben	Phillip	36
Moolarben Coal Operations Pty Ltd	Lot 89	DP 755442	Moolarben	Phillip	36
Moolarben Coal Operations Pty Ltd	Lot 98	DP 755442	Moolarben	Phillip	36
Moolarben Coal Operations Pty Ltd	Pt. Lot 140	DP 755442	Moolarben	Phillip	36
Moolarben Coal Operations Pty Ltd	Pt. Lot 218	DP 755442	Moolarben	Phillip	36
Moolarben Coal Operations Pty Ltd	Pt. Lot 238	DP 755442	Moolarben	Phillip	36
Moolarben Coal Operations Pty Ltd	Pt. Lot 260	DP 755442	Moolarben	Phillip	36
Moolarben Coal Operations Pty Ltd	Pt. Lot 261	DP 755442	Moolarben	Phillip	36
Moolarben Coal Operations Pty Ltd	Lot 107	DP 755442	Moolarben	Phillip	29
Moolarben Coal Operations Pty Ltd	Lot 108	DP 755442	Moolarben	Phillip	29
Moolarben Coal Operations Pty Ltd	Lot 145	DP 755442	Moolarben	Phillip	29
Moolarben Coal Operations Pty Ltd	Lot 16	DP 755442	Moolarben	Phillip	29
Moolarben Coal Operations Pty Ltd	Lot 17	DP 755442	Moolarben	Phillip	29
Moolarben Coal Operations Pty Ltd	Lot 18	DP 755442	Moolarben	Phillip	29
Moolarben Coal Operations Pty Ltd	Lot 19	DP 755442	Moolarben	Phillip	29
Moolarben Coal Operations Pty Ltd	Lot 248	DP 755442	Moolarben	Phillip	29
Moolarben Coal Operations Pty Ltd	Lot 40	DP 755442	Moolarben	Phillip	29
Moolarben Coal Operations Pty Ltd	Lot 45	DP 755442	Moolarben	Phillip	29
Moolarben Coal Operations Pty Ltd	Lot 50	DP 755442	Moolarben	Phillip	29
Moolarben Coal Operations Pty Ltd	Lot 51	DP 755442	Moolarben	Phillip	29A
Moolarben Coal Operations Pty Ltd	Lot 53	DP 755442	Moolarben	Phillip	29
Moolarben Coal Operations Pty Ltd	Lot 64	DP 755442	Moolarben	Phillip	29
Moolarben Coal Operations Pty Ltd	Pt. Lot 167	DP 755442	Moolarben	Phillip	29
Moolarben Coal Operations Pty Ltd	Pt. Lot 170	DP 755442	Moolarben	Phillip	29
Moolarben Coal Operations Pty Ltd	Pt. Lot 172	DP 755442	Moolarben	Phillip	29B
Moolarben Coal Operations Pty Ltd	Pt. Lot 183	DP 755442	Moolarben	Phillip	29
Moolarben Coal Operations Pty Ltd	Lot 146	DP 755442	Moolarben	Phillip	33
Moolarben Coal Operations Pty Ltd	Lot 52	DP 755442	Moolarben	Phillip	33
Moolarben Coal Operations Pty Ltd	Lot 63	DP 755442	Moolarben	Phillip	33
Moolarben Coal Operations Pty Ltd	Lot 99	DP 755442	Moolarben	Phillip	33
Moolarben Coal Operations Pty Ltd	Pt. Lot 205	DP 755442	Moolarben	Phillip	33
Moolarben Coal Operations Pty Ltd	Pt. Lot 289	DP 704098	Moolarben	Phillip	33
Moolarben Coal Operations Pty Ltd	Pt. Lot 93	DP 755442	Moolarben	Phillip	134
Moolarben Coal Operations Pty Ltd	Pt. Lot 93	DP 755454	Wilpinjong	Phillip	134
Moolarben Coal Operations Pty Ltd	Lot 119	DP 755442	Moolarben	Phillip	5
Moolarben Coal Operations Pty Ltd	Lot 44	DP 755442	Moolarben	Phillip	5
Moolarben Coal Operations Pty Ltd	Pt. Lot 102	DP 803204	Moolarben	Phillip	5
Moolarben Coal Operations Pty Ltd	Pt. Lot 192	DP 755442	Moolarben	Phillip	5
Moolarben Coal Operations Pty Ltd	Pt. Lot 193	DP 755442	Moolarben	Phillip	5
Moolarben Coal Operations Pty Ltd	Pt. Lot 37	DP 755442 DP 755442	Moolarben	Phillip	5
Moolarben Coal Operations Pty Ltd	Pt. Lot 60		Moolarben	Phillip	1
Moolarben Coal Operations Pty Ltd	Pt. Lot 61	DP 755442	Moolarben	Phillip	5
Moolarben Coal Operations Pty Ltd	Pt. Lot 62	DP 755442	Moolarben	Phillip	
Moolarben Coal Operations Pty Ltd	Pt. Lot 95	DP 755442	Moolarben	Phillip	4

Moolarben Coal Operations Pty Ltd Moolarben Coal Operations Pty Ltd Lot 110 DP 755442 Moolarben Phillip Moolarben Coal Operations Pty Ltd Lot 110 DP 755442 Moolarben Phillip Moolarben Coal Operations Pty Ltd Lot 223 DP 755442 Moolarben Phillip Moolarben Coal Operations Pty Ltd Lot 234 DP 755442 Moolarben Phillip Moolarben Coal Operations Pty Ltd Lot 234 DP 755442 Moolarben Phillip Moolarben Coal Operations Pty Ltd Pt Lot 112 DP 755454 Wilpinjong Phillip Moolarben Coal Operations Pty Ltd Pt Lot 113 DP 755454 Wilpinjong Phillip Moolarben Coal Operations Pty Ltd Pt Lot 229 DP 755442 Moolarben Phillip Moolarben Coal Operations Pty Ltd Pt Lot 229 DP 755442 Moolarben Phillip Moolarben Coal Operations Pty Ltd Pt Lot 229 DP 755442 Moolarben Phillip Moolarben Coal Operations Pty Ltd Pt Lot 22 DP 8756442 Moolarben Phillip Moolarben Coal Operations Pty Ltd Pt Lot 22 DP 875678 Wilpinjong Phillip Moolarben Coal Operations Pty Ltd Pt Lot 22 DP 875678 Wilpinjong Phillip Moolarben Coal Operations Pty Ltd Pt Lot 22 DP 875642 Moolarben Phillip Moolarben Coal Operations Pty Ltd Pt Lot 32 DP 875678 Wilpinjong Phillip Moolarben Coal Operations Pty Ltd Pt Lot 30 DP 875678 Wilpinjong Phillip Moolarben Coal Operations Pty Ltd Pt Lot 3 DP 875678 Wilpinjong Phillip Moolarben Coal Operations Pty Ltd Pt Lot 6 DP 875678 Wilpinjong Phillip Moolarben Coal Operations Pty Ltd Pt Lot 6 DP 875678 Wilpinjong Phillip Moolarben Coal Operations Pty Ltd Pt Lot 6 DP 875678 Wilpinjong Phillip Moolarben Coal Operations Pty Ltd Pt Lot 6 DP 875678 Wilpinjong Phillip Moolarben Coal Operations Pty Ltd Pt Lot 6 DP 875678 Wilpinjong Phillip Moolarben Coal Operations Pty Ltd Pt Lot 6 DP 875678 Wilpinjong Phillip Moolarben Coal Operations Pty Ltd Pt Lot 6 DP 875678 Wilpinjong Phillip Moolarben Coal Operations Pty Ltd Pt Lot 7 DP 755442 Moolarben Phillip Moolarben Coal Operations Pty Ltd Pt Lot 7 DP 755442 Moolarben Phillip Ulan Coal Mines Ltd. Lot 179 DP 755442 Moolarben Phillip Ulan Coal Mines Ltd. Lot 179 DP 755642 Moolarben Phillip Ulan Coal Mines Ltd. Pt Lo	Owner	Description		Parish	County	EA ID
Moolarben Coal Operations Pty Ltd Moolarben Coal Operations Pty Ltd Lot 234 DP 755442 Moolarben Phillip Moolarben Coal Operations Pty Ltd Lot 234 DP 755442 Wilpinjong Phillip Moolarben Coal Operations Pty Ltd Pt. Lot 112 DP 756454 Wilpinjong Phillip Moolarben Coal Operations Pty Ltd Pt. Lot 112 DP 756454 Wilpinjong Phillip Moolarben Coal Operations Pty Ltd Pt. Lot 229 DP 756442 Moolarben Phillip Moolarben Coal Operations Pty Ltd Pt. Lot 229 DP 756442 Moolarben Phillip Moolarben Coal Operations Pty Ltd Pt. Lot 229 DP 756442 Moolarben Phillip Moolarben Coal Operations Pty Ltd Pt. Lot 22 DP 756442 Moolarben Phillip Moolarben Coal Operations Pty Ltd Pt. Lot 22 DP 756442 Moolarben Phillip Moolarben Coal Operations Pty Ltd Pt. Lot 22 DP 756442 Moolarben Phillip Moolarben Coal Operations Pty Ltd Pt. Lot 22 DP 756442 Moolarben Phillip Moolarben Coal Operations Pty Ltd Pt. Lot 23 DP 756442 Moolarben Phillip Moolarben Coal Operations Pty Ltd Pt. Lot 30 DP 756442 Moolarben Phillip Moolarben Coal Operations Pty Ltd Pt. Lot 30 DP 756442 Moolarben Phillip Moolarben Coal Operations Pty Ltd Pt. Lot 7 DP 878678 Wilpinjong Phillip Moolarben Coal Operations Pty Ltd Pt. Lot 7 DP 878678 Wilpinjong Phillip Moolarben Coal Operations Pty Ltd Pt. Lot 6 DP 878678 Wilpinjong Phillip Moolarben Coal Operations Pty Ltd Pt. Lot 1 DP 756442 Milpinjong Phillip Moolarben Coal Operations Pty Ltd Pt. Lot 1 DP 756442 Milpinjong Phillip Moolarben Coal Operations Pty Ltd Pt. Lot 1 DP 756442 Moolarben Phillip Ulan Coal Mines Ltd. Lot 1 DP 756442 Moolarben Phillip Ulan Coal Mines Ltd. Lot 1 DP 756442 Moolarben Phillip Ulan Coal Mines Ltd. Lot 179 DP 756442 Moolarben Phillip Ulan Coal Mines Ltd. Lot 2 DP 756442 Moolarben Phillip Ulan Coal Mines Ltd. Lot 2 DP 756442 Moolarben Phillip Ulan Coal Mines Ltd. Lot 3 DP 756442 Moolarben Phillip Ulan Coal Mines Ltd. Lot 4 DP 756642 Moolarben Phillip Ulan Coal Mines Ltd. Lot 4 DP 756642 Moolarben Phillip Ulan Coal Mines Ltd. Lot 4 DP 756642 Moolarben Phillip Ulan Coal Mines Ltd. Pt. Lot 4 DP 756643 Lennox Philli	Moolarben Coal Operations Pty Ltd	Lot 109	DP 755442	Moolarben	Phillip	4
Moolarben Coal Operations Pty Ltd Moolarben Coal Operations Pty Ltd Moolarben Coal Operations Pty Ltd Pty Lot 113 Pty 758454 Milpinjong Phillip Moolarben Coal Operations Pty Ltd Pty Lot 113 Pty 758454 Milpinjong Phillip Moolarben Coal Operations Pty Ltd Pty Lot 128 Pty 758442 Moolarben Coal Operations Pty Ltd Moolarben Coal Operations Pty Ltd Pty Lot 128 Pty 758442 Moolarben Coal Operations Pty Ltd Moolarben Coal Operations Pty Ltd Pty Lot 128 Pty 758442 Moolarben Coal Operations Pty Ltd Moolarben Coal Operations Pty Ltd Pty Lot 129 Pty 758442 Moolarben Phillip Moolarben Coal Operations Pty Ltd Pty Lot 125 Pty 8786742 Moolarben Coal Operations Pty Ltd Pty Lot 126 Pty 8786742 Moolarben Coal Operations Pty Ltd Pty Lot 126 Pty 8786742 Moolarben Coal Operations Pty Ltd Pty Lot 126 Pty 8786742 Moolarben Coal Operations Pty Ltd Pty Lot 126 Pty 8786742 Moolarben Coal Operations Pty Ltd Pty Lot 126 Pty 8786742 Milpinjong Phillip Moolarben Coal Operations Pty Ltd Pty Lot 130 Pty 8786743 Wilpinjong Phillip Moolarben Coal Operations Pty Ltd Pty Lot 16 Pty 878678 Wilpinjong Phillip Moolarben Coal Operations Pty Ltd Pty Lot 6 Pty Rose Research Moolarben Coal Operations Pty Ltd Pty Lot 6 Pty Lot 7 Pty 878678 Wilpinjong Phillip Moolarben Coal Operations Pty Ltd Pty Lot 6 Pty Lot 7 Pty 258442 Wilpinjong Phillip Moolarben Coal Operations Pty Ltd Pty Lot 6 Pty Lot 7 Pty 758442 Wilpinjong Phillip Moolarben Coal Operations Pty Ltd Pty Lot 11 Pty 12466 Wilpinjong/Lennox Phillip Ulan Coal Mines Ltd. Pty Lot 14 Pty Lot 24 Pty 758442 Moolarben Phillip Ulan Coal Mines Ltd. Pty Lot 1	Moolarben Coal Operations Pty Ltd	Lot 110	DP 755442	Moolarben	Phillip	4
Moolarben Coal Operations Pty Ltd	Moolarben Coal Operations Pty Ltd	Lot 223	DP 755442	Moolarben	Phillip	4
Moolarben Coal Operations Pty Ltd Moolarben Coal Operations Pty Ltd Pt. Lot 113 DP 755454 Moolarben Coal Operations Pty Ltd Pt. Lot 228 DP 755442 Moolarben Coal Operations Pty Ltd Moolarben Coal Operations Pty Ltd Pt. Lot 29 DP 755442 Moolarben Coal Operations Pty Ltd Moolarben Coal Operations Pty Ltd Pt. Lot 125 DP 755444 Moolarben Coal Operations Pty Ltd Pt. Lot 125 DP 755444 Moolarben Coal Operations Pty Ltd Moolarben Coal Operations Pty Ltd Pt. Lot 282 DP 755442 Moolarben Coal Operations Pty Ltd Moolarben Coal Operations Pty Ltd Pt. Lot 282 DP 755443 Moolarben Coal Operations Pty Ltd Moolarben Coal Operations Pty Ltd Pt. Lot 27 DP 878678 Mipinjong Phillip Moolarben Coal Operations Pty Ltd Pt. Lot 97 DP 755443 Moolarben Coal Operations Pty Ltd Pt. Lot 67 DP 878678 Mipinjong Phillip Moolarben Coal Operations Pty Ltd Pt. Lot 6 DP 878678 Mipinjong Phillip Moolarben Coal Operations Pty Ltd Pt. Lot 6 DP 878678 Mipinjong Phillip Moolarben Coal Operations Pty Ltd Pt. Lot 6 DP 878678 Mipinjong Phillip Moolarben Coal Operations Pty Ltd Pt. Lot 10 DP 878678 Mipinjong Phillip Moolarben Coal Operations Pty Ltd Pt. Lot 11 DP 1752881 Moolarben Coal Operations Pty Ltd Pt. Lot 11 DP 1752881 Moolarben Coal Operations Pty Ltd Pt. Lot 11 DP 1752881 Moolarben Coal Operations Pty Ltd Pt. Lot 11 DP 1752881 Moolarben Phillip Moolarben Coal Operations Pty Ltd Pt. Lot 11 DP 1752881 Moolarben Phillip Ulan Coal Mines Ltd. Lot 179 DP 755442 Moolarben Phillip Ulan Coal Mines Ltd. Lot 179 DP 755442 Moolarben Phillip Ulan Coal Mines Ltd. Lot 277 DP 755442 Moolarben Phillip Ulan Coal Mines Ltd. Lot 277 DP 755442 Moolarben Phillip Ulan Coal Mines Ltd. Lot 277 DP 755442 Moolarben Phillip Ulan Coal Mines Ltd. Lot 277 DP 756442 Moolarben Phillip Ulan Coal Mines Ltd. Lot 18 DP 1140073 Lennox Phillip Ulan Coal Mines Ltd. Lot 19 DP 1099037 Moolarben Phillip Ulan Coal Mines Ltd. Pt. Lot 14 DP 1099037 Moolarben Phillip Ulan Coal Mines Ltd. Pt. Lot 46 DP 736630 Lennox Phillip Ulan Coal Mines Ltd. Pt. Lot 47 DP 736630 Lennox Phillip Ulan Coal Mines L	Moolarben Coal Operations Pty Ltd	Lot 234	DP 755442	Moolarben	Phillip	4
Moolarben Coal Operations Pty Ltd Moolarben Coal Operations Pty Ltd Pt. Lot 228 DP 755442 Moolarben Coal Operations Pty Ltd Pt. Lot 229 DP 755442 Moolarben Coal Operations Pty Ltd Pt. Lot 125 DP 755442 Moolarben Coal Operations Pty Ltd Pt. Lot 125 DP 755442 Moolarben Coal Operations Pty Ltd Pt. Lot 22 DP 878678 Wijipriong Phillip Moolarben Coal Operations Pty Ltd Pt. Lot 22 DP 755442 Moolarben Phillip Moolarben Coal Operations Pty Ltd Pt. Lot 22 DP 878678 Wijipriong Phillip Moolarben Coal Operations Pty Ltd Pt. Lot 30 DP 755439 Lennox Phillip Moolarben Coal Operations Pty Ltd Pt. Lot 30 DP 755439 Moolarben Coal Operations Pty Ltd Pt. Lot 7 DP 878678 Wijipriong Phillip Moolarben Coal Operations Pty Ltd Pt. Lot 6 DP 878678 Wijipriong Phillip Moolarben Coal Operations Pty Ltd Pt. Lot 6 DP 878678 Wijipriong Phillip Moolarben Coal Operations Pty Ltd Pt. Lot 6 DP 878678 Wijipriong Phillip Moolarben Coal Operations Pty Ltd Pt. Lot 6 DP 878678 Wijipriong Phillip Moolarben Coal Operations Pty Ltd Pt. Lot 13 DP 878678 Wijipriong Phillip Moolarben Coal Operations Pty Ltd Pt. Lot 13 DP 878678 Wijipriong Phillip Moolarben Coal Operations Pty Ltd Pt. Lot 13 DP 878678 Wijipriong Phillip Moolarben Coal Operations Pty Ltd Pt. Lot 13 DP 878678 Wijipriong Phillip Moolarben Coal Operations Pty Ltd Pt. Lot 14 DP 1152466 Wijipriong Phillip Ulan Coal Mines Ltd Lot 17 DP 755442 Moolarben Phillip Ulan Coal Mines Ltd Lot 17 DP 755442 Moolarben Phillip Ulan Coal Mines Ltd Lot 179 DP 755442 Moolarben Phillip Ulan Coal Mines Ltd Lot 277 DP 755442 Moolarben Phillip Ulan Coal Mines Ltd Lot 277 DP 755442 Moolarben Phillip Ulan Coal Mines Ltd Lot 277 DP 755442 Moolarben Phillip Ulan Coal Mines Ltd Lot 30 DP 722882 Lennox Phillip Ulan Coal Mines Ltd Lot 4 DP 1080803 Lennox Phillip Ulan Coal Mines Ltd Lot 4 DP 1080803 Lennox Phillip Ulan Coal Mines Ltd Pt. Lot 1 DP 1080860 Lennox Phillip Ulan Coal Mines Ltd Pt. Lot 1 DP 1080860 Lennox Phillip Ulan Coal Mines Ltd Pt. Lot 4 DP 756442 Moolarben Phillip Ulan Coal Mines Ltd Pt. Lot 4 DP 756442 Moolar	Moolarben Coal Operations Pty Ltd	Pt. Lot 112	DP 755454	Wilpinjong	Phillip	4
Moolarben Coal Operations Piy Ltd	Moolarben Coal Operations Pty Ltd	Pt. Lot 113	DP 755454	Wilpinjong	Phillip	4
Moolarben Coal Operations Pty Ltd	Moolarben Coal Operations Pty Ltd	Pt. Lot 228	DP 755442	Moolarben	Phillip	4
R8 Cox	Moolarben Coal Operations Pty Ltd	Pt. Lot 229	DP 755442	Moolarben	Phillip	4
Moolarben Coal Operations Pty Ltd	Moolarben Coal Operations Pty Ltd	Pt. Lot 96	DP 755454	Wilpinjong	Phillip	4
Moolarben Coal Operations Pty Ltd	RB Cox	Pt. Lot 125	DP 755442	Moolarben	Phillip	30
Moolarben Coal Operations Pty Ltd         Pt. Lot 7         D8 755439         Lennox         Phillip           Moolarben Coal Operations Pty Ltd         Pt. Lot 7         D8 756478         Wilpinjong         Phillip           Moolarben Coal Operations Pty Ltd         Pt. Lot 6         DP 878678         Wilpinjong         Phillip           Moolarben Coal Operations Pty Ltd         Pt. Lot 3         D8 78678         Wilpinjong         Phillip           Moolarben Coal Operations Pty Ltd         Pt. Lot 11         DP 1152406         Wilpinjong/Lennox         Phillip           Moolarben Coal Operations Pty Ltd         Pt. Lot 11         DP 722881         Moolarben         Phillip           Ulan Coal Mines Ltd.         Lot 179         DP 722881         Moolarben         Phillip           Ulan Coal Mines Ltd.         Lot 179         DP 755442         Moolarben         Phillip           Ulan Coal Mines Ltd.         Lot 272         DP 755442         Moolarben         Phillip           Ulan Coal Mines Ltd.         Lot 277         DP 755442         Moolarben         Phillip           Ulan Coal Mines Ltd.         Lot 277         DP 755442         Moolarben         Phillip           Ulan Coal Mines Ltd.         Lot 35         DP 736630         Lennox         Phillip	Moolarben Coal Operations Pty Ltd	Pt. Lot 2	DP 878678	Wilpinjong	Phillip	13
Moolarben Coal Operations Pty Ltd	Moolarben Coal Operations Pty Ltd	Pt. Lot 262	DP 755442	Moolarben	Phillip	7
Moolarben Coal Operations Pty Ltd         Pt. Lot 6         D 8 78678         Wilpinjong         Phillip           Moolarben Coal Operations Pty Ltd         Pt. Lot 6         D 8 78678         Wilpinjong         Phillip           Moolarben Coal Operations Pty Ltd         Pt. Lot 3         DP 8 78678         Wilpinjong         Phillip           Moolarben Coal Operations Pty Ltd         Pt. Lot 11         DP 1152406         Wilpinjong Phillip           Julan Coal Mines Ltd.         Lot 17         DP 722881         Moolarben         Phillip           Julan Coal Mines Ltd.         Lot 178         DP 755442         Moolarben         Phillip           Julan Coal Mines Ltd.         Lot 27         DP 755442         Moolarben         Phillip           Julan Coal Mines Ltd.         Lot 272         DP 755442         Moolarben         Phillip           Julan Coal Mines Ltd.         Lot 277         DP 755442         Moolarben         Phillip           Julan Coal Mines Ltd.         Lot 33         DP 722882         Lennox         Phillip           Julan Coal Mines Ltd.         Lot 45         DP 736630         Lennox         Phillip           Julan Coal Mines Ltd.         Lot 18         DP 1140073         Lennox         Phillip           Julan Coal Mines Ltd.         Pt. Lot	Moolarben Coal Operations Pty Ltd	Pt. Lot 30	DP 755439	Lennox	Phillip	10
Moolarben Coal Operations Pty Ltd         Pt. Lot 3         DP 878678         Wilpinjong         Phillip           Moolarben Coal Operations Pty Ltd         Pt. Lot 3         DP 878678         Wilpinjong         Phillip           Moolarben Coal Operations Pty Ltd         Pt. Lot 11         DP 1152406         Wilpinjong/Lennox         Phillip           Ulan Coal Mines Ltd.         Lot 17         DP 755442         Moolarben         Phillip           Ulan Coal Mines Ltd.         Lot 179         DP 755442         Moolarben         Phillip           Ulan Coal Mines Ltd.         Lot 179         DP 755442         Moolarben         Phillip           Ulan Coal Mines Ltd.         Lot 272         DP 755442         Moolarben         Phillip           Ulan Coal Mines Ltd.         Lot 277         DP 755442         Moolarben         Phillip           Ulan Coal Mines Ltd.         Lot 277         DP 756442         Moolarben         Phillip           Ulan Coal Mines Ltd.         Lot 3         DP 728882         Lennox         Phillip           Ulan Coal Mines Ltd.         Lot 45         DP 736630         Lennox         Phillip           Ulan Coal Mines Ltd.         Pt. Lot 1         DP 140073         Lennox         Phillip           Ulan Coal Mines Ltd.         Pt. Lot	Moolarben Coal Operations Pty Ltd	Pt. Lot 7	DP 878678	Wilpinjong	Phillip	19
Moolarben Coal Operations Pty Ltd	Moolarben Coal Operations Pty Ltd	Pt. Lot 97	DP 755454	Wilpinjong	Phillip	1
Moolarben Coal Operations Pty Ltd	Moolarben Coal Operations Pty Ltd	Pt. Lot 6	DP 878678	Wilpinjong	Phillip	18
Moolarben Coal Operations Pty Ltd	Moolarben Coal Operations Pty Ltd	Pt. Lot 3	DP 878678	Wilpinjong	Phillip	15
Ulan Coal Mines Ltd.	Moolarben Coal Operations Pty Ltd	Pt. Lot 11	DP 1152406		Phillip	12
Ulan Coal Mines Ltd.		Lot 1	DP 722881	Moolarben	1	46
Ulan Coal Mines Ltd.	Ulan Coal Mines Ltd.	Lot 178	DP 755442	Moolarben	Phillip	46
Ulan Coal Mines Ltd.	Ulan Coal Mines Ltd.	Lot 179	DP 755442	Moolarben	· ·	46
Ulan Coal Mines Ltd.	Ulan Coal Mines Ltd.	Lot 2	DP 722882	Lennox		46
Ulan Coal Mines Ltd.						46
Ulan Coal Mines Ltd.						46
Ulan Coal Mines Ltd.	Ulan Coal Mines Ltd.	Lot 3		Lennox	-	46
Ulan Coal Mines Ltd.					· ·	46
Ulan Coal Mines Ltd. Pt. Lot 1 DP 1089166 Moolarben Phillip Ulan Coal Mines Ltd. Pt. Lot 1 DP 1099037 Moolarben Phillip Ulan Coal Mines Ltd. Pt. Lot 1 DP 720332 Ulan Phillip Ulan Coal Mines Ltd. Pt. Lot 14 DP 755442 Moolarben Phillip Ulan Coal Mines Ltd. Pt. Lot 20 DP 755439 Lennox Phillip Ulan Coal Mines Ltd. Pt. Lot 220 DP 755439 Lennox Phillip Ulan Coal Mines Ltd. Pt. Lot 253 DP 755442 Moolarben Phillip Ulan Coal Mines Ltd. Pt. Lot 253 DP 755442 Moolarben Phillip Ulan Coal Mines Ltd. Pt. Lot 253 DP 755442 Moolarben Phillip Ulan Coal Mines Ltd. Pt. Lot 44 DP 736630 Lennox Phillip Ulan Coal Mines Ltd. Pt. Lot 44 DP 736630 Lennox Phillip Ulan Coal Mines Ltd. Pt. Lot 47 DP 736630 Lennox Phillip Ulan Coal Mines Ltd. Pt. Lot 48 DP 736630 Lennox Phillip Ulan Coal Mines Ltd. Pt. Lot 49 DP 736630 Lennox Phillip Ulan Coal Mines Ltd. Pt. Lot 50 DP 736630 Lennox Phillip Ulan Coal Mines Ltd. Pt. Lot 50 DP 736630 Lennox Phillip Ulan Coal Mines Ltd. Pt. Lot 75 DP 750773 Ulan Phillip Ulan Coal Mines Ltd. Pt. Lot 91 DP 755442 Moolarben Phillip Ulan Coal Mines Ltd. Pt. Lot 92 DP 755442 Moolarben Phillip Ulan Coal Mines Ltd. Pt. Lot 13 DP 1152406 Lennox Phillip Ulan Coal Mines Ltd. Pt. Lot 13 DP 1152406 Lennox Phillip Ulan Coal Mines Ltd. Pt. Lot 14 DP 1152046 Lennox Phillip Ulan Coal Mines Ltd. Pt. Lot 14 DP 1152046 Lennox Phillip Ulan Coal Mines Ltd. Pt. Lot 14 DP 1152046 Lennox Phillip Ulan Coal Mines Ltd. Pt. Lot 17 DP 1140073 Lennox Phillip Mid-Western Regional Council Lot 16 DP 1140073 Lennox Phillip Crown Carrs Gap Road Moolarben Phillip Crown Saddlers Creek Road Crown Ulan-Wollar Road	Ulan Coal Mines Ltd.					46
Ulan Coal Mines Ltd. Pt. Lot 1 DP 1099037 Moolarben Phillip Ulan Coal Mines Ltd. Pt. Lot 1 DP 720332 Ulan Phillip Ulan Coal Mines Ltd. Pt. Lot 14 DP 755442 Moolarben Phillip Ulan Coal Mines Ltd. Pt. Lot 20 DP 755439 Lennox Phillip Ulan Coal Mines Ltd. Pt. Lot 242 DP 755442 Moolarben Phillip Ulan Coal Mines Ltd. Pt. Lot 253 DP 755442 Moolarben Phillip Ulan Coal Mines Ltd. Pt. Lot 253 DP 755442 Moolarben Phillip Ulan Coal Mines Ltd. Pt. Lot 44 DP 736630 Lennox/Ulan Phillip Ulan Coal Mines Ltd. Pt. Lot 44 DP 736630 Lennox Phillip Ulan Coal Mines Ltd. Pt. Lot 47 DP 736630 Lennox Phillip Ulan Coal Mines Ltd. Pt. Lot 48 DP 736630 Lennox Phillip Ulan Coal Mines Ltd. Pt. Lot 48 DP 736630 Lennox Phillip Ulan Coal Mines Ltd. Pt. Lot 48 DP 736630 Lennox Phillip Ulan Coal Mines Ltd. Pt. Lot 50 DP 736630 Lennox Phillip Ulan Coal Mines Ltd. Pt. Lot 50 DP 736630 Lennox Phillip Ulan Coal Mines Ltd. Pt. Lot 75 DP 750773 Ulan Phillip Ulan Coal Mines Ltd. Pt. Lot 91 DP 755442 Moolarben Phillip Ulan Coal Mines Ltd. Pt. Lot 92 DP 755442 Moolarben Phillip Ulan Coal Mines Ltd. Pt. Lot 13 DP 1152406 Lennox Phillip Ulan Coal Mines Ltd. Pt. Lot 14 DP 1152406 Lennox Phillip Ulan Coal Mines Ltd. Pt. Lot 14 DP 1152406 Lennox Phillip Mid-Western Regional Council Lot 16 DP 1140073 Lennox Phillip Mid-Western Regional Council Lot 17 DP 1140073 Lennox Phillip Crown Carrs Gap Road Moolarben Phillip Crown Saddlers Creek Road Crown Ulan-Wollar Road	Ulan Coal Mines Ltd.		DP 1089166	Moolarben		46
Ulan Coal Mines Ltd.  Pt. Lot 1 DP 720332 Ulan Phillip Ulan Coal Mines Ltd.  Pt. Lot 14 DP 755442 Moolarben Phillip Ulan Coal Mines Ltd.  Pt. Lot 20 DP 755439 Lennox Phillip Ulan Coal Mines Ltd.  Pt. Lot 242 DP 755442 Moolarben Phillip Ulan Coal Mines Ltd.  Pt. Lot 253 DP 755442 Moolarben Phillip Ulan Coal Mines Ltd.  Pt. Lot 253 DP 755442 Moolarben Phillip Ulan Coal Mines Ltd.  Pt. Lot 44 DP 736630 Lennox/Ulan Phillip Ulan Coal Mines Ltd.  Pt. Lot 46 DP 736630 Lennox Phillip Ulan Coal Mines Ltd.  Pt. Lot 47 DP 736630 Lennox Phillip Ulan Coal Mines Ltd.  Pt. Lot 48 DP 736630 Lennox Phillip Ulan Coal Mines Ltd.  Pt. Lot 48 DP 736630 Lennox Phillip Ulan Coal Mines Ltd.  Pt. Lot 50 DP 736630 Lennox Phillip Ulan Coal Mines Ltd.  Pt. Lot 50 DP 736630 Lennox Phillip Ulan Coal Mines Ltd.  Pt. Lot 50 DP 736630 Lennox Phillip Ulan Coal Mines Ltd.  Pt. Lot 75 DP 750773 Ulan Phillip Ulan Coal Mines Ltd.  Pt. Lot 91 DP 755442 Moolarben Phillip Ulan Coal Mines Ltd.  Pt. Lot 91 DP 755442 Moolarben Phillip Ulan Coal Mines Ltd.  Pt. Lot 13 DP 1152406 Lennox Phillip Ulan Coal Mines Ltd.  Pt. Lot 14 DP 1152406 Lennox Phillip Ulan Coal Mines Ltd.  Pt. Lot 14 DP 1152406 Lennox Phillip Mid-Western Regional Council Lot 16 DP 1140073 Lennox Phillip Mid-Western Regional Council Lot 17 DP 1140073 Lennox Phillip Mid-Western Regional Council Lot 20 DP 1140073 Lennox Phillip Crown Carrs Gap Road Moolarben Phillip Crown Saddlers Creek Road Crown Ulan Road Crown Ulan Road Crown Ulan-Wollar Road				Moolarben		46
Ulan Coal Mines Ltd. Pt. Lot 14 DP 755442 Moolarben Phillip Ulan Coal Mines Ltd. Pt. Lot 20 DP 755439 Lennox Phillip Ulan Coal Mines Ltd. Pt. Lot 242 DP 755442 Moolarben Phillip Ulan Coal Mines Ltd. Pt. Lot 253 DP 755442 Moolarben Phillip Ulan Coal Mines Ltd. Pt. Lot 253 DP 755442 Moolarben Phillip Ulan Coal Mines Ltd. Pt. Lot 44 DP 736630 Lennox/Ulan Phillip Ulan Coal Mines Ltd. Pt. Lot 46 DP 736630 Lennox Phillip Ulan Coal Mines Ltd. Pt. Lot 47 DP 736630 Lennox Phillip Ulan Coal Mines Ltd. Pt. Lot 48 DP 736630 Lennox Phillip Ulan Coal Mines Ltd. Pt. Lot 48 DP 736630 Lennox Phillip Ulan Coal Mines Ltd. Pt. Lot 50 DP 736630 Lennox Phillip Ulan Coal Mines Ltd. Pt. Lot 75 DP 750773 Ulan Phillip Ulan Coal Mines Ltd. Pt. Lot 91 DP 755442 Moolarben Phillip Ulan Coal Mines Ltd. Pt. Lot 92 DP 755442 Moolarben Phillip Ulan Coal Mines Ltd. Pt. Lot 13 DP 1152406 Lennox Phillip Ulan Coal Mines Ltd. Pt. Lot 14 DP 1152046 Lennox Phillip Mid-Western Regional Council Lot 16 DP 1140073 Lennox Phillip Mid-Western Regional Council Lot 17 DP 1140073 Lennox Phillip Crown Carrs Gap Road Moolarben Phillip Crown Saddlers Creek Road Crown Ulan Road Crown Ulan-Wollar Road	Ulan Coal Mines Ltd.	Pt. Lot 1	DP 720332	Ulan	•	46
Ulan Coal Mines Ltd. Pt. Lot 20 DP 755439 Lennox Phillip Ulan Coal Mines Ltd. Pt. Lot 242 DP 755442 Moolarben Phillip Ulan Coal Mines Ltd. Pt. Lot 253 DP 755442 Moolarben Phillip Ulan Coal Mines Ltd. Pt. Lot 44 DP 736630 Lennox/Ulan Phillip Ulan Coal Mines Ltd. Pt. Lot 46 DP 736630 Lennox Phillip Ulan Coal Mines Ltd. Pt. Lot 47 DP 736630 Lennox Phillip Ulan Coal Mines Ltd. Pt. Lot 48 DP 736630 Lennox Phillip Ulan Coal Mines Ltd. Pt. Lot 48 DP 736630 Lennox Phillip Ulan Coal Mines Ltd. Pt. Lot 48 DP 736630 Lennox Phillip Ulan Coal Mines Ltd. Pt. Lot 50 DP 736630 Lennox Phillip Ulan Coal Mines Ltd. Pt. Lot 75 DP 750773 Ulan Phillip Ulan Coal Mines Ltd. Pt. Lot 91 DP 755442 Moolarben Phillip Ulan Coal Mines Ltd. Pt. Lot 92 DP 755442 Moolarben Phillip Ulan Coal Mines Ltd. Pt. Lot 13 DP 1152406 Lennox Phillip Ulan Coal Mines Ltd. Pt. Lot 14 DP 1152046 Lennox Phillip Mid-Western Regional Council Lot 16 DP 1140073 Lennox Phillip Mid-Western Regional Council Lot 17 DP 1140073 Lennox Phillip Crown Carrs Gap Road Moolarben Phillip Crown Saddlers Creek Road Crown Ulan Road Crown Ulan-Wollar Road						46
Ulan Coal Mines Ltd. Pt. Lot 242 DP 755442 Moolarben Phillip Ulan Coal Mines Ltd. Pt. Lot 253 DP 755442 Moolarben Phillip Ulan Coal Mines Ltd. Pt. Lot 44 DP 736630 Lennox/Ulan Phillip Ulan Coal Mines Ltd. Pt. Lot 46 DP 736630 Lennox Phillip Ulan Coal Mines Ltd. Pt. Lot 47 DP 736630 Lennox Phillip Ulan Coal Mines Ltd. Pt. Lot 48 DP 736630 Lennox Phillip Ulan Coal Mines Ltd. Pt. Lot 48 DP 736630 Lennox Phillip Ulan Coal Mines Ltd. Pt. Lot 50 DP 736630 Lennox Phillip Ulan Coal Mines Ltd. Pt. Lot 50 DP 736630 Lennox Phillip Ulan Coal Mines Ltd. Pt. Lot 75 DP 750773 Ulan Phillip Ulan Coal Mines Ltd. Pt. Lot 91 DP 755442 Moolarben Phillip Ulan Coal Mines Ltd. Pt. Lot 92 DP 755442 Moolarben Phillip Ulan Coal Mines Ltd. Pt. Lot 13 DP 1152406 Lennox Phillip Ulan Coal Mines Ltd. Pt. Lot 14 DP 1152046 Lennox Phillip Mid-Western Regional Council Lot 16 DP 1140073 Lennox Phillip Mid-Western Regional Council Lot 17 DP 1140073 Lennox Phillip Crown Carrs Gap Road Moolarben Phillip Crown Saddlers Creek Road Crown Ulan Road Crown Ulan Road Crown Ulan-Wollar Road						46
Ulan Coal Mines Ltd.  Pt. Lot 253 DP 755442 Moolarben Phillip Ulan Coal Mines Ltd.  Pt. Lot 44 DP 736630 Lennox/Ulan Phillip Ulan Coal Mines Ltd.  Pt. Lot 46 DP 736630 Lennox Phillip Ulan Coal Mines Ltd.  Pt. Lot 47 DP 736630 Lennox Phillip Ulan Coal Mines Ltd.  Pt. Lot 48 DP 736630 Lennox Phillip Ulan Coal Mines Ltd.  Pt. Lot 48 DP 736630 Lennox Phillip Ulan Coal Mines Ltd.  Pt. Lot 50 DP 736630 Lennox Phillip Ulan Coal Mines Ltd.  Pt. Lot 75 DP 750773 Ulan Phillip Ulan Coal Mines Ltd.  Pt. Lot 91 DP 755442 Moolarben Phillip Ulan Coal Mines Ltd.  Pt. Lot 92 DP 755442 Moolarben Phillip Ulan Coal Mines Ltd.  Pt. Lot 13 DP 1152406 Lennox Phillip Ulan Coal Mines Ltd.  Pt. Lot 14 DP 1152046 Lennox Phillip Mid-Western Regional Council Lot 16 DP 1140073 Lennox Phillip Mid-Western Regional Council Lot 17 DP 1140073 Lennox Phillip Mid-Western Regional Council Lot 20 DP 1140073 Lennox Phillip Crown Carrs Gap Road Moolarben Phillip Crown Saddlers Creek Road Crown Ulan Road Ulan-Wollar Road Crown Ulan-Wollar Road Crown Ulan-Wollar Road					· ·	46
Ulan Coal Mines Ltd.  Pt. Lot 44  DP 736630  Lennox/Ulan  Phillip  Ulan Coal Mines Ltd.  Pt. Lot 46  DP 736630  Lennox  Phillip  Ulan Coal Mines Ltd.  Pt. Lot 47  DP 736630  Lennox  Phillip  Ulan Coal Mines Ltd.  Pt. Lot 48  DP 736630  Lennox  Phillip  Ulan Coal Mines Ltd.  Pt. Lot 50  DP 736630  Lennox  Phillip  Ulan Coal Mines Ltd.  Pt. Lot 50  DP 736630  Lennox  Phillip  Ulan Coal Mines Ltd.  Pt. Lot 50  DP 736630  Lennox  Phillip  Ulan Coal Mines Ltd.  Pt. Lot 75  DP 750773  Ulan  Phillip  Ulan Coal Mines Ltd.  Pt. Lot 91  DP 755442  Moolarben  Phillip  Ulan Coal Mines Ltd.  Pt. Lot 192  DP 755442  Moolarben  Phillip  Ulan Coal Mines Ltd.  Pt. Lot 13  DP 1152406  Lennox  Phillip  Ulan Coal Mines Ltd.  Pt. Lot 14  DP 1152046  Lennox  Phillip  Mid-Western Regional Council  Lot 16  DP 1140073  Lennox  Phillip  Mid-Western Regional Council  Lot 20  DP 1140073  Lennox  Phillip  Crown  Carrs Gap Road  Moolarben  Phillip  Crown  Saddlers Creek Road  Crown  Ulan Road  Crown  Ulan-Wollar Road						46
Ulan Coal Mines Ltd. Pt. Lot 46 DP 736630 Lennox Phillip Ulan Coal Mines Ltd. Pt. Lot 47 DP 736630 Lennox Phillip Ulan Coal Mines Ltd. Pt. Lot 48 DP 736630 Lennox Phillip Ulan Coal Mines Ltd. Pt. Lot 50 DP 736630 Lennox Phillip Ulan Coal Mines Ltd. Pt. Lot 55 DP 750773 Ulan Phillip Ulan Coal Mines Ltd. Pt. Lot 91 DP 755442 Moolarben Phillip Ulan Coal Mines Ltd. Pt. Lot 92 DP 755442 Moolarben Phillip Ulan Coal Mines Ltd. Pt. Lot 13 DP 1152406 Lennox Phillip Ulan Coal Mines Ltd. Pt. Lot 14 DP 1152046 Lennox Phillip Mid-Western Regional Council Lot 16 DP 1140073 Lennox Phillip Mid-Western Regional Council Lot 17 DP 1140073 Lennox Phillip Mid-Western Regional Council Lot 20 DP 1140073 Lennox Phillip Crown Carrs Gap Road Moolarben Phillip Crown Saddlers Creek Road Crown Ulan Road Crown Ulan—Wollar Road					-	46
Ulan Coal Mines Ltd. Pt. Lot 47 DP 736630 Lennox Phillip Ulan Coal Mines Ltd. Pt. Lot 48 DP 736630 Lennox Phillip Ulan Coal Mines Ltd. Pt. Lot 50 DP 736630 Lennox Phillip Ulan Coal Mines Ltd. Pt. Lot 75 DP 750773 Ulan Phillip Ulan Coal Mines Ltd. Pt. Lot 91 DP 755442 Moolarben Phillip Ulan Coal Mines Ltd. Pt. Lot 92 DP 755442 Moolarben Phillip Ulan Coal Mines Ltd. Pt. Lot 13 DP 1152406 Lennox Phillip Ulan Coal Mines Ltd. Pt. Lot 14 DP 1152046 Lennox Phillip Mid-Western Regional Council Lot 16 DP 1140073 Lennox Phillip Mid-Western Regional Council Lot 17 DP 1140073 Lennox Phillip Mid-Western Regional Council Lot 20 DP 1140073 Lennox Phillip Crown Carrs Gap Road Moolarben Phillip Crown Saddlers Creek Road Crown Ulan Road Crown Ulan-Wollar Road						46
Ulan Coal Mines Ltd.  Pt. Lot 48  DP 736630  Lennox  Phillip  Ulan Coal Mines Ltd.  Pt. Lot 50  DP 736630  Lennox  Phillip  Ulan Coal Mines Ltd.  Pt. Lot 75  DP 750773  Ulan  Phillip  Ulan Coal Mines Ltd.  Pt. Lot 91  DP 755442  Moolarben  Phillip  Ulan Coal Mines Ltd.  Pt. Lot 92  DP 755442  Moolarben  Phillip  Ulan Coal Mines Ltd.  Pt. Lot 13  DP 1152406  Lennox  Phillip  Ulan Coal Mines Ltd.  Pt. Lot 14  DP 1152046  Lennox  Phillip  Mid-Western Regional Council  Lot 16  DP 1140073  Lennox  Phillip  Mid-Western Regional Council  Lot 17  DP 1140073  Lennox  Phillip  Mid-Western Regional Council  Lot 20  DP 1140073  Lennox  Phillip  Crown  Carrs Gap Road  Moolarben  Phillip  Crown  Saddlers Creek Road  Crown  Ulan Road  Crown  Ulan—Wollar Road						46
Ulan Coal Mines Ltd. Pt. Lot 50 DP 736630 Lennox Phillip Ulan Coal Mines Ltd. Pt. Lot 75 DP 750773 Ulan Phillip Ulan Coal Mines Ltd. Pt. Lot 91 DP 755442 Moolarben Phillip Ulan Coal Mines Ltd. Pt. Lot 92 DP 755442 Moolarben Phillip Ulan Coal Mines Ltd. Pt. Lot 13 DP 1152406 Lennox Phillip Ulan Coal Mines Ltd. Pt. Lot 14 DP 1152046 Lennox Phillip Ulan Coal Mines Ltd. Pt. Lot 14 DP 1152046 Lennox Phillip Mid-Western Regional Council Lot 16 DP 1140073 Lennox Phillip Mid-Western Regional Council Lot 17 DP 1140073 Lennox Phillip Mid-Western Regional Council Lot 20 DP 1140073 Lennox Phillip Crown Carrs Gap Road Moolarben Phillip Crown Saddlers Creek Road Crown Ulan Road Moolarben Phillip						46
Ulan Coal Mines Ltd. Pt. Lot 75 DP 750773 Ulan Phillip Ulan Coal Mines Ltd. Pt. Lot 91 DP 755442 Moolarben Phillip Ulan Coal Mines Ltd. Pt. Lot 92 DP 755442 Moolarben Phillip Ulan Coal Mines Ltd. Pt. Lot 13 DP 1152406 Lennox Phillip Ulan Coal Mines Ltd. Pt. Lot 14 DP 1152046 Lennox Phillip Ulan Coal Mines Ltd. Pt. Lot 14 DP 1152046 Lennox Phillip Mid-Western Regional Council Lot 16 DP 1140073 Lennox Phillip Mid-Western Regional Council Lot 20 DP 1140073 Lennox Phillip Crown Carrs Gap Road Moolarben Phillip Crown Moolarben Road Moolarben Phillip Crown Saddlers Creek Road Crown Ulan Road Crown Ulan-Wollar Road						46
Ulan Coal Mines Ltd.  Pt. Lot 91  DP 755442  Moolarben  Phillip  Ulan Coal Mines Ltd.  Pt. Lot 92  DP 755442  Moolarben  Phillip  Ulan Coal Mines Ltd.  Pt. Lot 13  DP 1152406  Lennox  Phillip  Ulan Coal Mines Ltd.  Pt. Lot 14  DP 1152046  Lennox  Phillip  Mid-Western Regional Council  Lot 16  DP 1140073  Lennox  Phillip  Mid-Western Regional Council  Lot 17  DP 1140073  Lennox  Phillip  Crown  Carrs Gap Road  Moolarben  Phillip  Crown  Moolarben  Moolarben  Phillip  Crown  Saddlers Creek Road  Crown  Ulan Road  Crown  Ulan-Wollar Road					•	46
Ulan Coal Mines Ltd.  Pt. Lot 92  DP 755442  Moolarben  Phillip  Ulan Coal Mines Ltd.  Pt. Lot 13  DP 1152406  Lennox  Phillip  Ulan Coal Mines Ltd.  Pt. Lot 14  DP 1152046  Lennox  Phillip  Mid-Western Regional Council  Lot 16  DP 1140073  Lennox  Phillip  Mid-Western Regional Council  Lot 17  DP 1140073  Lennox  Phillip  Crown  Carrs Gap Road  Moolarben  Phillip  Crown  Moolarben  Moolarben  Phillip  Crown  Ulan Road  Crown  Ulan-Wollar Road						46
Ulan Coal Mines Ltd.  Pt. Lot 13 DP 1152406 Lennox Phillip Ulan Coal Mines Ltd.  Pt. Lot 14 DP 1152046 Lennox Phillip Mid-Western Regional Council Lot 16 DP 1140073 Lennox Phillip Mid-Western Regional Council Lot 17 DP 1140073 Lennox Phillip Mid-Western Regional Council Lot 20 DP 1140073 Lennox Phillip Crown Carrs Gap Road Moolarben Phillip Crown Moolarben Road Moolarben Phillip Crown Saddlers Creek Road Crown Ulan Road Ulan-Wollar Road						46
Ulan Coal Mines Ltd. Pt. Lot 14 DP 1152046 Lennox Phillip Mid-Western Regional Council Lot 16 DP 1140073 Lennox Phillip Mid-Western Regional Council Lot 17 DP 1140073 Lennox Phillip Mid-Western Regional Council Lot 20 DP 1140073 Lennox Phillip Crown Carrs Gap Road Moolarben Phillip Crown Moolarben Road Moolarben Phillip Crown Saddlers Creek Road Crown Ulan Road Crown Ulan-Wollar Road						46
Mid-Western Regional Council Lot 16 DP 1140073 Lennox Phillip Mid-Western Regional Council Lot 17 DP 1140073 Lennox Phillip Mid-Western Regional Council Lot 20 DP 1140073 Lennox Phillip Crown Carrs Gap Road Moolarben Phillip Crown Moolarben Road Moolarben Phillip Crown Saddlers Creek Road Crown Ulan Road Ulan-Wollar Road						46
Mid-Western Regional Council Lot 17 DP 1140073 Lennox Phillip Mid-Western Regional Council Lot 20 DP 1140073 Lennox Phillip Crown Carrs Gap Road Moolarben Phillip Crown Moolarben Road Moolarben Phillip Crown Saddlers Creek Road Crown Ulan Road Ulan-Wollar Road					-	-
Mid-Western Regional CouncilLot 20DP 1140073LennoxPhillipCrownCarrs Gap RoadMoolarbenPhillipCrownMoolarben RoadMoolarbenPhillipCrownSaddlers Creek RoadCrownCrownUlan RoadUlan-Wollar Road						_
CrownCarrs Gap RoadMoolarbenPhillipCrownMoolarben RoadMoolarbenPhillipCrownSaddlers Creek RoadCrownUlan RoadCrownCrownUlan-Wollar RoadCrownCrown						_
Crown     Moolarben Road     Moolarben     Phillip       Crown     Saddlers Creek Road						_
Crown Saddlers Creek Road Crown Ulan Road Ulan-Wollar Road					· ·	_
Crown Ulan Road Crown Ulan-Wollar Road				Widdialbell	1 mily	_
Crown Ulan-Wollar Road Ulan-Wollar Road			ok Road			
			Road			
	Olowii					<del>-</del> -
Crown Reserve for Public School Phillip	Crown			Moolarben	Phillip	_

Owner	Description	Parish	County	EA ID
Crown	Lot 176 DP 755442  Reserve for future public requirements R65457	Moolarben	Phillip	-
Crown	Pt. Lot 204 DP 755442 Reserve for future public requirements R65457	Moolarben	Phillip	-
Crown	Pt. Lot 290 DP 704098 Reserve for Access	Moolarben	Phillip	-
Crown	Pt. Lot 7009 DP 1025321 Vacant Crown Land	Moolarben	Phillip	-
Crown	Pt. Lot 31 DP 755439 Vacant Crown Land	Lennox	Phillip	-
Crown	Pt. Lot 7010 DP 1025345 Vacant Crown Land	Moolarben	Phillip	-
Crown	Pt. Lot 7302 DP 1143562 Reserve for Resting Place R.82539 Place	Lennox	Phillip	-
Crown	Lot 33 DP 755439	Lennox	Phillip	-
Crown	Lot 34 DP 755439	Lennox	Phillip	-
Crown	Lot 55 DP 722794	Lennox	Phillip	-
Crown	Lot 56 DP 722795	Lennox	Phillip	-
Crown	Pt. Lot 43 DP 736630	Lennox/Ulan	Phillip	-
Crown	Unidentified (Refer Plan O857C)	Moolarben	Phillip	-
Crown	Unidentified (Refer Plan - No 11 0857C)	Wilpinjong	Phillip	-
Crown	Unidentified Crown Road - No 12 (Refer Plan 0857C)	Moolarben	Phillip	-
Crown	Unidentified Crown Road - No 13 (Refer Plan 0857C)	Wilpinjong	Phillip	-
Crown	Unidentified Crown Road - No 14 (Refer Plan 0857C)	Moolarben	Phillip	-
Crown	Unidentified Crown Road - No 15 (Refer Plan 0857C)	Moolarben	Phillip	-
Crown	Unidentified Crown Road - No 16 (Refer 0857C)	Moolarben	Phillip	-
Crown	Unidentified (Refer O857C) Plan	Moolarben	Phillip	-
Crown	Unidentified (Refer O857C) - No 18	Moolarben	Phillip	-
Crown	Unidentified (Refer Plan O857C)	Moolarben	Phillip	-
Crown	Unidentified Crown Road - No 20 (Refer 0857C)	Moolarben	Phillip	-
Crown	Unidentified Crown Road - No 21 (Refer 0857C)	Moolarben	Phillip	-
Crown	Unidentified (Refer O857C)  - No 22	Moolarben	Phillip	-
Crown	Unidentified Crown Road - No 6 (Refer O857C)	Lennox	Phillip	-
Crown	Unidentified (Refer Plan	Lennox	Phillip	-

Owner	Description			Parish	County	EA ID
	Crown Road - No 7	0857C)				
Crown	Unidentified Crown Road - No 8	(Refer 0857C)	Plan	Lennox	Phillip	-
Crown	Unidentified Crown Road - No 9	(Refer 0857C)	Plan	Moolarben	Phillip	-
Crown	Lot 7303 Vacant Crown Land	DP 1143562		Lennox	Phillip	-
Crown	Lot 7005 Vacant Crown Land	DP 1096180		Lennox	Phillip	-
Crown	Vacant Crown Land - No 5	(Refer 0857C)	Plan	Lennox	Phillip	-
State Rail Authority	Sandy Hollow-	-Gulgong Rail	way			-

## APPENDIX 2: GENERAL LAYOUT OF PROJECT

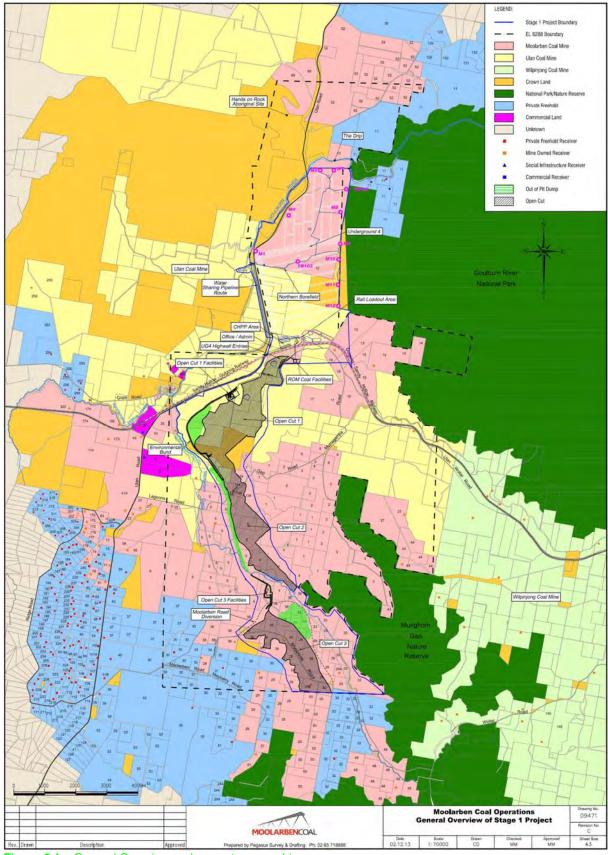


Figure 2.1 – General Overview and property ownership

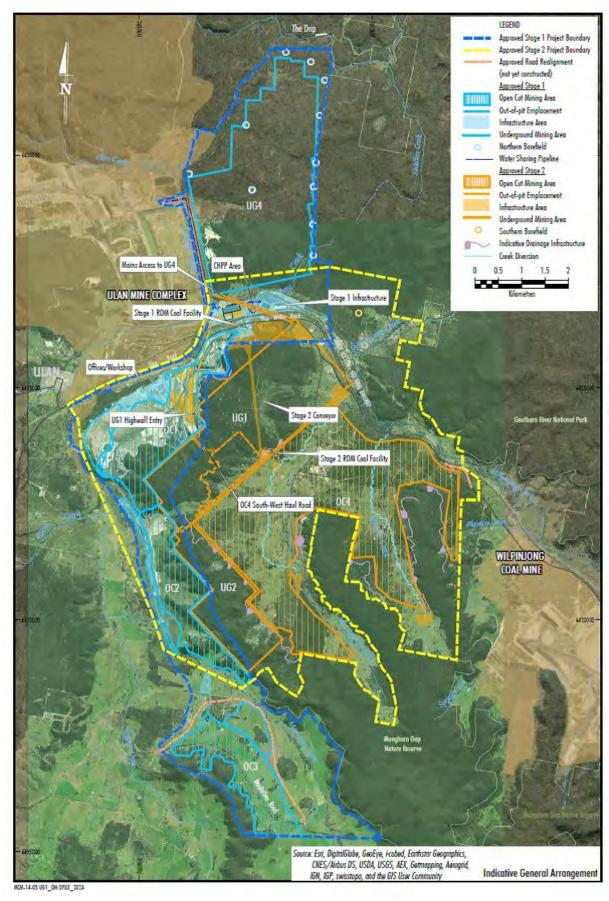


Figure 2.2 – Indicative General Arrangement

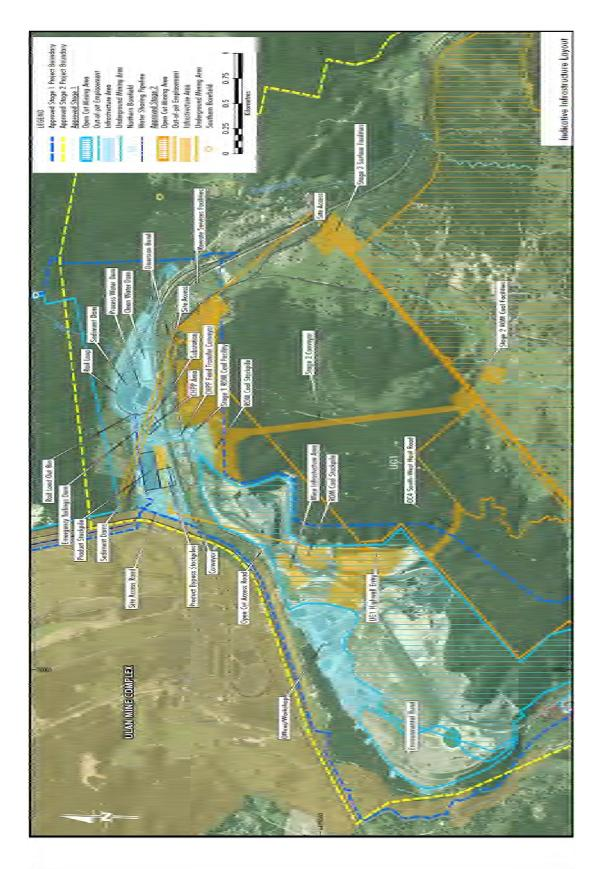


Figure 2.3 – Indicative Infrastructure Arrangement

#### APPENDIX 3: STATEMENT OF COMMITMENTS

# (1) Protect The Drip and Goulburn River Corner Gorge

The Drip and the Goulburn River Corner Gorge are shown on the plan titled "Moolarben Coal Mine – Preferred Mine Plan General Layout" contained in Appendix A9 to the "Moolarben Coal Project Response to Submissions".

Moolarben will conduct its underground mining operations consistent with the Preferred Project Underground No. 4 layout to protect the Goulburn River features known as the Drip, the Goulburn River Corner Gorge and associated cliffs so that there is no damage whilst seeking to maximise recovery of coal resources and as may be required by any conditions of project approval for the Moolarben Coal Project.

# (2) Shift Change

Moolarben undertakes to schedule its major employee shift changes to times outside the hours of 8.15 to 9.00 am and 3.15 to 4.00 pm Monday to Friday to seek to reduce overlap of employee traffic and school transport and as may be required by any conditions of project approval for the Moolarben Coal Project.

#### (3) Replace Water

Moolarben will compensate or replace waters (similar quality and quantity) lost by a private landholder as a consequence of the Moolarben Coal Project in accordance with the adopted protocols and procedures contained in the Moolarben Coal Project Environmental Management System and as may be required by any conditions of project approval for the Moolarben Coal Project.

#### (4) Environmental Management System

Moolarben will prepare and implement an Environmental Management System containing Environmental Management Plans, and Mine Operating Plan for the life of the Moolarben Coal Project consistent with the Environmental Assessment Report, the Response to Submissions Report, the Preferred Project Report, subsequent modification applications and as may be required by any conditions of project approval for the Moolarben Coal Project.

# (5) Noise in School Rooms

Moolarben in consultation with the Ulan Public School and the Department of Education will undertake agreed works to ameliorate potential noise and dust impacts associated with the Moolarben Coal Project upon classrooms and general school operations.

Moolarben will, should the Department of Education request, on a reasonable basis relating to the effect of noise and dust from the Moolarben Coal Project, negotiate to contribute to or meet reasonable costs toward relocating the school.

## (6) Land Purchase Commitment

Moolarben will accept an obligation to purchase (if so required by any affected private landholder) any land affected by operations of the Moolarben Coal Project in accordance with any requirement to do so as provided in any project approval for the Moolarben Coal Project.

#### (7) Mine Water Sharing Plan

Moolarben will seek to enter into a mine water sharing plan in respect of mining operations of the Ulan Coal Mine and Wilpinjong Coal Mine under the auspices of the Director General of the Department of Planning and as may be required by any conditions of project approval for the Moolarben Coal Project.

#### (8) **Voluntary Planning Agreement**

Moolarben will enter into a Voluntary Planning Agreement with Mid Western Regional Council and the Minister for Planning incorporating the principles contained in the offer by Moolarben to the Minister for Planning on 4 September 2007 to enter into the Voluntary Planning Agreement.

## (9) Employ Local People

Moolarben will, wherever possible and feasible, employ appropriately qualified persons residing within the local area.

### (10) Traineeships

Moolarben will provide traineeships for the youth of the local community.

## (11) Dronvisa Quarry

Moolarben will seek to enter into an operational agreement with Dronvisa Quarry with regard to the safe continuation of its operations in conjunction with underground mining.

## (12) Ecology

Moolarben will enter into such arrangements as may be required by the Secretary to provide for ecological offsets as proposed in the Environmental Assessment, Preferred Project Report, subsequent modification applications and as may be required by any conditions of project approval for the Moolarben Coal Project.

## (13) Flows in the Goulburn River – Co-operative Monitoring Program

Moolarben will use its reasonable endeavours to agree and implement a monitoring program in cooperation with the Ulan and Wilpinjong mines (and to the reasonable requirement of the Director General who will consult with the NOW) to identify any potential for any change in the water flows in the Goulburn River due to mining at the Moolarben, Ulan and Wilpinjong mines and as may be required by any conditions of project approval for the Moolarben Coal Project.

(14) Mine Water Management and Salinity – Sharing with Ulan and Wilpinjong
Moolarben will use its reasonable endeavours to agree and implement a co-operative
arrangement with and enter into a life of mine agreement between the Ulan and
Wilpinjong mines (the "Mines") to establish, implement and operate water sharing and
use plans and procedures with the objective of minimising the removal by the Mines of
water from the environment and the discharge of minewaters by the Mines to the
environment and which shall address the ability of the Mines to utilise mine water
produced by the Mines between the Mines and as may be required by any conditions of
project approval for the Moolarben Coal Project.

# (15) Salinity Off Sets

- Bobadeen Irrigation Scheme ("BIS") - Salinity Offset Management Plan ("SOMP") In the event that the Moolarben Coal Project reduces the capacity for the removal of salt from the Salinty Offset Management Plan area operated by Ulan Mine in conjunction with the Bobadeen Irrigation Scheme under Environment Protection Licence 394, then Moolarben will, at its election, either:

- take from Ulan that volume of water that would otherwise have been used in the BIS: OR
- provide an area of land with equivalent salt removal capacity; AND
- any disputed issue will be determined by an appropriately qualified expert agreed between Moolarben and Ulan and in default appointed by the Director General of Planning.

#### (16) Haulage of Coal to the West by Rail

Prior to the haulage of coal by rail to the west of the Moolarben Coal Project, Moolarben shall notify the Secretary with details of expected tonnages, train size and rail scheduling and where practicable schedule rail haulage during daylight hours only through the town of Mudgee as may otherwise be required by any conditions of project approval for the Moolarben Coal Project.

# (17) Traffic Management – Mid Western Regional Council

Moolarben acknowledges the need for it to contribute to the upgrade and maintenance of aspects of the local road system affected by the operation of the Moolarben Coal Project

and commits to implement the Voluntary Planning Agreement in satisfaction of the principles of that agreement.

# (18) Additional Management and Mitigation – Modification of Stage 1

Moolarben commits to implementing the following management and mitigation measures to ensure that impacts associated with modifications to the Moolarben Coal Project are minimised.

Environmental Aspect	Management and Mitigation Commitments					
Air quality	<ul> <li>Management and monitoring of air quality will continue to be undertaken in accordance with the best management practices set out in an approved Air Quality Management Plan.</li> <li>Dust control measures will be used on internal haul roads.</li> <li>Raw coal transfer and rejects conveyors will be partially enclosed.</li> <li>Dust sprays will be fitted to the dump hopper.</li> <li>Water carts will be used to minimise dust generation from unsealed access tracks and construction areas, where required.</li> <li>A TEOM will be located to the southwest of the project to enable pro-active dust management and compliance monitoring for private residences to the south of the project prior to mining in Open Cut 2.</li> <li>Use of a TEOM located to the northeast of the project for measuring background dust levels.</li> <li>MCO will continue to report annually in the AEMR, the total amount of greenhouse gas emissions from the MCP and the effectiveness of measures implemented to achieve energy savings.</li> </ul>					
Noise	<ul> <li>Management and monitoring of noise will continue to be undertaken in accordance with an approved Noise Management Plan, including proactive and reactive management.</li> <li>MCO further commits to:         <ul> <li>Limiting northern borefield construction hours from 7am to 6pm Monday to Friday (inclusive).</li> <li>Limiting surface water management infrastructure upgrade construction hours from 7:00am to 5:00pm Monday to Saturday (inclusive).</li> <li>Fitting haul trucks with noise attenuation equipment to meet sound power levels assumed in the Stage 1 EA and subsequent noise Impact assessments</li> <li>Specifying sound power levels in supply contracts for mobile plant and equipment, where appropriate.</li> <li>Fitting northern borefield water supply/dewatering bores with submersible pumps.</li> <li>Use of a temporary power supply generator located near the borefield pipeline outlet, at least 4km from the nearest private residence, unless power is provided from the electricity network.</li> <li>Maintaining awareness of best practice noise mitigation technologies and alternative operating methodologies, and continuing to investigate the potential for further noise reductions to the haul truck fleet through potential additional noise attenuation and mitigation opportunities (such as Duratray).</li> <li>Designing and locating the haul roads behind earthen bunds as far as practically possible.</li> </ul> </li> </ul>					

<ul> <li>Management and monitoring of ecology will continue to be undertaken in accordance with an approved Landscape Management Plan (or equivalent), which will be reviewed and updated as required to incorporate the Open Cut 1 and Open Cut 2 extension areas.</li> <li>Where possible, construction works in areas of known and potential threatened woodland species habitat will be avoided during their breeding cycle.</li> <li>Pre-clearing fauna surveys will be undertaken prior to ground clearing disturbance.</li> <li>One of two hollow bearing trees within the rail loop alignment will be retained (where possible).</li> <li>Tree hollows and other habitat features will be salvaged for use as compensatory habitat, in rehabilitation areas.</li> </ul>
<ul> <li>The cleared area along the mining lease boundary will be rehabilitated and revegetated to enable cleared EEC to re-establish.</li> <li>Disturbed areas not required for ongoing access and maintenance will be rehabilitated. Endemic species will be used to supplement natural vegetation regeneration, where required.</li> <li>Groundcover will be maintained to minimise the risk of soil erosion, wherever practicable. Feral animals, weeds and pests will be controlled.</li> <li>MCO further commits to: <ul> <li>Undertake a detailed flora and fauna inventory and mapping of the vegetation types and threatened species for properties proposed to offset the clearing impacts of the Open Cut 1 and Open Cut 2 extension areas.</li> <li>Manage offset and rehabilitation areas in accordance with a Rehabilitation and Offset Management Plan (ROMP or equivalent plan) to improve biodiversity outcomes.</li> <li>Provide adequate funds to implement the management measures described in the ROMP.</li> <li>Implement the management actions specific to each property and report annually on the implementation of the plan to relevant stakeholders.</li> <li>Arrange for the independent review of the adequacy and implementation of the ROMP every three years.</li> <li>Provide long-term security of offset areas through an appropriate mechanism (such as a conservation covenant) agreed to with relevant stakeholders.</li> <li>Provide an alternative secure offset property of at least equivalent biodiversity value where long-term security of a nominated offset property is not achievable.</li> <li>Investigate potential roosting sites for bat activity on properties proposed to offset the impacts of Open Cut 1 and Open Cut 2 extension areas.</li> <li>Investigate use of artificial roosting sites for microbat habitat augmentation where offset areas are determined not to have sufficient roosting habitat.</li> <li>Carry out targeted spring surveys for Diuris Tricolor in potential habitat areas within Open Cut 1 and Open Cut 2 extension areas. Where Diuris</li></ul></li></ul>
<ul> <li>identified in disturbance areas, these will be translocated to suitable offset property habitat areas consistent with the monitoring and reporting requirements of the Australian Network for Plant Conservation translocation guidelines (ANPC, 2004).</li> <li>Review land use history of Derived Native Grassland offset areas (including, where possible, cultivation, fertiliser application, soil nutrient levels and ground cover species) to inform appropriate management and performance and completion criteria. Where monitoring indicates these areas are not recovering as expected within the first five years of management alternative management measures will be investigated.</li> <li>Maintain existing third party access arrangements on offset properties, where required.</li> <li>Progressive rehabilitation of disturbed areas and re-use of habitat features (e.g. hollow logs, rocks) in rehabilitation areas to minimise the habitat resource</li> </ul>

Environmental Aspect	Management and Mitigation Commitments
Cultural heritage	<ul> <li>Cultural heritage sites will be monitored and managed according to the measures described in an approved Aboriginal Cultural Heritage Management Plan.</li> <li>Cultural heritage sites adjacent to and outside construction, mining and general disturbance areas will have appropriate controls in place to prevent potential disturbance.</li> </ul>
	<ul> <li>Cultural heritage monitoring and salvage will be undertaken by a qualified archaeologist and members of the Aboriginal Stakeholder community groups (Mudgee Local Aboriginal Land Council based in Mudgee; North-East Wiradjuri Pty Ltd, based in Ulan; Murong Gialinga Aboriginal and Torres Strait Islander Corporation, based in Mudgee; and Warrabinga Native Title Claimants Aboriginal Corporation, based in Kandos).</li> </ul>
	Where additional cultural heritage sites are identified, these sites will be managed in accordance with the measures described in the Aboriginal Cultural Heritage Management Plan.
	Local Aboriginal community representatives will be involved in the recording, salvaging and storing of cultural heritage objects impacted by site works.  The Aboriginal Community representatives will be involved in the recording, salvaging and storing of cultural heritage objects impacted by site works.
	The Aboriginal Cultural Heritage Management Plan will be updated to include:
	- Additional registered parties as necessary.
	- Sub-surface testing and potential salvage of S1MC343-345 and S1MC352 where
	blasting is assessed to adversely impact these sites.  - Test excavation and potential salvage of S1MC331 and S1MC334.
Water	Erosion and sediment control measures detailed in an approved Erosion and Sediment Control Plan (or equivalent) will be implemented.
	Water pressure will be monitored at the inlet and outlet of the water sharing and borefield pipeline network, and the entire length of pipeline will be inspected regularly.
	In the event that a leak or loss of pressure is detected in the water sharing or borefield pipeline network, pumping in that portion of the pipeline network will cease and the resultant cause investigated and remediated.
	Management and monitoring of surface water and groundwater will be undertaken in accordance with an approved Water Management Plan, which will be reviewed and updated, as necessary, to include the Open Cut 1 and Open Cut 2 extension areas and additional surface water management infrastructure. As part of this review, MCO will liaise with the NOW on the water licensing requirements for the open cut extension areas.
	MCO is committed to the effective management of water in the modified landform and where required will develop strategies to this effect, including returning rehabilitated areas to clean water catchments as promptly as practically possible.
	<ul> <li>MCO will abide by the rules of any relevant water sharing plan and return water where required.</li> </ul>
Rehabilitation	<ul> <li>Soils will be stockpiled and used to rehabilitate areas not required for ongoing operations.</li> <li>MCO is committed to progressively rehabilitating mined areas as soon as practical following disturbance, in accordance with an approved Landscape Management Plan (or equivalent Rehabilitation Plan), including returning areas disturbed by mining to their premining land use (unless otherwise agreed with relevant stakeholders). The plan will be updated, as required, to include the Open Cut 1 and Open Cut 2 extension areas. The plan will consider use of terrestrial riparian buffers.</li> </ul>
	The majority of the Open Cut 1 and Open Cut 2 extension areas will be rehabilitated for biodiversity outcomes.  The 45.7 has the Council of Council of the Council of the Council of C
	The 15.7 ha area of Class 3 agricultural land directly impacted by the Open Cut 1 and Open Cut 2 extension areas will be reinstated for agricultural purposes post mining.
Traffic	Appropriate traffic management will be implemented for Ulan Road for construction vehicles entering and leaving the site to Ulan Road and along Saddlers Creek Road, where required.
	MCO is committed to participate in the Ulan Road Strategy and will continue to consult with MWRC in relation to local road strategies.

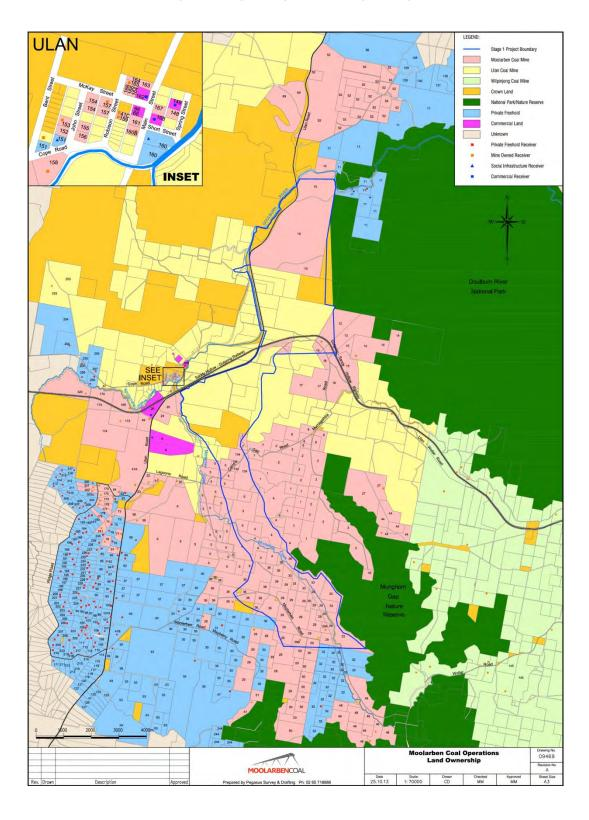
Environmental Aspect	Management and Mitigation Commitments				
Visual	Trees and shrubs will be planted to provide a visual screen:				
	<ul> <li>To the switch and bore pads located adjacent to Saddlers Creek Road, where required.</li> </ul>				
	<ul> <li>Along the southern edge of Cope Road, where views of Open Cut 1 extension areas will be possible, subject to landowner consent.</li> </ul>				
	The Landscape Management Plan (or equivalent) will be reviewed and updated to describe the measures that will be implemented to manage visual impacts associated with the Open Cut 1 and Open Cut 2 extension areas, such as:				
	- Vegetation screen planting, subject to land owner's consent, along the southern				
	edge of Cope Road, in areas visually affected by direct views of the Open Cut 1				
	<ul> <li>extension area.</li> <li>Investigating the feasibility of targeted vegetation screen planting for affected properties along Ridge Road (with direct views from the residence to both Open Cut 1 and Open Cut 2 extension areas), to mitigate the visual and lighting impacts of Open Cut 1 and Open Cut 2 extension areas, subject to landowner consent.</li> <li>Building-up out-of-pit embankments first so that continued operations are obscured by the embankment. Wherever possible out-of-pit emplacements around the perimeter will be established first, providing a visual screen while work is undertaken in the central part of the emplacement.</li> <li>Seeding and grassing embankment outer faces visually exposed to private residents as soon as practically possible to soften the view.</li> <li>Where possible, maintaining a strip of vegetation along the leading face of the ridgeline associated with the Open Cut 1 extension area to provide a visual screen to workings for as long as practical.</li> <li>Use of operational screening measures such as landform re-establishment sequencing and lighting management.</li> </ul>				
	<ul> <li>Progressive rehabilitation.</li> <li>As far as practically possible, and where mine safety allows, management protocols will</li> </ul>				
	be established and implemented to:				
	<ul> <li>Locate mobile lighting plant to be directed away from private residences.</li> <li>Direct stationary lighting sources below the horizontal to minimise potential light spill.</li> <li>Design lighting systems that minimise light spillage.</li> <li>Avoid lighting of light coloured surfaces that have greater reflectivity.</li> </ul>				
Social	<ul> <li>MCO is committed to prevent or minimise negative social impacts resulting from the MCP and will use its best endeavours to enhance the social benefits of the Project in accordance with its Environment and Community Policy.</li> </ul>				

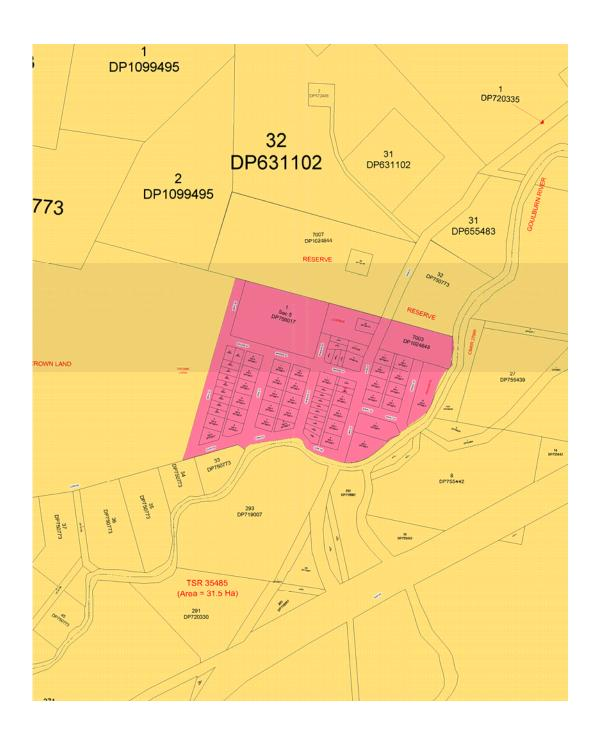
# APPENDIX 4: VOLUNTARY PLANNING AGREEMENT

Funding Area	Minimum Proponent Contribution	Funding Time Frame
Monetary Contribution – open cut product coal	\$1,000,000	Three equal instalments to be paid over a three year period, with the first annual instalment to be paid within seven days of the first loading and dispatch of coal produced from the open cut operations from the Project.
Monetary Contribution – underground product coal	\$300,000	One instalment to be paid within seven days of the first loading and dispatch of coal produced from the underground operations of the Project.
Road Maintenance Contribution – Cope Road and Ulan Road	\$1,000,000	Three equal instalments to be paid over a three year period, with the first instalment to be paid within seven days of the commencement of construction
Road Maintenance Contribution – General	\$1,250,000	\$62,500 each year for a period of 20 years with the first instalment to be paid on the first anniversary of the first loading and dispatch of coal produced from the operations of the Project.
Community Infrastructure Contribution	\$1,000,000	\$100,000 each year for a period of 10 years with the first instalment to be paid on the first anniversary of the first loading and dispatch of coal produced from the operations of the Project.

Note: The "Road Maintenance Contribution – General" and "Community Infrastructure Contribution" must be reviewed and adjusted to take into account any increase in the CPI over time.

# APPENDIX 5: PROPERTY NUMBERS AND LAND OWNERSHIP





No.	NAME	No.	NAME	No.	NAME
1	Moolarben Coal Mine Owned/Controlled Land	82	S.C. Hungerford & M.C. Clemens	164	Moolarben Coal Mine Owned/Controlled Land
2	Moolarben Coal Mine Owned/Controlled Land	83	C.F. & C.R. Wall	165	Moolarben Coal Mine Owned/Controlled Land
3	Moolarben Coal Mine Owned/Controlled Land	84	D.S. Sebelic	166	Moolarben Coal Mine Owned/Controlled Land
4	Moolarben Coal Mine Owned/Controlled Land	85	J. & Z. Nikolovski	167	Moolarben Coal Mine Owned/Controlled Land
5	Moolarben Coal Mine Owned/Controlled Land	86	N.W. Harris	168	PJL Construction Complete Mining Services & Solutions P/L
6	Moolarben Coal Mine Owned/Controlled Land	87	B.J. & K. Howe	169	Moolarben Coal Mine Owned/Controlled Land
7	Moolarben Coal Mine Owned/Controlled Land	88	B.C. Meyers	170	Moolarben Coal Mine Owned/Controlled Land
8	Moolarben Coal Mine Owned/Controlled Land	89	M.V. & H.M. Glover & E. & B.J. Tomlinson	171	J.M. McGregor
9	I.C.I. Australia Operations	90	S.A. Powell	172	Moolarben Coal Mine Owned/Controlled Land
10a,b	Moolarben Coal Mine Owned/Controlled Land	91	H.M. Graham	173	Moolarben Coal Mine Owned/Controlled Land
11	J. Mullins & C. Imrie	92	V.A. Pulicino, J. Bonnici, S. Bonnici & G. Bonnici	174	Moolarben Coal Mine Owned/Controlled Land
12	Moolarben Coal Mine Owned/Controlled Land	93	F. & M. Fenech	175	Moolarben Coal Mine Owned/Controlled Land
13	Moolarben Coal Mine Owned/Controlled Land	94	L.K. Mittermayer	176	Moolarben Coal Mine Owned/Controlled Land
14a	Moolarben Coal Mine Owned/Controlled Land	95	B.J. Wittington	177	Moolarben Coal Mine Owned/Controlled Land
14b	The Minister for National Parks	96	D. Lazicic	178	P. Stone
15	Moolarben Coal Mine Owned/Controlled Land	97	D.J. & M.D. Smith	179	Moolarben Coal Mine Owned/Controlled Land
16	Moolarben Coal Mine Owned/Controlled Land	98	J.P. & M.E. Piper	180	C. & L. Barrett
17	Moolarben Coal Mine Owned/Controlled Land	99	D.E. Jenner & W.B. Jensen	181	S. Forster
18	Moolarben Coal Mine Owned/Controlled Land	100	O. & A. Kapista	182	J. Dutoitcook
19	Moolarben Coal Mine Owned/Controlled Land	101	R.D. & D.M.Z. Hull	183	R. & E. Steines
20	Moolarben Coal Mine Owned/Controlled Land	101a	P.J. Kearns	184	L. Stevenson
21	Moolarben Coal Mine Owned/Controlled Land	102	K.A. Roberts	185	L. Stevenson
22	Moolarben Coal Mine Owned/Controlled Land	103	S.B. Burnett & S.L. Grant	186	R. & I. Adamson
23	Moolarben Coal Mine Owned/Controlled Land	104	R.A. & L.A. Deeben	187	B. & K. Feeney
24	Moolarben Coal Mine Owned/Controlled Land	105	D.J. & N. Katsikaris	188	K. & T. Fielding
25	Moolarben Coal Mine Owned/Controlled Land	106	T.B. & J.H. Reid	189	M,M,D & A Goggin & J.A,P & R Hyde
26	Forty North Pty Limited	107	Z.J. & M. & A.A. Raso, B. Poplasen	190	T. & L. Sahyoun
27	Moolarben Coal Mine Owned/Controlled Land	108	R. Varga	191	B. & T. Lasham
28	Moolarben Coal Mine Owned/Controlled Land	109	D.A. & V.M. Evans	192	R. & J. Williams
29a,b	Moolarben Coal Mine Owned/Controlled Land	110	J.T. Thompson & H.T. Evans	193	D.J. Moloney
30	R. Cox	111	G.J. & N.J. McEwan	194	P. & K. Potts
31	M. Cox	112	M.J. & L.M. Croft	195	R. Cottam
32	D. & J. Stokes	113	C.P.G. Ratcliff	196	F. Saxberg & F. Weir

No.	NAME	No.	NAME	No.	NAME
33	Moolarben Coal Mine	114	T.F. & K. Holland	197	P. Gorm & I. Neilsen
34	Owned/Controlled Land  J. Asztalos	115	A.K. & B.H. Ouinn	198	G.R. & M.E. Metcalfe
34	P. Johnson, M. & G.	110	A.R. & B.H. Oullin	190	G.K. & W.L. Wetcalle
35	Thompson, P. & F. Debreczeny	116	D.J. & S.M. Reid	199	P. Gorm & I. Neilsen
36	Moolarben Coal Mine Owned/Controlled Land	117	J.M. Dick	200	V.K. Grimshaw
37	J. Szymkarczuk	118	A. Scott	201	K. & G. Towerton
38	State of NSW	119	P.J. Kearns	202	H. & V. Butler
39	R. & D. Sprigg	120	P.S. & D.R. Ord	203	D. Miller
40	J. Devenish	121	E.J. Cullen	204	R. & J. Donnan
41a,c	Moolarben Coal Mine Owned/Controlled Land	122	W.F. Wirth	205	D. Sparrow
41b	P. Libertis	123	N.D. Sullivan	206	C. Marshall & R.Vella
42	C. & L. Schmidt	124	W.J. & H.E. Bailey	207	A. & D. Smith
43	Moolarben Coal Mine Owned/Controlled Land	125	D.B. McBride	208	S. & C. Hasaart
44	Moolarben Coal Mine Owned/Controlled Land	126	M.P. Julian	209	F. Mawson
45	NSW Elec. Trans. Auth	127	B.K.T. & S.A. Bracken	210	J. & A. Tebbutt
46a,c,d,f,g	Ulan Coal Mines Ltd.	128	A. Sims	211	S. McGregor & W. Gray
46b	North Eastern Wiradjuri Wilpinjong Community Fund Limited	129	M. Yelds	212	E. & M. Lepik
47	S.F. & M.R. Andrews	130	G. McEwen	213	D. & J.Parsonage
48	Moolarben Coal Mine Owned/Controlled Land	131	G.R. & R.A. King	214	R. & E. O'Neil
49	Moolarben Coal Mine Owned/Controlled Land	132	N. Atkins	215	S. & P. Green
50	Moolarben Coal Mine Owned/Controlled Land	133	J.M. & T.E. Tynan	216	G. Holland & F. Handicott
51	Moolarben Coal Mine Owned/Controlled Land	134	Moolarben Coal Mine Owned/Controlled Land	217	R.P. & J.L. Patterson
52	Moolarben Coal Mine Owned/Controlled Land	136	Cumbo Land Pty Ltd	218	G. & G. Soady
53	W.D. & M.S. Bryant	137	Cumbo Land Pty Ltd	219	T. & S. Riger
54	M. A. & C. Harris	138	Cumbo Land Pty Ltd	220	S. Rusten & N. Smith
55	M.J. Cundy	139	Ulan Coal Mines Ltd.	221	State of NSW
56	M.J.& V Cundy	140	Cumbo Land Pty Ltd	222	B. Purtell
57	M.J. Cundy	141	Wilpinjong Coal Pty. Limited141	223	E. Palmer & J. Stewart
58	Moolarben Coal Mine Owned/Controlled Land	142	Cumbo Land Pty Ltd	224	R. & P. Dupond
59	G. & G. M. Szymkarcuk	143	Cumbo Land Pty Ltd	225	G. & R.F. Doulates
60	C.L. Rayner & D.M. Mundey	144	J.T. & Y.R Jones	226	L. & F. Muscat
61	M.A. Miller	145	Cumbo Land Pty Ltd	227	W. & J. Hughes
62	R. C. Menchin	146	Cumbo Land Pty Ltd	228	P. Libertis
63	B. F. & B. Whiticker	147	Cumbo Land Pty Ltd	229	J. & B. Lowe
64	Moolarben Coal Mine Owned/Controlled Land	148	Moolarben Coal Mine Owned/Controlled Land	230	D. Rawlinson & D. Hoole
65	Cumbo Land Pty Ltd	149	Mid Western Regional Council	231	T. Morrison & S. Benny
66	Rostherne Pty Ltd	150	Ulan Coal Mines Ltd	232	L. & J. Haaring
68	Cumbo Land Pty Ltd	151	A.I. Cunningham (Land entrusted to Catholic Church)	233	K. & D. Boal
69	Moolarben Coal Mine Owned/Controlled Land	152	Moolarben Coal Mine Owned/Controlled Land	234	D. & L. Gaw
70	D.J. & A. Coventry	153	Moolarben Coal Mine Owned/Controlled Land	235	L. & R. Wilson
71	Council of the Shire of Mudgee	154	Moolarben Coal Mine Owned/Controlled Land	236	R. & C. Donovan

No.	NAME	No.	NAME	No.	NAME
72	Ulan Electricity	155	Moolarben Coal Mine Owned/Controlled Land	237	A. Puskaric
73	Moolarben Coal Mine Owned/Controlled Land	156	Moolarben Coal Mine Owned/Controlled Land	238	B. Powell
74	Moolarben Coal Mine Owned/Controlled Land	157	Moolarben Coal Mine Owned/Controlled Land	239	J. Delarue
75	P. Ban	158	Moolarben Coal Mine Owned/Controlled Land	240	G.J. & D.M. Hartley
76	S.R & P.C Carbone	159	Moolarben Coal Mine Owned/Controlled Land	241	Moolarben Coal Mine Owned/Controlled Land
77	Moolarben Coal Mine Owned/Controlled Land	160	Minister for Education & Training	242	Mid Western Regional Council
78	Moolarben Coal Mine Owned/Controlled Land	160b	Moolarben Coal Mine Owned/Controlled Land	243	R.J. Hopper & T.H. Thompson
79	P. T.J. & S.E. Nagle	161	Moolarben Coal Mine Owned/Controlled Land	244	Y.R. Jones
80	W. & D.I. Sebelic	162	D.M. Harrison	245	M.P. & K.L.E. Cresham
81	Moolarben Coal Mine Owned/Controlled Land	163	Moolarben Coal Mine Owned/Controlled Land	246	A.W. & L.M. Murray
247	J. & H. & K. Batshon	258	P.M. & C.D. Elias	308	N.A. Dower
248	G. Boustani	259	State Rail Authority of NSW	309	G.S. Maher
249	C.J. & J.I. Eldridge	299	Country Energy	310	K.I. Death
250	G.C. Eldridge	300	C.M. Collins & C.Y. Marshall	311	B.J. & L.C. Williamson
251	N.F. Potter & C.E. Selley	301	Moolarben Coal Mine Owned/Controlled Land	312	M.S. & J.J. Ioannou
252	G.A. & R.M. Johnston	302	Moolarben Coal Mine Owned/Controlled Land	313	N.J. & B.D.E. Pracy
253	Ulan Coal Mines Ltd	303	H.J. Ungaro	314	S.L. Ford
254	Ulan Coal Mines Ltd	304	G. Balajan	315	W.J. Richards & B.J. Uzelac
255	H.J. & H. Schmitz	305	L. Barisic & M. Aul	316	C.R. Vassel & C.M. Williams
256	R.C. Campbell	306	E. Armstrong	317	R.J. Hore & V. Bingham
257	Ulan Coal Mines Ltd	307	M. Chant & N.K. Young	320	Moolarben Coal Mine Owned/Controlled Land

# APPENDIX 6: NOISE COMPLIANCE ASSESSMENT

## **Applicable Meteorological Conditions**

- 1. The noise criteria in Table 2 of the conditions are to apply under all meteorological conditions except the following:
  - (a) wind speeds greater than 3 m/s at 10 metres above ground level; or
  - (b) stability category F temperature inversion conditions and wind speeds greater than 2 m/s at 10 m above ground level; or
  - (c) stability category G temperature inversion conditions.

#### **Determination of Meteorological Conditions**

1. Except for wind speed at microphone height, the data to be used for determining meteorological conditions shall be that recorded by the meteorological station located on the site.

#### **Compliance Monitoring**

- 2. Attended monitoring is to be used to evaluate compliance with the relevant conditions of this approval.
- 3. This monitoring must be carried out at least 12 times a year, unless the Secretary directs otherwise.
- 4. Unless the Secretary agrees otherwise, this monitoring is to be carried out in accordance with the relevant requirements for reviewing performance set out in the NSW Industrial Noise Policy (as amended from time to time), in particular the requirements relating to:
  - (a) monitoring locations for the collection of representative noise data;
  - (b) meteorological conditions during which collection of noise data is not appropriate;
  - (c) equipment used to collect noise data, and conformity with Australian Standards relevant to such equipment; and
  - (d) modifications to noise data collected, including for the exclusion of extraneous noise and/or penalties for modifying factors apart from adjustments for duration.

# APPENDIX 7: UNDERGROUND MINE LAYOUT AND LOCATION OF SENSITIVE FEATURES

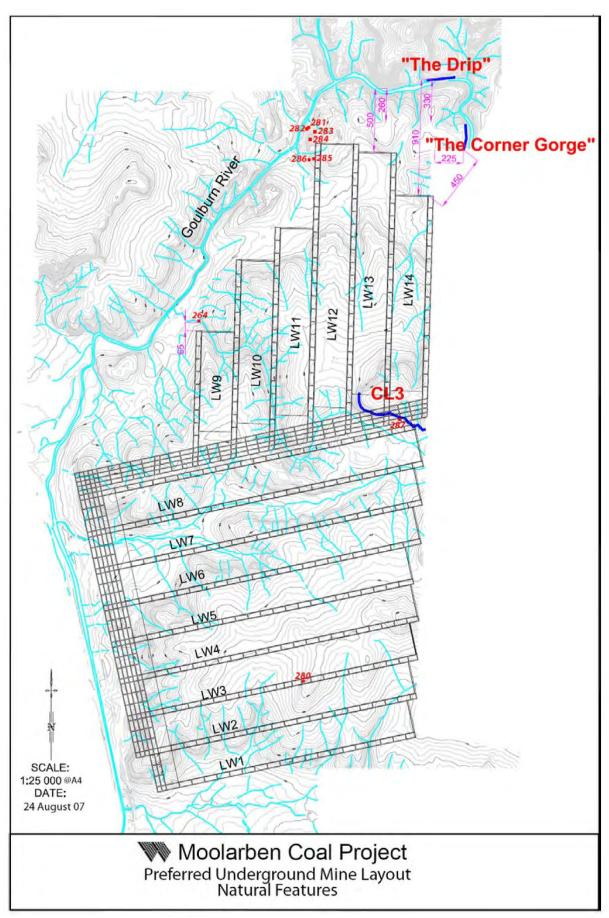


Figure 7.1 Sensitive Natural Features

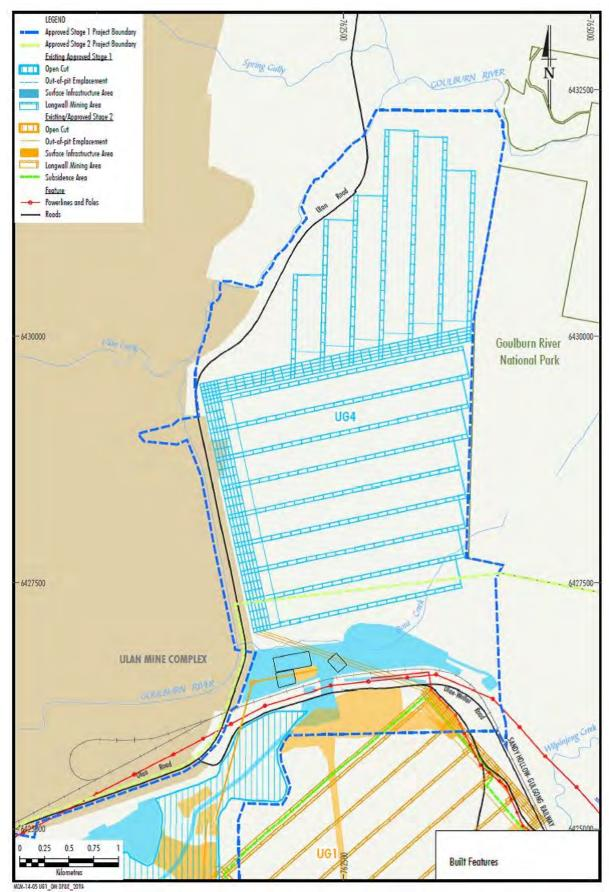
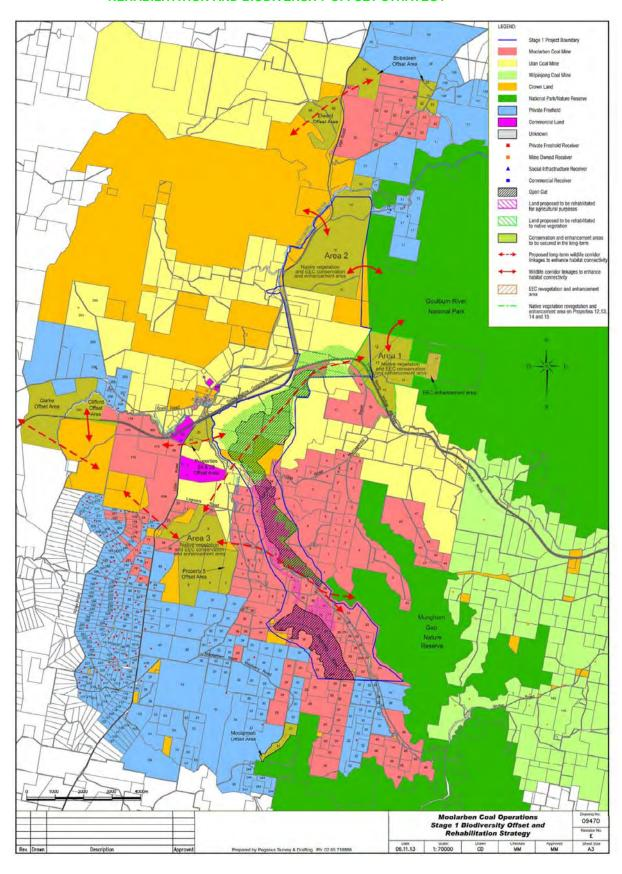
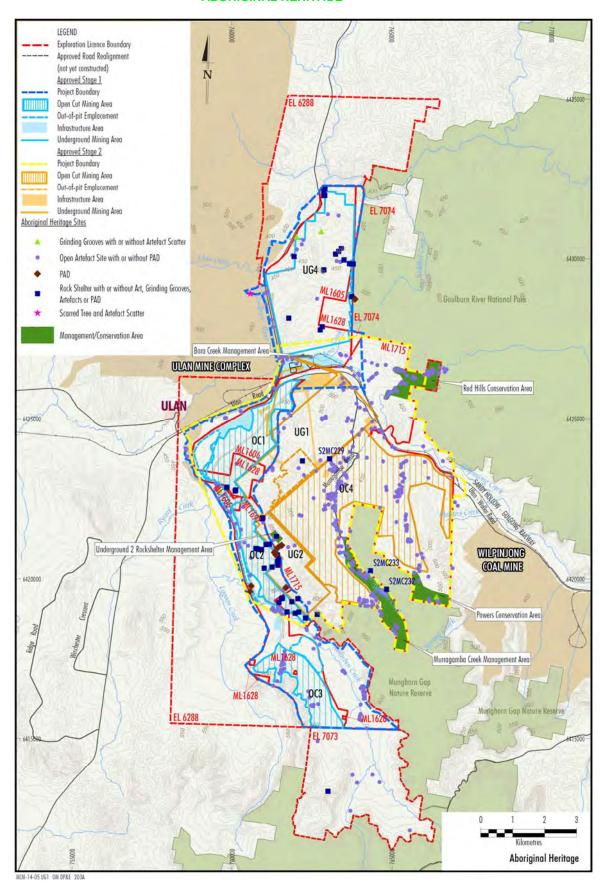


Figure 7.2 Sensitive Built Features

# APPENDIX 8: REHABILITATION AND BIODIVERSITY OFFSET STRATEGY



# APPENDIX 9: ABORIGINAL HERITAGE



Site Name	Site Type	X Centre	Y Centre	Artefact Density	Management Recommendation
S1MC1	Scarred Tree	760670	6424444	1	Intensive scientific recording prior to disturbance.
S1MC2	Artefact Scatter	760840	6424339	14	Surface Collection
S1MC3	Isolated Find	760846	6424309	1	Surface Collection
S1MC4	Isolated Find	760866	6424307	1	Surface Collection
S1MC5	Artefact Scatter	760867	6424306	3	Surface Collection
S1MC6	Isolated Find	760890	6424301	1	Surface Collection
S1MC7	Isolated Find	760867	6424294	1	Surface Collection
S1MC8	Isolated Find	760548	6424002	1	Surface Collection
S1MC9	Isolated Find	760508	6424018	1	Surface Collection
S1MC10	Isolated Find	760645	6424004	1	Surface Collection
S1MC11	Artefact Scatter	760924	6423968	3	Surface Collection
S1MC12	Isolated Find	760933	6423948	1	Surface Collection
S1MC13	Isolated Find	761054	6423910	1	Surface Collection
S1MC14	Isolated Find	761050	6423907	1	Surface Collection
S1MC15	Isolated Find	761252	6425269	1	Surface Collection
S1MC16	Isolated Find	761168	6425107	1	Surface Collection
S1MC17	Isolated Find	760997	6425271	1	Surface Collection
S1MC18	Isolated Find	759777	6425026	1	Conservation
S1MC19	Isolated Find	759786	6425012	1	Conservation
S1MC20	Isolated Find	759816	6425028	1	Conservation
S1MC21	Isolated Find	760296	6425214	1	Conservation
S1MC 22	Isolated Find	760297	6425216	1	Conservation
S1MC 23	Isolated Find	760269	6425239	1	Conservation
S1MC24	Isolated Find	760514	6425250	1	Surface Collection
S1MC25	Isolated Find	761802	6425783	1	Surface Collection
S1MC26	Isolated Find	761766	6425183	1	Conservation
S1MC27	Isolated Find	761828	6425100	1	Conservation
S1MC28	Isolated Find	761627	6425002	1	Conservation
S1MC29	Isolated Find	761619	6424707	1	Conservation
S1MC30	Isolated Find	761135	6424559	1	Surface Collection
S1MC31	Isolated Find	761132	6424567	1	Surface Collection
S1MC32	Isolated Find	761124	6424585	1	Surface Collection
S1MC33	Isolated Find	761125	6424584	1	Surface Collection
S1MC34	Isolated Find	761128	6424583	1	Surface Collection
S1MC35	Isolated Find	761125	6424584	1	Surface Collection
S1MC36	Isolated Find	761255	6424616	1	Surface Collection
S1MC37	Isolated Find	761255	6424616	1	Surface Collection
S1MC38	Isolated Find	761279	6424617	1	Surface Collection
S1MC39	Isolated Find	761279	6424617	1	Surface Collection
PAD 1	Pad 1	761452	6424581	N/A	Conservation
PAD 2	Pad 2	761265	6423464	N/A	Conservation
PAD 3	Pad 3	761265	6423392	N/A	Conservation
S1MC40	Artefact Scatter	760441	6421958	12	Test Excavations and Salvage
S1MC41	Isolated Find	760384	6421732	1	Test Excavations and Salvage
S1MC42	Isolated Find	760408	6421838	1	Test Excavations and Salvage
S1MC43	Artefact Scatter	760558	6421874	9	Test Excavations and Salvage
S1MC44	Isolated Find	760550	6421657	1	Test Excavations and Salvage
S1MC45	Isolated Find	760582	6421721	1	Test Excavations and Salvage
S1MC46	Isolated Find	760547	6421941	1	Test Excavations and Salvage
S1MC47	Isolated Find	760637	6422033	1	Test Excavations and Salvage

Site Name	Site Type	X Centre	Y Centre	Artefact Density	Management Recommendation
S1MC48	Isolated Find	760569	6421916	1	Test Excavations and Salvage
S1MC49	Isolated Find	760543	6422069	1	Test Excavations and Salvage
S1MC50	Isolated Find	760340	6422126	1	Test Excavations and Salvage
S1MC51	Isolated Find	760434	6422195	1	Test Excavations and Salvage
S1MC52	Isolated Find	760422	6422175	1	Test Excavations and Salvage
S1MC53	Artefact Scatter	759942	6422062	39	Test Excavations and Salvage
S1MC54	Artefact Scatter	760966	6421764	3	Conservation
S1MC55	Rockshelter & Artefacts	760964	6421902	8	Conservation
S1MC56	Rockshelter & Artefacts	760936	6421882	1	Conservation
S1MC57	Artefact Scatter	760906	6421882	16	Conservation
S1MC58	Artefact Scatter	761241	6419040	10	Conservation
S1MC59	Artefact Scatter	761274	6419089	8	Conservation
S1MC60	Artefact Scatter	761555	6418906	12	Conservation
S1MC61	Isolated Find	761650	6418891	1	Conservation
S1MC62	Isolated Find	761503	6418958	1	Conservation
S1MC63	Isolated Find	761502	6418979	1	Conservation
S1MC64	Isolated Find	761502	6418979	1	Conservation
S1MC65	Isolated Find	761382	6418984	1	Conservation
S1MC66	Artefact Scatter	761345	6418974	24	Conservation
S1MC67	Artefact Scatter	761298	6418996	52	Conservation
S1MC68	Isolated Find	761300	6419026	1	Conservation
S1MC69	Isolated Find	761300	6419031	1	Conservation
S1MC70	Isolated Find	761427	6419023	1	Conservation
S1MC71	Isolated Find	761427	6419023	1	Conservation
S1MC72	Isolated Find	761421	6419023	1	Conservation
S1MC73	Isolated Find	761429	6419089	1	Conservation
S1MC74	Isolated Find	761687	6419730	1	Conservation
S1MC75	Isolated Find	761683	6419722	1	Conservation
S1MC76	Isolated Find	761683	6419722	1	Conservation
S1MC77	Isolated Find	761597	6419653	1	Unmitigated impact
PAD 4	Pad 4	761685	6419735	N/A	Conservation
PAD 5	Pad 5	761685	6419735	N/A	Conservation
PAD 6	Pad 6	761341	6420748	N/A	Conservation
36-3-0222	Artefact Scatter	760420	6420820	6	Intensive Recording and Salvage
36-3-0223	Isolated Find	760420	6420880	1	Intensive Recording and Salvage
S1MC78	Artefact Scatter	761628	6417183	12	Test Excavations and Salvage
S1MC79	Isolated Find	761592	6417154	1	Test Excavations and Salvage
S1MC80	Isolated Find	761535	6417281	1	Surface Collection
S1MC81	Isolated Find	761547	6417308	1	Surface Collection
S1MC82	Isolated Find	761563	6417309	1	Surface Collection
S1MC83	Isolated Find	761557	6417330	1	Surface Collection
S1MC84	Artefact Scatter	761580	6417360	6	Surface Collection
S1MC85	Isolated Find	761613	6417323	1	Surface Collection
S1MC86	Isolated Find	761612	6417508	1	Surface Collection
S1MC87	Isolated Find	761615	6417500	1	Surface Collection
S1MC88	Isolated Find	761608	6417465	1	Surface Collection
S1MC89	Isolated Find	761591	6417421	1	Surface Collection
S1MC90	Isolated Find	761579	6417403	1	Surface Collection

Site Name	Site Type	X Centre	Y Centre	Artefact Density	Management Recommendation
S1MC91	Isolated Find	761631	6417624	1	Surface Collection
S1MC92	Isolated Find	761659	6417596	1	Surface Collection
S1MC93	Isolated Find	761659	6417588	1	Surface Collection
S1MC94	Artefact Scatter	761638	6417728	3	Surface Collection
S1MC95	Isolated Find	762537	6415994	1	Surface Collection
S1MC96	Isolated Find	762530	6416009	1	Surface Collection
S1MC97	Isolated Find	762523	6416029	1	Surface Collection
S1MC98	Isolated Find	762475	6416038	1	Surface Collection
S1MC99	Isolated Find	762553	6416059	1	Surface Collection
S1MC100	Isolated Find	762414	6416282	1	Surface Collection
S1MC101	Isolated Find	762415	6416282	1	Surface Collection
S1MC102	Artefact Scatter	762379	6416477	3	Surface Collection
S1MC103a	Artefact Scatter	762693	6416081	2	Surface Collection
S1MC103	Artefact Scatter	763978	6415601	184	Conservation
S1MC104	Artefact Scatter	764042	6415564	4	Conservation
S1MC105	Isolated Find	763996	6415683	1	Conservation
S1MC106	Isolated Find	764013	6415735	1	Conservation
S1MC107	Isolated Find	766017	6415739	1	Conservation
S1MC108	Isolated Find	764026	6415756	1	Conservation
S1MC109	Isolated Find	764023	6416068	1	Conservation
S1MC110	Isolated Find	764118	6416246	1	Conservation
S1MC111	Isolated Find	764135	6416310	1	Conservation
S1MC112	Isolated Find	764136	6416312	1	Conservation
S1MC113	Isolated Find	764140	6416326	1	Conservation
S1MC114	Isolated Find	764148	6416337	1	Conservation
S1MC115	Isolated Find	764124	6416425	1	Conservation
S1MC116	Isolated Find	764114	6416357	1	Conservation
S1MC117	Isolated Find	764095	6416462	1	Conservation
S1MC118	Isolated Find	764026	6416575	1	Conservation
S1MC119	Isolated Find	764027	6416566	1	Conservation
S1MC120	Isolated Find	764095	6416601	1	Conservation
S1MC121	Isolated Find	764111	6416632	1	Conservation
S1MC122	Isolated Find	764066	6416619	1	Conservation
S1MC123	Isolated Find	764064	6416622	1	Conservation
S1MC124	Isolated Find	764070	6416630	1	Conservation
S1MC125	Isolated Find	764058	6416612	1	Conservation
S1MC126	Isolated Find	764056	6416612	1	Conservation
S1MC127	Isolated Find	764121	6416573	1	Conservation
S1MC128	Isolated Find	764161	6416333	1	Conservation
S1MC129	Isolated Find	764118	6416557	1	Conservation
S1MC130	Artefact Scatter	762600	6418163	23	Conservation
S1MC131	Isolated Find	762763	6418104	1	Conservation
S1MC132	Artefact Scatter	763451	6417107	33	Conservation
S1MC133	Artefact Scatter	763477	6417119	7	Conservation
S1MC134	Isolated Find	763507	6417086	1	Conservation
S1MC135	Artefact Scatter	763535	6417042	32	Conservation
S1MC136	Artefact Scatter	762737	6417948	5	Conservation
S1MC137	Isolated Find	762338	6418398	1	Conservation
S1MC138	Isolated Find	762315	6418451	1	Conservation
S1MC139	Artefact Scatter	762549	6417807	23	Test Excavations and Salvage
S1MC140	Artefact Scatter	761278	6416654	4	Conservation

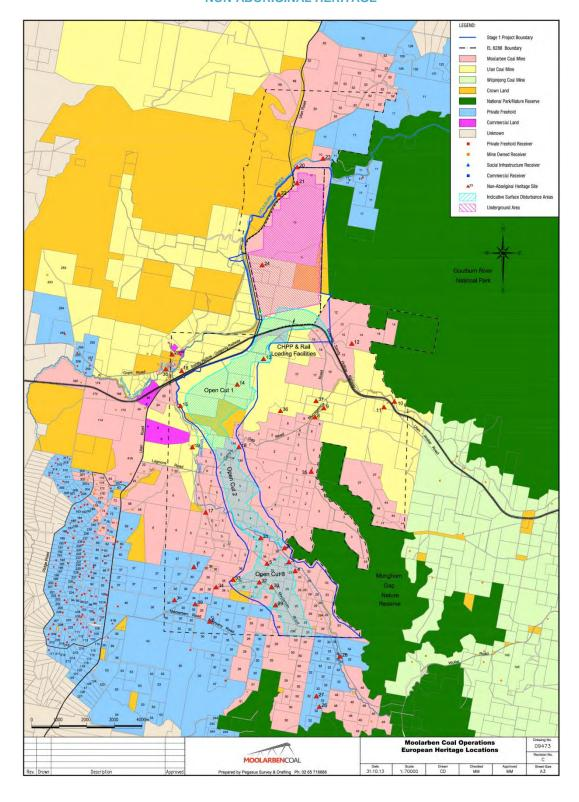
Site Name	Site Type	X Centre	Y Centre	Artefact Density	Management Recommendation
S1MC141	Isolated Find	761409	6416796	1	Test Excavations and Salvage
S1MC142	Isolated Find	761479	6417036	2	Test Excavations and Salvage
S1MC143	Artefact Scatter	761535	6417066	3	Test Excavations and Salvage
S1MC144	Isolated Find	761519	6417142	1	Test Excavations and Salvage
PAD 8	Pad 8	761478	6421053	0	Conservation
PAD 9	Pad 9	761552	6421040	0	Conservation
PAD 10	Pad 10	761551	6421051	0	Conservation
PAD 11	Pad 11	761426	6420964	0	Conservation
PAD 12	Pad 12	761318	6420832	0	Unmitigated impact
S1MC213	Isolated Find	764196	6415322	1	Conservation
S1MC225	Isolated Find	761752	6425887	1	Test Excavations and Salvage
S1MC226	Isolated Find	761726	6426232	1	Test Excavations and Salvage
S1MC227	Isolated Find	761825	6426206	1	Test Excavations and Salvage
S1MC228	Artefact Scatter	762428	6426370	13	Test Excavations and Salvage
S1MC229	Isolated Find	762430	6426375	1	Test Excavations and Salvage
S1MC230	Artefact Scatter	761640	6426786	69	Test Excavations and Salvage
S1MC231	Isolated Find	761907	6426804	1	Test Excavations and Salvage
S1MC232	Isolated Find	761926	6426825	1	Test Excavations and Salvage
S1MC233	Artefact Scatter	761954	6426840	2	Test Excavations and Salvage
S1MC234	Isolated Find	761990	6426858	1	Test Excavations and Salvage
S1MC235	Isolated Find	762126	6426823	1	Test Excavations and Salvage
S1MC236	Artefact Scatter	762199	6426811	14	Test Excavations and Salvage
S1MC237	Isolated Find	762202	6426805	1	Test Excavations and Salvage
S1MC238	Isolated Find	762211	6426803	1	Test Excavations and Salvage
S1MC239	Isolated Find	762220	6426805	1	Test Excavations and Salvage
S1MC240	Artefact Scatter	762231	6426802	7	Test Excavations and Salvage
S1MC241	Artefact Scatter	762272	6426800	10	Test Excavations and Salvage
S1MC242	Isolated Find	762291	6426800	1	Test Excavations and Salvage
S1MC243	Isolated Find	762310	6426800	1	Test Excavations and Salvage
S1MC244	Artefact Scatter	762395	6426732	1	Test Excavations and Salvage
S1MC244a	Artefact Scatter	761552	6426828	30	Test Excavations and Salvage
S1MC245	Isolated Find	761747	6426767	1	Test Excavations and Salvage
S1MC246	Isolated Find	761820	6426775	1	Test Excavations and Salvage
S1MC247	Isolated Find	761831	6426745	1	Test Excavations and Salvage
S1MC248	Isolated Find	761863	6426758	1	Test Excavations and Salvage
S1MC249	Isolated Find	761863	6426771	1	Test Excavations and Salvage
S1MC250	Isolated Find	761860	6426773	1	Test Excavations and Salvage
S1MC252	Isolated Find	761867	6426779	1	Test Excavations and Salvage
S1MC253	Isolated Find	761870	6426772	1	Test Excavations and Salvage
S1MC253	Artefact Scatter	763332	6431357	2	Conservation
S1MC254 S1MC255	Isolated Find	763332	6431357	1	Test Excavations and Salvage
S1MC256	Artefact Scatter	762878	6429620	23	Monitor subsidence
S1MC256 S1MC257	Artefact Scatter	762850	6429620	4	Conservation
S1MC257 S1MC258	Artefact Scatter  Artefact Scatter	762850	6429600	2	Conservation
S1MC258 S1MC259	Isolated Find	762889		1	
	Isolated Find		6429671	1	Conservation
S1MC260 S1MC261	Rockshelter & Artefact	762849 762876	6429605 6429660	2	Conservation Conservation
S1MC262	Isolated Find	762876	6429676	1	Conservation
S1MC263	Isolated Find	762177	6430458	1	Conservation
S1MC264	Grinding Grooves	762010	6430705	78	Monitor subsidence: Intensive
3.M0204	& Artefacts	. 52010	0.00700	. 0	recording.

Site Name	Site Type	X Centre	Y Centre	Artefact Density	Management Recommendation
S1MC265	Artefact Scatter	762224	6430592	3	Conservation
S1MC266	Isolated Find	763000	6431393	1	Conservation
S1MC267	Rockshelter & Artefact	761945	6430063	10	Monitor subsidence
S1MC268	Isolated Find	761875	6430102	1	Conservation
S1MC269	Isolated Find	761882	6430110	1	Conservation
S1MC270	Isolated Find	762024	6430287	1	Monitor subsidence
S1MC271	Rockshelter & Artefacts	763749	6428829	8	Monitor subsidence
S1MC272	Artefact Scatter	763827	6428747	2	Conservation
S1MC273	Isolated Find	762660	642864	1	Conservation
S1MC274	Isolated Find	761580	6426932	1	Conservation
S1MC275	Isolated Find	761878	6426869	1	Conservation
S1MC276	Isolated Find	761877	6426917	1	Conservation
S1MC277	Isolated Find	761862	6426931	1	Conservation
S1MC278	Isolated Find	761688	6426940	1	Conservation
S1MC279	Isolated Find	761551	6426963	1	Conservation
S1MC280	Rockshelter & Artefacts	762822	6427883	45	Monitor subsidence: Intensive recording.
S1MC281	Artefact Scatter	762865	6432219	11	Monitor subsidence
S1MC282	Artefact Scatter	762851	6432207	65	Monitor subsidence
S1MC283	Rockshelter & Artefacts	762912	6432185	6	Monitor subsidence
S1MC284	Rockshelter & Artefacts	762877	6432127	8	Monitor subsidence
S1MC285	Rockshelter & Artefacts	762905	6431976	2	Monitor subsidence
S1MC286	Rockshelter & Artefacts	762868	6431969	28	Monitor subsidence
S1MC287	Rockshelter & Artefacts	763240	6430143	28	Monitor subsidence: Intensive recording.
S1MC288	Rockshelter & Artefacts	763336	6430223	1	Monitor subsidence: Intensive recording.
S1MC289	Rockshelter & Artefacts	763795	6429838	9	Monitor subsidence: Intensive recording.
S1MC290	Rockshelter & Artefacts	763739	6429835	5	Monitor subsidence: Intensive recording.
S1MC291	Isolated Find	763726	6429853	1	Monitor subsidence: Intensive recording.
S1MC292	Isolated Find	763406	6429904	1	Monitor subsidence: Intensive recording.
S1MC293	Isolated Find	763385	6429901	1	Monitor subsidence: Intensive recording.
S1MC294	Rockshelter & Artefacts	763673	6429849	2	Monitor subsidence: Intensive recording.
S1MC295	Isolated Find	763273	6429928	1	Monitor subsidence: Intensive recording.
S1MC296	Rockshelter & Artefacts	763503	6429961	12	Monitor subsidence: Intensive recording.
S1MC297	Rockshelter & Artefacts	763420	6430329	5	Monitor subsidence: Intensive recording.
PAD 7	Pad 7	763846	6428750	0	Conservation
S1MC298	Artefact Scatter	759258	6423654	75	Test Excavation & Salvage
S1MC299	Isolated Find	759331	6423850	1	Surface Collection
S1MC300	Artefact Scatter	759071	6423798	41	Intensive Recording & Surface Collection
S1MC301	Artefact Scatter	758997	6424100	10	Surface Collection

Site Name	Site Type	X Centre	Y Centre	Artefact Density	Management Recommendation
S1MC302	Artefact Scatter	758881	6423779	20	Surface Collection
S1MC303	Artefact Scatter and PAD	762029	6426950	249	Conservation
S1MC304	Artefact Scatter and PAD	762216	6426991	63	Conservation
S1MC305	Artefact Scatter and PAD	762474	6426945	143	Conservation
S1MC306	Isolated Find	763630	6426632	1	Surface Collection
S1MC307	Isolated Find	763714	6426587	1	Surface Collection
S1MC308	Artefact Scatter	763945	6426408	2 + PAD	Test Excavation & Salvage
S1MC309	Isolated Find	763991	6426357	1	Surface Collection
S1MC310	Isolated Find	761014	6428930	1	Surface Collection
S1MC311	Isolated Find	761232	6428099	1	Surface Collection
S1MC312	Isolated Find	761279	6427873	1	Surface Collection
S1MC313	Artefact Scatter	762188	6429182	2	Surface Collection
S1MC314	Artefact Scatter and PAD	761819	6429071	2	Test Excavation & Salvage
S1MC315	Isolated Find	761959	6429047	1	Surface Collection
S1MC316	Artefact Scatter	762039	6429072	2	Surface Collection
S1MC317	Isolated Find	762078	6429120	1	Surface Collection
S1MC318	Isolated Find	762107	6429141	1	Surface Collection
S1MC319	Isolated Find	761634	6429082	1	Surface Collection
S1MC320	Isolated Find	761047	6429251	1	Surface Collection
S1MC321	Isolated Find	763728	6427662	1	Surface Collection
S1MC322	Artefact Scatter and PAD	763693	6428813	3	Conservation
S1MC323	Isolated Find	763211	6432118	1	Surface Collection
S1MC324	Isolated Find	763245	6432104	1	Surface Collection
S1MC325	Isolated Find	760137	6423587	1	Unmitigated impact
S1MC326	Rock Shelter & PAD	759832	6422848	N/A	Unmitigated impact
S1MC327	Rock Shelter & PAD	759841	6422853	N/A	Unmitigated impact
S1MC328	Isolated Find	759847	6422847	1	Unmitigated impact
S1MC329	Rock Shelter & PAD	760119	6422761	N/A	Unmitigated impact
S1MC330	Rock Shelter & PAD	760097	6422739	N/A	Unmitigated impact
S1MC331	Rock Shelter & Artefacts	760843	6421283	10	Test excavation & salvage
S1MC332	Rock Shelter & PAD	762299	6418767	N/A	Unmitigated impact
S1MC333	Rock Shelter & PAD	762086	6418954	N/A	Unmitigated impact
S1MC334	Rock Shelter & PAD	761975	6418915	N/A	Unmitigated impact
S1MC335	Rock Shelter & PAD	761874	6419277	N/A	Unmitigated impact
S1MC336	Rock Shelter & PAD	761725	6418961	N/A	Unmitigated impact
S1MC337	Rock Shelter & PAD	761575	6419390	N/A	Unmitigated impact
S1MC338	Rock Shelter & PAD	761564	6419379	N/A	Unmitigated impact
S1MC339	Rock Shelter & PAD	761544	6419370	N/A	Unmitigated impact

Site Name	Site Type	X Centre	Y Centre	Artefact Density	Management Recommendation
S1MC340	Rock Shelter & PAD	761472	6419251	N/A	Unmitigated impact
S1MC341	Rock Shelter & PAD	761009	6420337	N/A	Unmitigated impact
S1MC342	Rock Shelter & PAD	761252	6420370	N/A	Unmitigated impact
S1MC343	Rock Shelter & PAD	761430	6420424	N/A	Monitor blasting: test excavation & salvage
S1MC344	Rock Shelter & Artefacts	761434	6420500	6	Monitor blasting: test excavation & salvage
S1MC345	Rock Shelter & PAD	761438	6420476	N/A	Unmitigated impact
S1MC346	Rock Shelter & PAD	761423	6420537	N/A	Unmitigated impact
S1MC347	Rock Shelter & PAD	760928	6420913	N/A	Unmitigated impact
S1MC348	Rock Shelter & PAD	760901	6420914	N/A	Unmitigated impact
S1MC349	Rock Shelter & PAD	760793	6420933	N/A	Unmitigated impact
S1MC350	Rock Shelter & PAD	760746	6420946	N/A	Unmitigated impact
S1MC351	Rock Shelter & PAD	761070	6421070	N/A	Unmitigated impact
S1MC352	Rock Shelter & PAD	761168	6421080	N/A	Unmitigated impact
S1MC353	Rock Shelter & PAD	761421	6420743	N/A	Unmitigated impact
S1MC354	Rock Shelter & PAD	761448	6420591	N/A	Unmitigated impact
S1MC355	Artefact Scatter	760344	6422239	2	Unmitigated impact
S1MC356	Artefact Scatter	763124	6426882	1	Salvage
S1MC357	Artefact Scatter	762882	6426983	1	Salvage
S2MC1	Isolated Find	763454	6426266	1	Surface collection
S2MC256	Artefact Scatter	763698	6426910	2	Conservation
S2MC257	Isolated Find	763567	6426991	1	Conservation
S2MC258	Artefact Scatter & PAD	763414	6427000	9	Conservation
S2MC259	Isolated Find	763374	6427039	1	Conservation
S2MC260	Isolated Find	765318	6426505	1	Surface collection
CE-15-IF	Isolated Find	761205	6425777	1	Surface collection

# APPENDIX 10: NON-ABORIGINAL HERITAGE



No	Place Name	Impact Status	Significance	Summary Recommendation
2	Farm site. Portion 218. Ph Moolarben	No impact	Local – moderate	No further action required In situ conservation.
3	Burial site, Roberts family. Portion 146, Ph Moolarben	Impact by Open Cut 3 development	Local – high	Exhumation.  Discussion to be held with related families.
4	House & burial site. Portion 63, Ph Moolarben	Impact by Open Cut 3 development	Local – moderate	Exhumation.  Discussion to be held with related families.
14	House site. Portion 178 Ph Moolarben	Impact by Open Cut 1 development	Local – moderate	Archival recording
15	Moolarben Dam	No impact	Local – moderate	In situ conservation
18	Carr's Gap Road. Portion 30. Ph Moolarben	Impact by Open Cut 2 development likely	Local – moderate	Archival recording In situ conservation. If impacted recovery works to be recommended
19	Farm site. 'Glen Moor', Portion 203 Ph Moolarben	No impact	Local – exceptional	Archival recording. In situ conservation.
20	Grave & memorial garden. Portion 30 Ph Lennox	No impact	Local - high	Area to be maintained.
22	Stock yards. Portion 34 Ph Lennox	No impact	Local – moderate	Archival recording. In situ conservation.
23	Natural environment. 'The Drip'	No impact	Local – high	Ensure public access is maintained
29	House site. Portion 45 Ph Moolarben	Impact by Open Cut 3 development	Local – moderate	Archival recording.
30	School site. Portion 176 Ph Moolarben	Impact by Open Cut 3 development	Local – moderate	Archival recording.
31	House site, Portion 228, Ph Moolarben	No impact	Local – moderate	Archival recording. In situ conservation.
32	House site. Portion 89 Ph Moolarben	Impact by Open Cut 3 development	Local – moderate	Archival recording.
33	Recreation Ground. Portion 204. Ph Moolarben	No impact	Local – moderate	Archival recording. In situ conservation.

# APPENDIX 11: INDEPENDENT DISPUTE RESOLUTION PROCESS

# Independent Dispute Resolution Process (Indicative only)

